Application form

NON-MOTORIZED TRAILS GRANT APPLICATION - CONSTRUCTION



PROJECT BASICS						
Title						
Туре	Const	ruction	🗆 Pla	nning		
	□ Mainte	enance	🗆 Sup	port		
Phased project	□ Yes	□ No	lf yes, F	Phase #	of	
Brief summary						
Grant request	\$		Grant ra	atio ¹		%
Match	\$		Match r			%
				atio		
Total	\$		Total		100	%
APPLICANT						
Туре	🗆 Local		County		Federal	🗆 Tribal
	□ Recreat	ion and Metro D	istricts		Non-Profit	
Organization						
Postal address						
City			State	CO	ZIP Code	
General email					UEI #	
Lead contact			Title			
Telephone			Email			

PARTNER OR CO-SPONSOR				
Organization				□ N/A
Postal address				
City	State	CO	ZIP Code	
Contact name	Title			
Telephone	Email			

Title

Email

Project manager

Telephone

¹ Grant ratio = grant request / total. Match ratio = match / total.

PROPERTY			
Nearest town or city		County	
Latitude/Longitude		Congressiona	l district
Name of property owner			
Trail Corridor controlled by	□ Fee simple	□ Lease	Easement
	□ License	□ ROW	□ Other:

TRAIL											
Uses	□ Hiking, walking,	, running	3	🗆 Bik	king	Equestrian					
	E-bikes allowed?	□ Yes	□ No	□ Sno	ow sports (non-motorized)	□ ADA Accessible					
	□ Other:										
Estimate	e percentage by type	e (e.g.,)	50% hik	ting, et							
Surface	🗆 Natural		Crusher	fines	□ Asphalt	Concrete					
	□ Other:										
Size of r	new trailhead (sq. ft	.)			Length of trail being plan	ned					
Length c	of new trail construc	tion ²			Length of trail maintenan	се					
Length c	of inter-connecting t	trail			Length of trail reroute						
Length c	of decommissioned t	rail			Length of restored trail						
Length c	of trail to be signed				Length of trail grooming						
Other:											
Estimate	ed amount of paid ci	rew hou	rs: C	Grant	Match:						

ACKNOWLEDGEMENT

On behalf of the applicant entity, I certify to the best of my knowledge that the information in this application is true and correct.

Signature Thursday Date	Authorized Representative										
	<u> </u>	<u> </u>	Date								

Name

Title

² Length of trail – use miles, square feet, linear feet

CPW Grant Application

Trailheads on the Great Western Trail

Resolution

WHEREAS, the Colorado Parks and Wildlife Non-Motorized Trails Program ("CPW Non- motorized Trails") is soliciting grant applications for non-motorized trail projects;

WHEREAS, the Great Western Trail Authority (GWTA) is requesting funding from CPW to construct three (3) new trailheads, along the existing Great Western Trail between Severance and Eaton, CO;

WHEREAS, the GWTA acknowledges that the grant application includes matching funds which the GWTA shall be responsible to provide if a grant is awarded;

WHEREAS, the GWTA acknowledges that the grant application requires that the property will be under the control of the GWTA and the Town of Eaton for a minimum of 25 years, as provided by the terms of the grant award; and

WHEREAS, the GWTA acknowledges that the terms of the grant award and legal obligations will be further outlined in a grant agreement that will be executed by the Chairman of the GWTA;

NOW THEREFORE, I, THOMAS JONES, Chairman of the GWTA, by virtue of the authority vested in me, do hereby proclaim support for the GWTA application to the Colorado Parks and Wildlife Non-motorized Trails Program for the construction of three trailheads.

IN WITNESS WHEREOF, I have hereunto set my hand to be affixed this 5th day of October 2023.

Thomas Jones, Chairman

Great Western Trail Authority



Timeline

NON-MOTORIZED TRAILS GRANT APPLICATION



PROJECT DETAILS

Organization

Project title

TASK Mobilization, staffing, construction or maintenance elements, planning phases, etc.	Dates*	Dates	Dates	Dates	Dates	Dates	Dates
Administrative Close-out							

*The timeline is an estimate of your project completion. Remember the project must be completed within 2.5 years of the award date. <u>Suggestion - use quarterly or multiple month time frames [Q2/XX; Jun-Sept XX]</u>. Initial grant expiration date will be June 30th or December 31st, dependent upon assigned funding source.

Criteria Questions

NON-MOTORIZED TRAILS GRANT APPLICATION - CONSTRUCTION

Organization

Project title

1. PROJECT NEED

A. Give a detailed description of the project, including information such as miles of new or resurfaced trails, any other trail components/structures, and the restoration/decommission of old reroutes.

B. Describe the project's urgency and why it is being pursued at this time.

C. Describe all existing trails/trail systems in the area and the need for additional trail reroutes to be constructed.



15 points

2. COMMUNITY BENEFIT

A. Describe the community that will benefit from this project. Include relevant demographic and economic data.

B. Outline any deficiencies or barriers to access that this project would address or improve for the abovementioned community.

C. Estimate the number of people and/or types of user groups that will have access to recreational opportunities as a result of this project. Include methods for determining this estimate.

15 points

3. PROJECT MANAGEMENT

A. Give a detailed description of who will oversee the design process and trail construction. Include who will build the trail (staff, volunteers, conservation corps, contractors, etc.)

10 points

B. Outline any CPW State Trails funding received in the last five years and if the project(s) were completed on time, on budget and within scope. For applicants without prior State Trails funding, provide examples of similar grant funded projects. Include project title, year of award, grant amount, and grantor for each.

4. PLANNING

A. Discuss the process that identified this construction project as a priority.

- List all approved internal master or outdoor recreation plans and/or any
- B. List all approved internal master or outdoor recreation plans and/or any external area, regional, or statewide plans this project supports.

5. MAINTENANCE AND SUSTAINABILITY

A. Explain how the site will be maintained and monitored (maintenance plans, estimated cost, and future budgeting commitments, etc.) after construction.

B. Describe the best management practices that will be used to construct the trail to ensure that the trail and its amenities will be sustainable.

6. WILDLIFE AND NATURAL RESOURCES

A. Describe how potential impacts to wildlife and natural resources were evaluated during the project scoping phase (using 'Planning Trails with Wildlife in Mind', mapping tools, etc.). Include any positive impacts this work will showcase.

B. Describe any wildlife and natural resources issues raised by CPW staff during the application consultation.

C. Explain how potential wildlife and natural resource impacts will be avoided, minimized, and/or mitigated (trail realignment, seasonal closures (include dates), signage, gates, game cameras, etc.)

7. PUBLIC ENGAGEMENT & PARTNERSHIPS

A. Outline public engagement activities for this project (public meetings, comment periods, surveys, etc.)

B. Describe any partnerships that will ensure the project's success (public agencies, conservation or recreation groups, local businesses, etc.)

C. Describe how potential opposition to this project or its implementation will be identified, addressed and managed.

8. BUDGET AND FUNDING

A. Describe the source of match for the project and when it will be secured. Include in-kind donations and partner contributions.

B. Describe any consequences if this funding application is unsuccessful (loss of partner funds, staff capacity, expiration of surveys, etc.).

Project Name: Trailheads on the Great Western Trail Project Sponsor: Great Western Trail Authority

Non-Federal Environmental Form

ENVIRONMENTAL CHECK LIST (for projects outside of NEPA requirements) (Construction Grants Only)

Applicants are responsible to complete this form with local agency staff or an environmental consultant to address any environmental impacts associated with the project, including: securing all necessary permits, licenses, clearances, and environmental analysis documentation necessary to comply with local, state, or federal law. Please fill out the table below and associated narratives.

ENVIRONMENTAL CONSIDERATIONS Indicate potential for adverse impacts	NOT APPLICABLE Resource does not exist	NEGLIGIBE IMPACTS Exists but no or negligible impacts	MINOR IMPACTS	IMPACTS EXCEED MINOR	MORE DATA NEEDED TO DETERMINE DEGREE OF IMPACT
 Plants/fish species of special concern and habitat; state/federal listed or proposed for listing* 		x			
 Unique or important aquatic habitat; e.g. fish passage 	x				
 Water quality/quantity – surface and ground water considerations 	x				
4. Stream flow characteristics	×				
5. River corridors/lakes/ponds/ seasonal water ways**			x		
6. Wetlands/floodplains		×			
7. Storm water runoff	x				
8. Sedimentation	x				
 Disturbances to neighboring properties 		x			
10. Soil/erosion		x			
 Introduction or promotion of non- native species 		x			
12. Environmental disturbances during construction					x

*If the proposed project affects threatened or endangered species or critical habitat listed at the federal or state level, concurrence with a CPW wildlife manager or biologist is required prior to the submission of this application *If the proposed project lies within 200 feet of a stepam giver lake pond spacenal stepam or reconcir, concurrence with

**If the proposed project lies within 200 feet of a stream, river, lake, pond, seasonal stream or reservoir, concurrence with a CPW aquatic biologist is required prior to the submission of this application

MITIGATION: Please describe how any impacts exceeding negligible will be mitigated, some considerations below:

- Alternative design or trail route system
- Seasonal Closures

I.

- Screening of users from wildlife area, protection of critical habitat, channeling use through less . sensitive habitat areas
- Re-vegetation of disturbed areas and control of invasive species
- Management of users and related activities with signs, fencing, and education programs
- Consideration of runoff when selecting project materials, such as uncured concrete that would encourage seepage
- Comprehensive storm water runoff plan

BENEFIT: Please describe if the project will have a positive impact on wildlife and/or sensitive species; some consideration below:

- Habitat improvement such as restoration of native habitat, wetlands restoration, erosion reduction, sediment reduction, river corridor clean-up, or plantings with a diversity of species and plant types for habitat restoration, and the reduction or elimination of non-native plant species
- . Education of users through environmental education programs, opportunities for "watchable wildlife," and wildlife impact monitoring

ENVIRONMENTAL COMPLIANCE: The applicant is responsible for adhering to all applicable environmental compliance regulations including: Migratory Bird Treaty Act; concurrence with US Fish and Wildlife Service if any federally listed species of concern exist in project area; Clean Water Act section 404; US Army Corps of Engineers 404 permits; raptor buffer guidelines and incorporation of CPW recommended wildlife best management practices; CO Senate Bill 40 (33-5-101-107, CRS 1973 as amended); Colorado Historical, Prehistoric and Archeological Resources Act.

GREAT WESTERN TRAIL AUTHORIT

Printed name of applicant:

An authorized person must sign here, such as the applicant's executive director, county commission chairperson, or city council chairperson. Must be same person as Application Checklist.

ans, Chr 10/10/18 Signature of applicant

OBERLANDER, FROJECT MANAGER, INTERWEST CONSULTIN

Printed name, title of authority: Agency natural resource specialist or hired consultant that completed this checklist must sign here. The applicant and title of authority must be different.

Signature authority:

10-10-18

2

Multi-project Budget Summary



NON-MOTORIZED TRAILS GRANT			WILL
CPW Grant #			
Organization	Great Western Trail Aut	hority	
Project title	Trailheads on the Great	Western Trail	
	CPW Trails Grant Request	Total project match	Total Funding
Trailhead #1	\$73,944.90	\$18,486.23	\$92,431.13
Trailhead #2	\$46,243.39	\$11,560.84	\$57,804.23
Trailhead #3	\$39,811.70	\$9,952.93	\$49,764.63
ТОТА	L \$160,000.00	\$40,000.00	\$200,000.00

COLORADO PARKS & WILDLIFE

Multi-project Budget - 1

NON-MOTORIZED TRAILS GRANT															~	
Project details						Match details										
CPW Grant #	S			Source of match Type						Date	available		Amount			
Organization	Great Western Tr					Greaty Wester	n Trail A	Authority			Cash	Ja	n-24	\$	1 4	86.23
Project title	Trailheads on the		n Trail - Site 1													
Grant Request (auto populates)	\$	73,944.90														
Local match	\$		Min. Match	\$	18,486.23											
Project Total	\$	92,431.13											Match Total	\$	14	86.23
Description		Qty	Unit type		Cost per unit	Total			Туре		CPW Grant	Loca	l match		Balance	
Contracted Services																
Overlot Grading		10242	Sq. Ft.	\$	75	\$ 3	407.50	Cash		\$	3 726.00	\$	681.50	\$		
Road Base - Gravel - 6"		1138	Sq. Yd.	Ś	2 00		898.00	Cash		Ś	1 118.40		779.60	Ś		-
Fencing		440	Linear Ft.	Ś	6 00		400.00	Cash		Ś	2 120.00		280.00	Ś		-
Contractor Supervision		4%			\$88,706	s	725.63	Cash		Ś	980.50	Ś	74 13	Ś		-
•		.,,,			<i>,</i> ,	Ś				т		Ŧ		ŝ		-
				1		s								ŝ		-
						\$								ŝ		<u> </u>
Salary/Wages						7		1						Ŷ		
						\$	-							\$		-
						\$								\$		-
						\$	-							\$		-
Materials/Supplies																
						\$	-							\$		-
						\$	-							\$		-
						\$	-							\$		-
Additional Categories			-					•				-		•		
		1		1				1		1				•		
				<u> </u>		\$	-	<u> </u>						\$		-
		I		L		\$	-							\$		•
TOTAL						\$ 92,4	431.13			\$	73,944.90	Ş	18,486.23			

COLORADO PARKS & WILDLIFE

Multi-project Budget - 2

NON-MOTORIZED TRAILS GRANT		K. WIL													
Project details						Match details									
CPW Grant #	CPW Grant #					Source of					Туре	[Date available		Amount
Organization	Great Western T					Great We	stern Trail Au	ıthority					Jan-24	\$	11,560.85
Project title	Trailheads on the		n Trail - Site #2	2											
Grant Request (auto populates)	\$	46,243.39													
Local match	\$		Min. Match	\$	11,560.85										
Project Total	\$	57,804.24											Match Total	\$	11,560.85
Description		Qty	Unit type		Cost per unit	Ī	Fotal		Туре		CPW Grant		Local match		Balance
Contracted Services															
Overlot Grading		5180	Sq. Ft.	\$	3.75	\$	19,425.00	Cash		\$	15,540.00	\$	3,885.00	\$	-
Road Base/Gravel - 6"		576	Sq. Yd.	\$	21.00	\$	12,096.00	Cash		\$	9,676.80	\$	2,419.20	\$	-
Fencing		401	Linear Ft.	\$	60.00	\$	24,060.00	Cash		\$	19,248.00	\$	4,812.00	\$	-
Contractor Supervision		4%		\$	55,581.00	\$	2,223.24	Cash		\$	1,778.59	\$	444.65	\$	
					,	\$	-				,			\$	
						\$	-							S	-
						\$	-							Ś	-
Salary/Wages		1													
				1		\$	-					1		s	-
						\$	-							ŝ	-
						\$	-							ŝ	-
Materials/Supplies				<u> </u>		Ŷ						<u> </u>		÷	
			[<u> </u>		\$	-			<u> </u>		<u> </u>		s	
						Ş	-							Ś	
						Ş								Ś	
Additional Categories		1	1			~	-					1		~	-
		1	1	1		\$						1		s	
						ş Ş								ر د	
						ş								ç ç	
TOTAL		!	L	I		\$	57,804.24			s	46,243.39	ć	11,560.85	ç	
TUTAL						Ş	57,004.24			Ş	40,243.39	Ş	11,360.85		

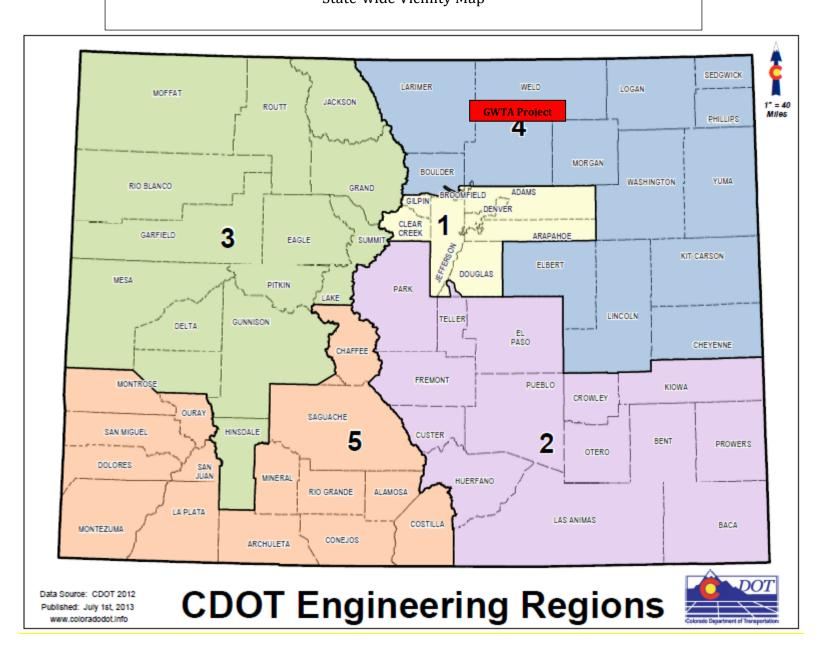
COLORADO PARKS & WILDLIFE

Multi-project Budget - 3

NON-MOTORIZED TRAILS GRANT							2. WILL								
	Project details									ļ	Match details				
CPW Grant #						Sour	Source of match Type Date available						Amount		
Organization	Great Western Trail Aut					Grea	t Western Trail Au	uthority					Jan-24	\$	9,952.93
Project title	Trailheads on the Great		n Trail - Site #3	3											
Grant Request (auto populates)		689.20													
Local match			Min, Match	\$	9,897.30										
Project Total	\$ 49,4	186.50											Match Total	\$	9,952.93
														_	
Description	Qi	ty	Unit type		Cost per unit		Total		Туре		CPW Grant		Local match		Balance
Contracted Services			T			1		1							
Overlot Grading	42		Sq. Ft.	\$			15,862.50	Cash		\$	12,690.00	\$	3,172.50		-
Road Base/ Gravel - 6"	47	70	Sq. Yd	\$	21.00	\$	9,870.00	Cash		\$	7,896.00	\$	1,974.00		-
Fencing	36	54	Linear Ft.	\$	60.00	\$	21,840.00	Cash		\$	17,472.00	\$	4,368.00	\$	-
Contractor Supervision	4	%		\$	47,850.00	\$	1,914.00	Cash		\$	1,531.20	\$	382.80	\$	-
						\$	-							\$	-
						\$	-							\$	-
						\$	-							\$	-
Salary/Wages															
						\$	-							\$	-
						\$	-							\$	-
						\$	-							\$	-
Materials/Supplies						-									
						\$	-							\$	-
						\$	-							\$	-
						\$	-							\$	-
Additional Categories															
						\$	-							\$	-
						\$	-							\$	-
						\$	-							Ş	-
TOTAL						\$	49,486.50			\$	39,589.20	\$	9,897.30	_	

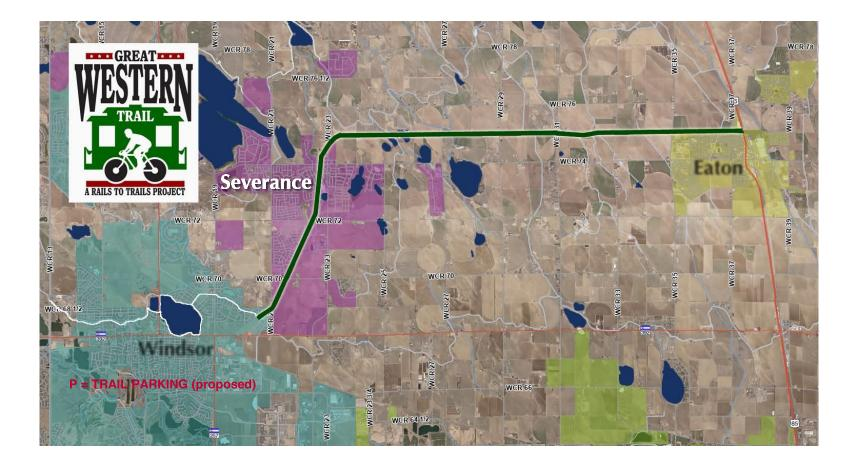


Document #6 **Trailheads on the Great Western Trail** State-wide Vicinity Map



<u>Document 6</u> Great Western Trail Authority <u>Trailheads on the Great Western Trail</u>

Local Vicinity Map



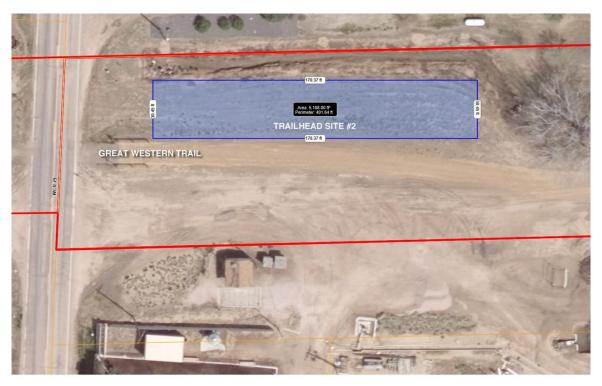
Document 6 Great Western Trail Authority Trailheads on the Great Western Trail Site #1



TRAILHEAD SITE #1 Lat: 40.53176° N Lon: 104.71568° W



Document 6 Great Western Trail Authority Trailheads on the Great Western Trail Site #2



TRAILHEAD SITE #2 Lat: 40.53100° N Lon: 104.79329° W



Document 6 Great Western Trail Authority Trailheads on the Great Western Trail Site #3



TRAILHEAD SITE #3 Lat: 40.52851° N Lon: 104.85087° W





To whom it may concern,

I would like to take this opportunity to strongly encourage you to consider the grant application for the Colorado Parks and Wildlife Grant from the Great Western Trail Association. This grant would help support the funding to build 3 trail heads alongside the existing Great Western trail between The Town of Severance and The Town of Eaton. Connecting both amazing towns would not only be a benefit for those community members, but also Northern Colorado.

As the Executive Director of Eaton Area Park and Recreation District one of my roles is to ensure we're doing everything we can to improve the quality of life for our stakeholders. I truly believe building out these additional trails not only shows our commitment to our community, but the vision we have for Eaton and Northern Colorado holistically.

Thank you for your consideration of this grant. The Great Western Trail Association and Eaton Area Park & Recreation District will continue to be great partners and look forward to the future. If you have any questions or would like clarity in relation to anything specific, please don't hesitate to reach out to me.

Sincerely, Dean Campos Executive Director Eaton Area Park & Recreation District deancampos@eaprd.com 970-893-1199



EATON SCHOOL DISTRICT RE-2

Jay Tapla, Superintendent 970-454-3402 211 1st Street Eaton, CO 80615

September 26, 2023

Dear Colorado Parks and Wildlife,

I would like to take this opportunity to strongly urge you to consider the grant application from the Great Western Trail Authority for their next phase of the trail to build three trailheads between Eaton and Severance.

I believe the "Trailheads on the Great Western Trail" project will continue to serve both communities well and allow trail riders and walkers a scenic and safe place to travel. I have no doubt that the trail will continue to be used by a number of people in the Eaton area. I know our schools have benefited from these projects and will continue to benefit from them in the future. My wife and I have walked the trail many times, and it is a true asset to our communities. This project is something that I support fully.

I appreciate the Great Western Trail Authority for working to make this dream a reality and know it can only be achieved with your help.

Thank you for considering this project. It is a wonderful opportunity for our students and community.

Respectfully yours,

Jay Tapi⁄a Superintendent ∉aton School District



September 27, 2023

State Trails Committee Colorado Parks & Wildlife

To Whom it May Concern:

The Town of Eaton is in strong support of the CPW Non-Motorized Construction Grant to design and construct parking areas for site #1 listed in the grant request. The Town is appreciative of the Great Western Trail Authority's (GWTA) work and dedication to provide a wonderful trail in this part of Colorado and this is a crucial next step. The Town of Eaton will endeavor to work with the GWTA to make this property available to GWTA and we believe that this site has enough space available for future enhancements.

Thank you for your consideration!

Sincerely Wesley LaVanchy Town Administrator Town of Eaton

(970) 454-3338

Document checklist

NON-MOTORIZED TRAILS GRANT APPLICATION – CONSTRUCTION OR MAINTENANCE

PROJECT DETAILS

Organization

Project title

DOCUMENTS

PRE-APPLICATION - SEPTEMBER

Document	Source	Submission format
\Box 1. Scope of work	Applicant's own	PDF
□ 2. Project map	Applicant's own	PDF

FULL APPLICATION - OCTOBER		
Document	Source	Submission format
□ 3. Application form	CPW template	PDF
□ 4. Timeline	CPW template	PDF
🗆 5. Budget	CPW template	Unprotected Excel file
🗌 6. Photographs & maps	Applicant's own	Merged PDF (5 pages max)
□ 7. Letters of support	Various	Merged PDF (5 letters max)
□ 8. Resolution	Applicant's own	Signed PDF
9. Environmental forms	CPW Template	Signed PDF
□ 10. Formal EA or NEPA*	Federal Template	Web link or PDF
ADDITIONAL PROJECT INFORMATION		
11. Required match funding secured (including cash match funds)		
12. Construction projects have been evaluated for permits and, if required, permits obtained.		
13. Project area is owned by a public land agency or has an easement that designates the area be open to the public for at least 25 years.		
 14. Conservation/Youth Corps or other organization will be used on the project. Name of organization: 		

 15. Volunteers will be utilized on the project Name of organization:

*Must be completed prior to application presentations in January.