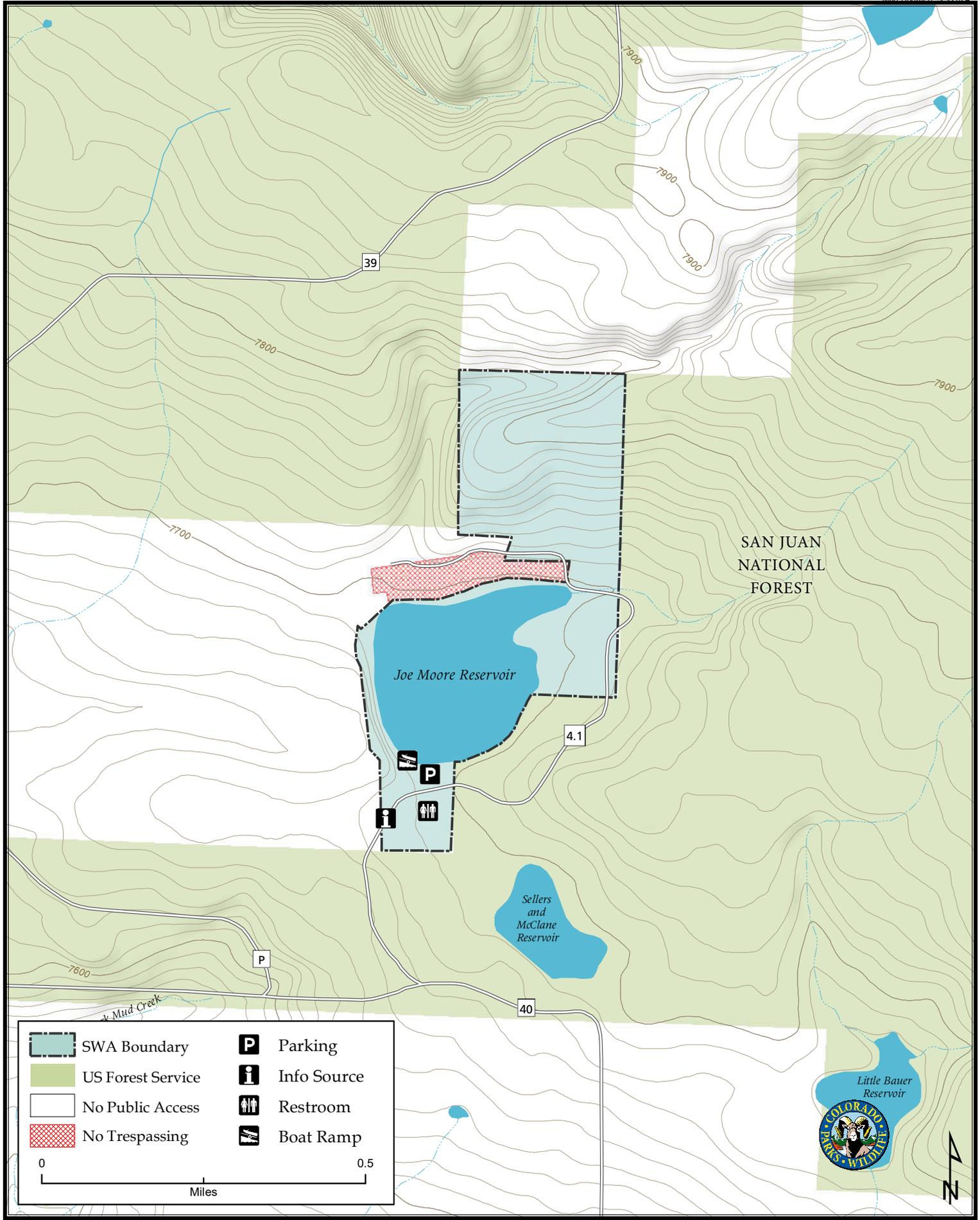



Joe Moore Reservoir State Wildlife Area

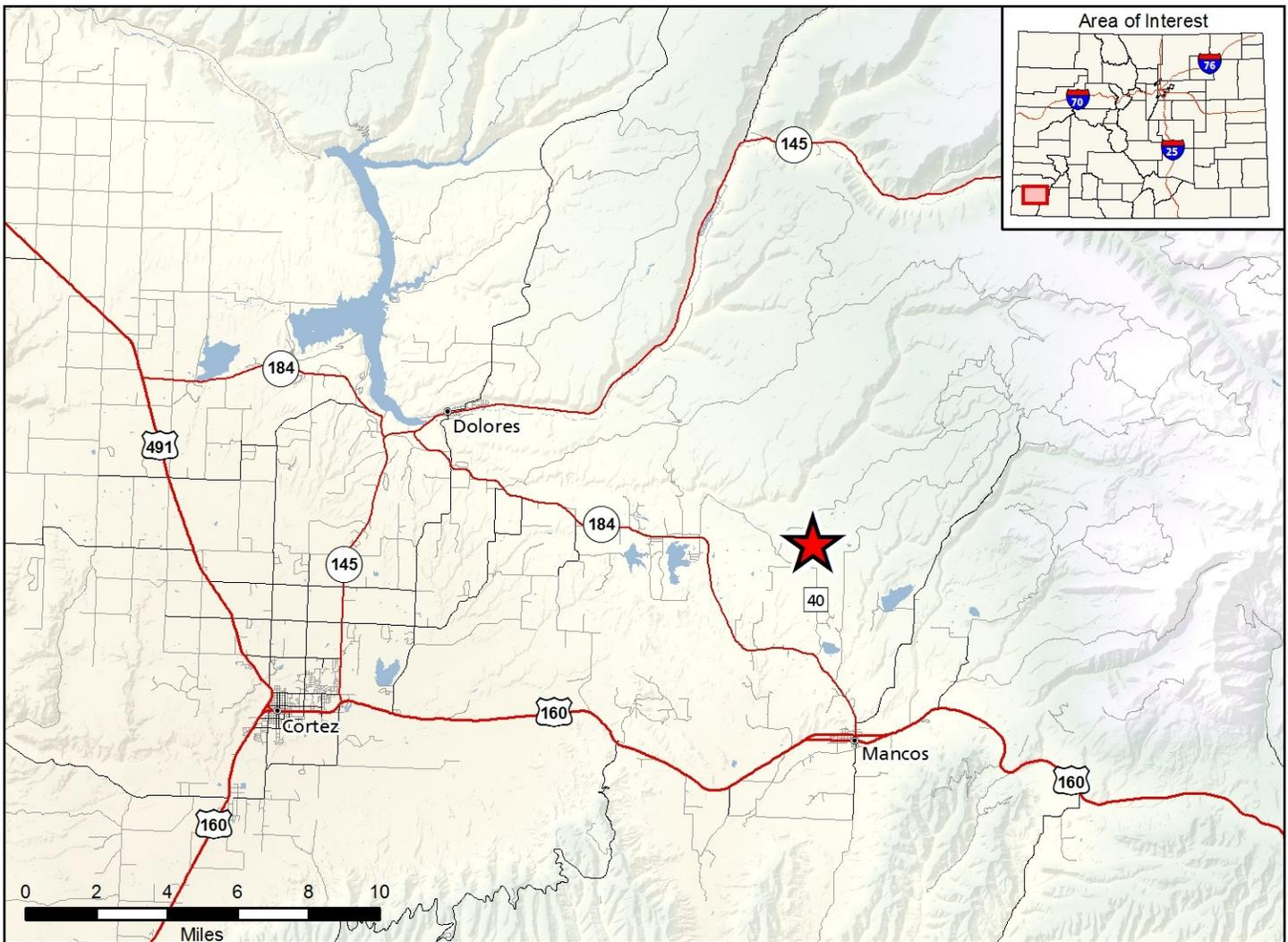
Map Updated 5/9/2024



	SWA Boundary		Parking
	US Forest Service		Info Source
	No Public Access		Restroom
	No Trespassing		Boat Ramp

0 0.5
Miles





Joe Moore Reservoir SWA - Montezuma County

From Cortez, go 16 miles east on U.S. 160 to Highway 184 at Mancos, then 2 1/2 miles northwest (left) to County Road 40, and 4 miles north (right) to the reservoir.

Wildlife Area Offers:

Hunting: Waterfowl

Fishing: Coldwater lake

Recreation: Hiking, Wildlife Viewing

Regulations:

In addition to or in place of those restrictions listed in regulation #900 the below listed provisions or restrictions apply (see Ch. 9, <http://cpw.state.co.us/aboutus/Pages/Regulations.aspx>).

- a. Launching and use of vessels may be allowed as posted. Contact the Durango CPW office for current information. When allowed, operating a vessel in a manner that creates a whitewater wake is prohibited.
- b. Discharge of firearms or bows is prohibited, except while hunting.
- c. Dogs are allowed but must be kept under control on a physical leash by the handler at all times, except as authorized in #900(C)(15).

More Information:

CPW Office (Durango): (970) 247-0855

CPW Website: <http://cpw.state.co.us/>