

6060 Broadway Denver, CO 80216 P 303.866.3203

TO: Members of the Colorado Parks and Wildlife Commission

FROM: Krista Heiner, Regulations Manager

RE: May 4-5, 2022 Parks and Wildlife Commission Meeting, Regulatory Items

DATE: April 22, 2022

The regulatory items detailed below are scheduled to be addressed at the Colorado Parks and Wildlife Commission's May 4-5, 2022 meeting.

If there are questions about any of the agenda items below, or if additional information is needed, please feel free to contact Krista Heiner at 303-291-7625 or krista.heiner@state.co.us.

FINAL REGULATIONS

Agenda Item 12: Chapter W-2 - "Big Game" - 2 CCR 406-2 (Step 1 of 1)

Open for final consideration of regulations, including but not limited to, the following:

 Adoption of all limited license numbers for black bear, deer, elk, pronghorn and moose for all Game Management Units in the state that have limited licenses for these species for the 2022 big game seasons.

Agenda Item 13: Chapter W-0 - "General Provisions" - 2 CCR 406-0 (Step 1 of 1)

Open for final consideration of the following regulations:

• Updating the common name of Ptychocheilus lucius.

Agenda Item 14: Chapter W-10 - "Nongame Wildlife" 2 CCR 406-10 (Step 1 of 1)

Open for final consideration of the following regulations:

- Removing rubber buckshot and rubber slugs from the list of authorized hazing techniques codified in W-1000.A.10.a.
- Repealing and restating emergency regulation W-1005.1.a to remove rubber buckshot and rubber slugs from the list of authorized hazing techniques.
- Updating the common name of *Ptychocheilus lucius* codified in W-1003.A.1.
- Updating the common name of Ptychocheilus lucius codified in W-1004.A.1.

Agenda Item 15: Chapter P-1 - "Parks and Outdoor Recreation Lands" - 2 CCR 405-1 (Step 2 of 2)

Open for final consideration of regulations including, but not limited to, the following:

Pilot testing a timed entry reservation system at Eldorado Canyon State Park.



Director's Office 6060 Broadway Denver, CO 80216 P 303.297.1192

MEMORANDUM

TO: Colorado Parks and Wildlife Commissioners

FROM: Dan Prenzlow, Director

DATE: April 22, 2022

SUBJECT: Limited license recommendations for deer, elk, pronghorn, moose, and black bear

This letter is a summary and explanation of the enclosed Colorado Parks and Wildlife (CPW) annual limited big game license recommendations for the 2022 big game hunting season. The sum of these recommendations is 269,000 limited licenses, for 2,800 individual hunt code quotas, that represent the majority of the hunting opportunity for over 800,000 big game animals.

Additional details are included in both regulation form and in a series of table summaries titled 2022 Big Game License Recommendations Summary. The summary tables were sent to the Parks and Wildlife Commissioners and posted to the CPW Commission webpage. They can be found at the following link:

https://cpw.state.co.us/aboutus/Pages/CommissionMeeting2022-5.aspx

Information in these tables, hereafter referred to as Summary Tables, transitions from a high-level summary to increasingly species-specific. Page 1, which has bulleted highlights, and Page 2 with Regional and Statewide totals for all species are particularly informative. After that, each species has a table with license totals and changes for every population as well as figures and data demonstrating factors important to license setting.

The 2022 license recommendations are based on evaluation of previous harvest, age and sex classification data, survival estimates from radio-collared animals, population estimates, herd performance and trends, hunter distribution, Big Game Season Structure (BGSS) dates and timing, past licensing trends, and social considerations for each big game herd in Colorado.

The Colorado Parks and Wildlife Commission publicly approves each Herd Management Plan (HMP), Bear Management Plan, BGSS dates, and all limited license recommendations. The HMP for each herd incorporates the capability of the habitat to support big game populations, other social and biological limiting factors, and input from the public, organizations, and other agencies about their issues and concerns regarding hunting management and herd objectives. Annual harvest objectives and the resulting license recommendations for all hunts



are designed to achieve the management objectives approved in the HMP. Female license increases are recommended in herds that are performing well and are within or above population objective ranges and female license reductions are recommended in herds that are within or below population objective ranges. CPW staff use previous 3-year averages of hunter success rates to predict current year harvest rates for setting license recommendations necessary to achieve harvest objectives.

A Data Analysis Unit (DAU) is the geographic area and identifying number of a relatively discrete big game population or herd. DAUs can contain multiple Game Management Units (GMUs), which are geographic areas delineated to distribute hunters.

Deer

Approximately 218,000 hunters applied for Colorado deer licenses in 2022. The majority of deer hunting in Colorado is managed by limited licenses; the only exceptions are over-the-counter (OTC) white-tailed deer licenses available in the Southeast Region.

CPW staff are recommending a similar statewide total deer license number as last year; all changes result in a decrease of 500 deer licenses (-<1%) to 102,000 limited licenses.

Plains deer quota recommendations are similar to last year with a total quota recommendation of 20,500 (-94, -<1%) for 2022.

For all rifle seasons statewide, we are recommending a total decrease of 520 (-1%) buck licenses and no change in either-sex licenses. Buck license recommendations were reduced in herds that are now within or below HMP sex ratio objective ranges (examples include D-9 Middle Park, D-24 Groundhog, D-40 Cimarron, and D-52 Hermosa).

Buck license recommendations were increased in herds that are within or above HMP sex ratio objectives (examples include D-3 North Park, D-29 Mesa Verde, and D-34 Wet Mountains, and D-51 South Grand Mesa). Twenty-four of 54 (44%) of the state's deer herds have sex ratios above their HMP sex ratio objective ranges.

In DAUs where CWD prevalence is greater than 5%, management actions have been implemented to reduce prevalence, including buck license increases to manage sex ratios to the lower end of HMP sex ratio objectives for several herds (examples include D-3 North Park (9% prevalence), D-41 Logan Mountain (6% prevalence) and D-51 South Grand Mesa (7% prevalence)).

HMP sex ratio objectives, observed sex ratios, and CWD prevalence estimates for each herd are included in the Deer Table, which is page 6 of the Summary Tables.

The statewide total rifle antlerless license recommendation is 19,320, up from 19,150 (+170, +1%). Antlerless license increases are recommended in herds that are performing well and are within or above population objective ranges, and to address or prevent game damage. Alternatively, these recommendations keep regular season doe licenses at the minimum of 10 licenses per hunt code for all deer DAUs west of I-25 that are below population objective. In

these below-objective herds, the majority of doe licenses are private-land-only licenses to address game damage. Private-land-only licenses and licenses with special restriction to address deer conflicts near towns make up over 80% of the doe licenses in below-objective herds.

Antlerless license reductions are recommended in herds that are within or below HMP population objective ranges (examples included D-7 White River, D-34 Wet Mountains, and D-55 Arickaree).

Antlerless license increases are recommended in herds that are within or above HMP population objective ranges (examples included D-21 West Elk, D-22 Taylor River, D-25 Powderhorn, D-29 Mesa Verde, and D-30 San Juan).

The statewide post-hunt 2021 deer population estimate is 416,000, down from 428,000 last year. The sum of statewide population objective ranges is 438,000-520,000 for all 54 deer herds combined. In 2021, 26 of 54 (48%) deer DAUs are within their population objective ranges. The statewide deer population has averaged 420,000 over the last 11 years. The decade prior to that was marked by significant declines in the some of the large westernmost herds in the state. Diverse habitat types and environmental conditions around the state create considerable geographic variability in population performance.

CPW annually monitors well over 1,000 radio-collared mule deer in five Intensive Mule Deer Monitoring Areas to estimate survival. CPW also conducts post-hunt herd inventories, primarily with helicopters, to estimate the sex ratios of males/100 females and the age ratios of young/100 females. In addition to survival rates, these ratios are needed to estimate population size using population models. The Summary Tables include the number of animals classified and sex ratios by DAU, Region, and statewide.

The average of sex ratio objectives for deer herds statewide is approximately 30 bucks/100 does, the averages of HMP sex ratio objective range minimums and maximums is 27 and 31 bucks/100 does respectively. During the post-hunt herd inventories in 2021, CPW staff classified 78,000 deer and observed an average sex ratio of 29 bucks/100 does. The statewide average observed age ratio from helicopter inventory was 59 fawns/100 does, the same as observed in 2020.

Many deer herds are performing well and others are stable but at much lower population sizes than desired. Colorado remains a premier destination for deer hunters.

Elk

In 2022, approximately 238,000 hunters applied for Colorado limited elk licenses. All rifle antlerless, muzzleloader, first, fourth, and late season elk licenses are limited. Archery licenses and second and third rifle bull seasons in many GMUs are also limited.

CPW is recommending 123,100 limited elk licenses, down 800 (-<1%) licenses from last year.

Archery hunting in elk DAU E-32 Lower Rio Grande was limited starting in 2022. Converting what were previously over-the-counter unlimited licenses to limited licenses results in an increase of 2,000 limited archery licenses, which masks the magnitude of the actual reduction in total limited licenses.

Continuing with an 18-year trend, antlerless elk license recommendations are reduced from last year by 1,300 (-2%) to 64,500. The statewide total for antlerless elk licenses is now less than half of what it was at its peak in 2004 of 132,500, see Page 4, Quota Breakdown History. Antlerless elk license reductions are the result of a combination of herds achieving HMP population objectives through antlerless harvest, low calf/cow ratios reducing population productivity, and increases in HMP population objective ranges.

The 2021 post-hunt estimate of 309,000 is up from the 294,000 in 2020. The statewide elk population is increasing, elk populations are responding to reductions in antlerless harvest. The sum of Colorado's post-hunt HMP population objective ranges for elk statewide is 252,000-306,000 for all 42 elk herds combined. The sum of statewide objective ranges is partially based on historic HMPs. Plans written before 2001 were written with outdated population models that underestimated elk numbers; as we update plans, we expect population objectives to change. Because season and license setting is designed to use antlerless harvest to bring elk populations to herd objectives, further reductions in antlerless licenses are anticipated in the future as more elk populations reach objectives or population objectives increase.

As we've intentionally reduced elk populations to achieve population objectives, hunters and outfitters increasingly have expressed concern that elk populations are becoming too low in some herds, despite the fact that 20 of 42 (48%) elk herds are above their current population objective ranges. Nonetheless, public perception of the desired number of elk in Colorado varies. CPW gives serious consideration to changing population objectives in herds as HMPs are updated and tries to balance public interests of landowners, local communities, public land management agencies, and hunters. Long-term experience with balancing these interests has informed CPW on the upper and lower social thresholds for elk population size in many herds, which benefits us greatly in herd management planning efforts.

The average of post-hunt sex ratio objectives in totally limited elk DAUs and expected sex ratios in over-the-counter DAUs for elk herds statewide is approximately 24 bulls/100 cows. In 2021, during the post-hunt herd inventories, CPW staff used primarily helicopter surveys to classify 108,000 elk and observed a statewide average sex ratio of 21 bulls/100 cows, compared to 20 bulls/100 cows in 2020.

During these surveys over the past decade, CPW has documented declining calf/cow ratios in the southern half of the state. Northern Colorado historically has had higher calf ratios by about 10 calves/100 cows. In 2021, we observed 40 calves/100 cows during post-hunt herd inventories compared to 39 calves/100 cows in 2020. Elk research and continued management changes are necessary since calf production remains low in many herds. Low calf ratios reduce the number of elk licenses CPW can issue.

The 2022 reductions in antlerless licenses are consistent with licensing trends of the last 18 years because many herds are near the desired population size and some have lower calf ratios. Having a combination of units that are limited in all seasons and units with both limited and over-the-counter hunting seasons allows us to offer a wide range of hunting opportunities on the nation's largest elk population.

Pronghorn

In 2022, approximately 93,000 hunters applied for Colorado limited pronghorn licenses. The majority of pronghorn licenses are limited, with the notable exception of over-the-counter archery licenses available in 70% of GMUs.

CPW is recommending 22,200 limited pronghorn licenses, down 1,400 (-6%) licenses from last year.

Recommended license reductions are in the Southeast and Northeast Regions (examples include PH-1 Escarpment, PH-5 Haswell, PH-7 Thatcher, PH-12 Cheyenne, and PH-13 Tobe).

Pronghorn license reductions are the result of both new HMP's with increases in population objective ranges and lower fawn/doe ratios due to drought reducing population productivity. Many of these herds are within, but at the bottom of new HMP population objective ranges. We consistently observe lower pronghorn fawn production and survival in drought years such as 2021.

The estimated statewide post-hunt pronghorn population is 78,000, up from 77,000 in 2020. The sum of statewide population objective ranges for hunted pronghorn herds is 69,000-81,000 combined. Seven of 29 (24%) pronghorn DAUs are within HMP population objective ranges.

Pronghorn license reductions account for lower fawn production resulting from poor forage conditions and drought. Herds should respond quickly when we receive better moisture in the future. Colorado offers some excellent hunting for one of North America's most iconic animals.

Moose

Demand far exceeds allocation; 54,000 individuals applied for moose in 2022.

For 2022, we are continuing the trend of increasing license recommendations with a total of 592 limited moose licenses, an increase of 60 (+11%) from last year.

These recommendations include 251 (+17, +7%) bull and either-sex licenses and 341 (+43, +14%) antlerless licenses.

Antlerless moose license recommendations are designed to manage moose populations toward HMP population objectives and keep moose populations within the capability of their habitat. Almost half of the antlerless license increases are in M-1 North Park. Additionally, antlerless licenses have considerably lower success rates than antlered licenses.

The estimated statewide 2021 post-hunt moose population is 3,500, up from 3,200 in 2020.

We now have moose hunting in 74 GMUs, up from 39 GMUs in 2013. We are fortunate our moose populations continue to do well because many other states are experiencing declines in moose. The growing number and distribution of moose in Colorado have resulted in greater hunting and viewing opportunities.

Black Bear

In 2022, CPW is recommending 20,700 limited licenses for all seasons and methods of take for black bear. This is the same as last year's quota and therefore represents no change. In 2022, statewide harvest is projected to be about 1,500 bears with a statewide total mortality of approximately 2,000 bears. As in 2021, the availability of add-on OTC bear licenses in half of Colorado's 17 DAUs is expected to continue to help reach harvest objectives in those specific units.

Bear season structure changes implemented as part of the BGSS in 2020 were designed to remove unnecessary barriers to bear hunting whenever possible to achieve DAU harvest objectives, while still managing bear hunter crowding during the early seasons or in quality deer and elk units.

Current management objectives are to reduce bear populations in 9 DAUs and stabilize populations at present levels in the remaining 8 DAUs. These DAU objectives are what guided managers' selection between one of the two bear licensing strategies that are available to structure hunting opportunity under the 2020-2024 BGSS. Over-the-counter licenses will be available during archery, muzzleloader and concurrent rifle seasons in 9 DAUs (plus B-99 Eastern Plains), as well as all statewide PLO hunts.

Continuation of the non-resident bear license fee reduction implemented in 2019, coupled with the availability of OTC bear licenses in many DAUs, contributed to an increase of 3,000 more licenses sold in 2021 over 2020. This increase in hunters in DAUs selected for the unlimited add-on license strategy successfully generated additional harvest towards management goals.

Conclusion

The 2022 big game license recommendations are biologically sound, based on management plans, and provide for an economically significant and diverse amount of big game hunting throughout Colorado. These recommendations and the associated OTC licenses provide the opportunity for more than 300,000 hunters to enjoy the incredible big game resources of the State. They also represent thousands of hours of employees' collective efforts to conduct herd inventories, obtain harvest estimates, incorporate this information into predictive models, and finally to set limited license recommendations. I am pleased to present these recommendations as a testament to the incredible wildlife resources CPW manages for the enjoyment of the people of Colorado and its visitors.

If you have any questions on this information, or anything else about limited license numbers, feel free to give me a call prior to the Commission meeting. Thank You.

C: R. DeWalt

Regional Managers

B. Dreher

M. Eckert

A. Holland

M. Vieira

M. Lloyd

S. Huwer

Senior Biologists

K. Heiner

2022 BIG GAME LICENSE RECOMMENDATION SUMMARY BY SPECIES

April 21, 2022

DEER

- CPW staff are recommending a similar statewide total deer license number as last year; all changes result in an decrease of 500 deer licenses (-0.4%) to 102,000 limited licenses.
- For all rifle seasons, we are recommending a statewide total decrease of 520 (-1%) buck, no change in either-sex, and increase of 170 (+1%) antlerless licenses.
- Buck license recommendations were reduced in herds that are now within or below Herd Management Plan (HMP) sex ratio objective ranges (examples include D-9 Middle Park, D-24 Groundhog, D-40 Cimarron, and D-52 Hermosa).
- In DAUs where CWD prevalence is greater than 5%, management actions were taken to reduce prevalence, including buck license increases for several herds (examples include D-3 North Park (9% prevalence), D-41 Logan Mountain (6% prevalence) and D-51 South Grand Mesa (7% prevalence)).
- Antlerless license increases are recommended in herds that are within or above HMP population objective ranges (examples included D-21 West Elk, D-22 Taylor River, D-25 Powderhorn, D-29 Mesa Verde, and D-30 San Juan).
- Antlerless license reductions are recommended in herds that are within or below HMP population objective ranges (examples included D-7 White River, D-34 Wet Mountains, and D-55 Arickaree)

ELK

- CPW is recommending 123,100 limited elk licenses, down 800 (-0.6%) licenses from last year.
- Archery hunting in elk DAU E-32 Lower Rio Grande was limited starting in 2022. Converting what were previously over-the-counter unlimited licenses to limited licenses results in an increase
 of 2,000 limited archery licenses, which masks the magnitude of the actual reduction in total limited licenses.
- Continuing with an 18-year trend, antierless elk license recommendations are reduced from last year by 1,300 (-2%) to 64,500. The statewide total for antierless elk licenses is now less than half of what it was at its peak in 2004 of 132,500.
- Antlerless elk license reductions are the result of a combination of herds achieving HMP population objectives through antlerless harvest, low calf/cow ratios reducing population productivity, and increases in HMP population objective ranges.

PRONGHORN

- CPW is recommending 22,200 limited pronghorn licenses, down 1,400 (-6%) licenses from last year.
- Pronghorn license reductions are the result of both new HMP's with increases in population objective ranges and lower fawn/doe ratios due to drought reducing population productivity.
- Recommended license reductions are in the Southeast and Northeast Regions (examples include PH-1 Escarpment, PH-5 Haswell, PH-7 Thatcher, PH-12 Cheyenne, and PH-13 Tobe).
 Many of these herds are within, but at the bottom of new HMP population objective ranges.

MOOSE

- CPW is recommending 592 limited moose licenses, an increase of 60 (+11%) from last year
- These recommendations include 251 (+17, +7%) bull and either-sex licenses and 341 (+43, +14%) antlerless licenses.
- Antlerless moose license recommendations are designed to manage moose populations toward HMP population objectives and keep moose populations within the capability of their habitat.
 Almost half of the antlerless license increases are in M-1 North Park. Additionally, antlerless licenses have considerably lower success rates than antlered licenses.

BLACK BEAR

- CPW is recommending 20,700 limited black bear licenses, no change from last year (status quo).
- Similar to last year under the 2020-2024 BGSS, in 2022, ten bear DAUs will have OTC licenses available during archery, muzzleloader and concurrent rifle. All PLO seasons statewide are also OTC.
- The reduction in non-resident bear license fees implemented in 2019, coupled with the availability of OTC bear licenses in many DAUs, contributed to a continued annual increase in bear license sales in 2021 aimed at supporting DAU-specific management goals.



	DE	EER
	in	2022
# of D	AUs	# Hunt Codes
54		990

E	LK
in	2022
# of DAUs	# Hunt Codes
42	1,100

PRON	GHORN
in	2022
# of DAUs	# Hunt Codes
28	337

MC	OSE
in	2022
# of DAUs	# Hunt Codes
12	145

BLAC	K BEAR
in	2022
# of DAUs	# Hunt Codes
17	213

2022 BIG GAME LICENSE RECOMMENDATION SUMMARY BY REGION & SPECIES

April 21, 2022

						1								T															Inventor	ost-Hunt y & Objec			1897	YEARS 7 - 2022
		A	II Limited	l Licens	es		All Li	icenses		Femal	All Limit e & Eithe				All Lii Archery		s	М	All Liı uzzleload		ses	Post	Hunt Popu	lations		Population pjective Ra		Number of Animals		Ratio (Males		nales) erved**	1	
					ange			Cha	•			Cha	inge				ange			Cha	inge	2020	2021	2022				Classified in 2021						
Species	Region	2021	2022	#	%	2021	2022	#	<u>%</u>	2021	2022	#	<u>%</u>	2021	2022	#	%	2021	2022	#	<u>%</u>	Estimate	Estimate	Projection	Min	Max	Target		Min	Max	2021	3 Yr Avg	Region	Species
DEER																																		DEER
	NW	39,699	39,048	-651	-1.6	31,927	31,376	-551	-1.7	11,168	10,915	-253	-2.2	4,386	4,341	-45	-1.0	3,386	3,331	-55	-1.6	172,490	165,510	163,550	174,900	213,300	193,600	38,938	24	28	27	26.5	NW	
	SW	20,201	20,425	224	1.1	15,916	16,070	154	0.9	1,896	2,295	399	21.0	2,487	2,495	8	0.3	1,798	1,860	62	3.4	130,630	123,920	125,620	140,900	166,200	157,950	20,030	29	32	30	29.5	sw	
	NE	14,355	14,255	-100	-0.6	10,420	10,360	-60	-0.5	3,150	3,160	10	0.3	2,400	2,380	-20	-0.8	1,535	1,515	-20	-1.3	43,470	40,750	40,440	37,000	43,900	40,700	3,829	26	32	33	32.6	NE	
	NE Plains	11,100	11,055	-45	-0.4	8,920	8,905	-15	-0.1	5,625	5,630	5	0.0	1,415	1,395	-20	-1.4	765	755	-10	-1.3	19,800	18,880	18,560	17,300	20,200	19,700	7,259					NE Plain	s
	SE	7,701	7,826	125	1.6	5,831	5,881	50	8.0	823	750	-73	-8.8	1,185	1,230	45	3.7	685	715	30	4.3	39,550	45,200	47,540	52,600	61,000	56,500	3,681	31	35	32	31.6	SE	
	SE Plains	9,447	9,398	-49	-0.5	6,180	6,253	73	1.1	3,494	3,575	81	2.3	2,142	2,055	-87	-4.0	1,125	1,090	-35	-3.1	21,610	22,170	22,180	15,650	15,650	15,650	4,423					SE Plain	s
	TOTAL	102,503	102,007	-496	-0.4	79,194	78,845	-349	-0.4	26,156	26,325	169	0.6	14,015	13,896	-119	-0.8	9,294	9,266	-28	-0.3	427,540	416,430	417,890	438,350	520,250	484,100	78,160	27	31	29	29.1		_
ELK																																		ELK
	NW	74,551	72,503	-2,048	-2.7	65,755	64,097	-1,658	-2.5	56,370	55,112	-1,258	-2.2	2,952	2,652	-300	-10.1	5,844	5,754	-90	-1.5	129,010	134,990	134,150	102,270	129,670	116,670	55,016	21	27	22	21.6	NW	
	SW	26,880	28,220	1,340	4.9	17,650	17,835	185	1.0	10,065	10,240	175	1.7	6,420	7,540	1,120	17.4	2,810	2,845	35	1.2	119,380	124,410	128,240	110,200	129,700	123,200	38,269	16	22	18	18.2	SW	
	NE	12,372	12,247	-125	-1.0	9,007	8,882	-125	-1.3	4,732	4,607	-125	-2.6	1,870	1,870	0	0.0	1,495	1,495	0	0.0	14,840	17,300	16,680	12,200	14,400	13,600	6,834	34	39	19	18.6	NE	
	SE	10,059	10,083	24	0.2	7,776	7,775	-1	0.0	5,971	5,970	-1	0.0	833	833	0	0.0	1,450	1,475	25	1.7	30,360	32,220	32,780	27,450	31,900	30,750	8,095	31	37	28	27.6	SE	
	TOTAL	123,862	123,053	-809	-0.6	100,188	98,589	-1,599	-1.5	77,138	75,929	-1,209	-1.5	12,075	12,895	820	6.7	11,599	11,569	-30	-0.2	293,590	308,920	311,850	252,120	305,670	284,220	108,214	21	27	21	20.7	TOTAL	
PRONGHO	DRN																																PRO	ONGHORN
	NW	3,558	3,583	25	0.7	2,778	2,803	25	8.0	2,153	2,163	10	0.4	455	455	0	0.0	325	325	0	0.0	23,950	25,050	27,590	23,000	23,400	23,300	10,265	53	54	46	46.1	NW	
	SW	319	346	27	8.4	237	247	10	4.2	232	242	10	4.3	67	79	12	17.9	15	20	5	33.3	2,750	2,750	2,770	3,450	4,450	3,700	1,487	29	34	27	27.4	SW	
	NE	4,555	4,112	-443	-9.7	3,737	3,302	-435	-11.6	2,320	2,105	-215	-9.2	375	350	-25	-6.6	443	460	17	3.8	17,530	17,230	16,970	15,000	17,900	16,400	3,826	29	34	51	50.7	NE	
	SE	15,158	14,151	-1,007	-6.6	13,428	12,471	-957	-7.1	7,147	6,509	-638	-8.9	40	40	0	0.0	1,690	1,640	-50	-2.9	33,160	33,160	33,710	27,600	34,850	31,050	10,183	29	40	36	36.3	SE	
	TOTAL	23,590	22,192	-1,398	-5.9	20,180	18,823	-1,357	-6.7	11,852	11,019	-833	-7.0	937	924	-13	-1.3	2,473	2,445	-28	-1.1	77,390	78,180	81,040	69,050	80,600	74,450	25,761	39	43	42	42.3	TOTAL	
MOOSE																																		MOOSE
	NW	357	406	49	13.7					203	237	34	16.7									2,130	2,310	2,310	1,175	1,565	1,430						NW	
	SW	30	32	2	6.6					10	12	2	20.0									460	460	450	400	500	450						SW	
	NE	136	143	7	5.1					91	96	5	5.4									460	580	560	440	490	465						NE	
	SE	9	11	2	22.2					0	2	2	100.0									120	150	140	110	110	110						SE	
	TOTAL	532	592	60	11.2					304	347	43	14.1									3,160	3,510	3,460	2,125	2,665	2,455						TOTAL	
BEAR																_																		BEAR
	NW	12,198	12,197	-1	0.0	8,588	8,587	-1	0.0					2,560	2,560	0	0.0	1,050	1,050	0	0.0												NW	
	SW		5,917	0	0.0	4,119	4,119	0	0.0					1,329	1,329	0	0.0	469	469	0	0.0												SW	
	NE	1,365	1,365	0	0.0	940	940	0	0.0					280	280	0	0.0	145	145	0	0.0												NE	
	SE	1,235	,	0	0.0	835	835	0	0.0					285	285	0	0.0	115	115	0	0.0												SE	
	TOTAL	20,715	20,714	-1	0.0	14,482	14,481	-1	0.0	<u> </u>				4,454	4,454	0	0.0	1,779	1,779	0	0.0												TOTAL	
GR	RAND TOTAL	271,202	268,558	-2,644	-1.0	214,044	210,738	-3,306	-1.5	115,450	113,620	-1,830	-1.6	31,481	32,169	688	2.2	25,145	25,059	-86	-0.3	801,680	807,040	814,240				212,135				-	GRAND	TOTAL

^{*}For moose Antlerless and Either Sex licenses included for all manners of take

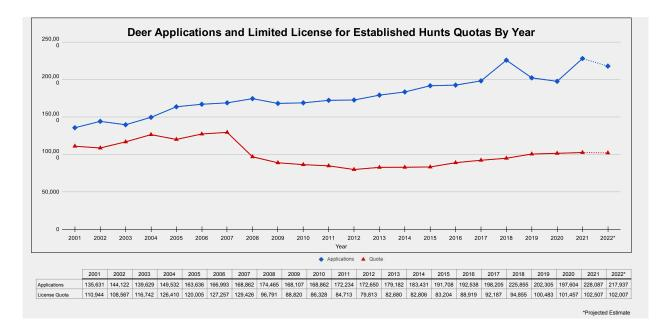
^{**}Pronghorn inventory is pre hunt

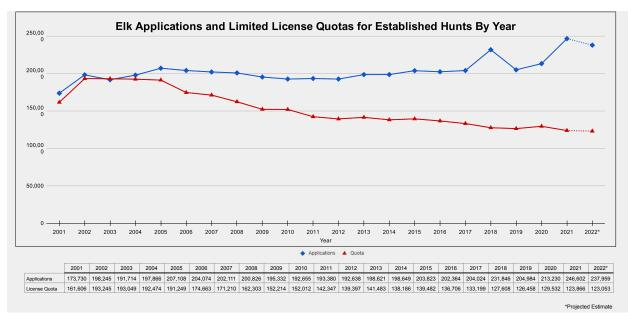
BIG GAME HISTORY BY SPECIES

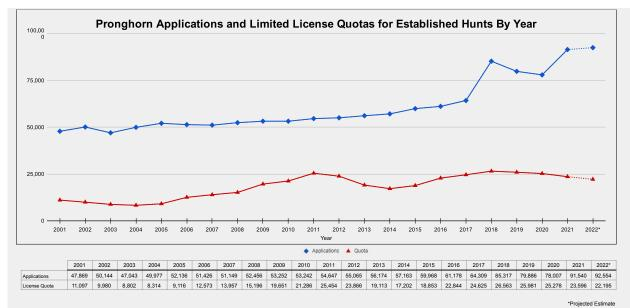
Established Hunts are Ranching for Wildlife and Auction & Raffle hunts or hunts approved annually by PWC.

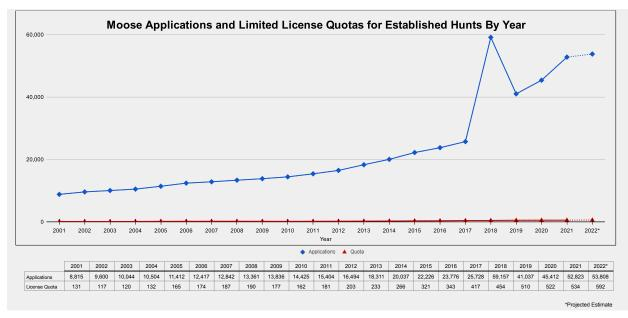
April 21, 2022

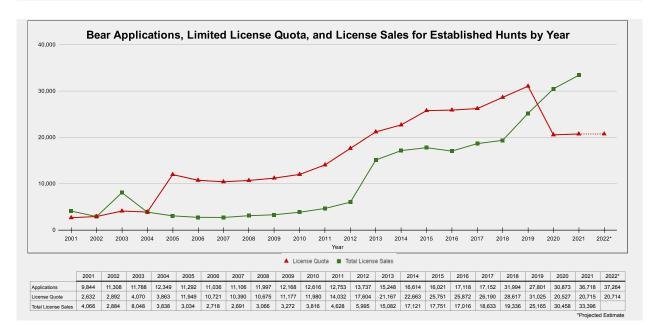












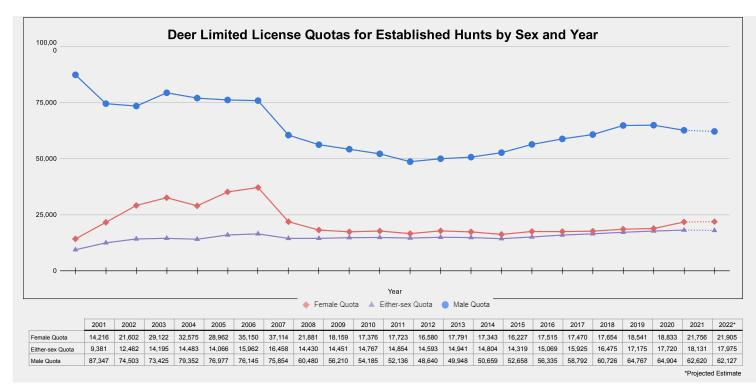
2022 Big Game License Recommendation Summary 042122

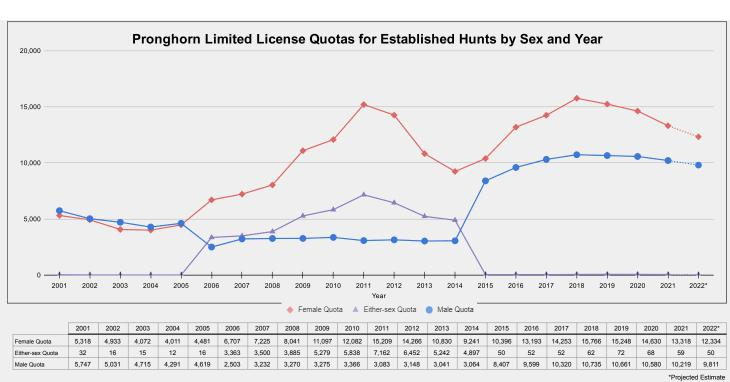
BIG GAME QUOTA HISTORY FOR ESTABLISHED HUNTS BY SPECIES

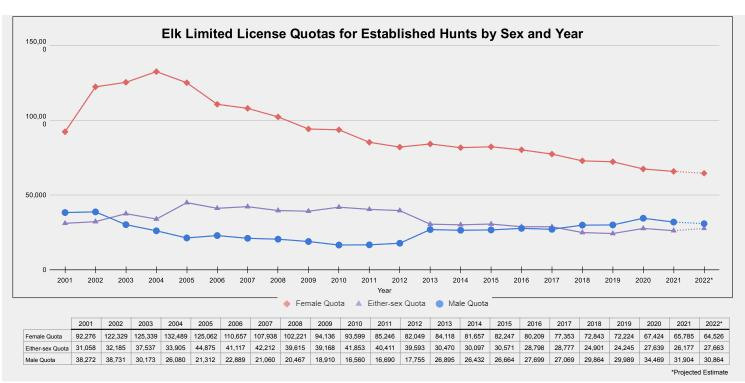
Established Hunts are Ranching for Wildlife and Auction & Raffle hunts or hunts approved annually by PWC.

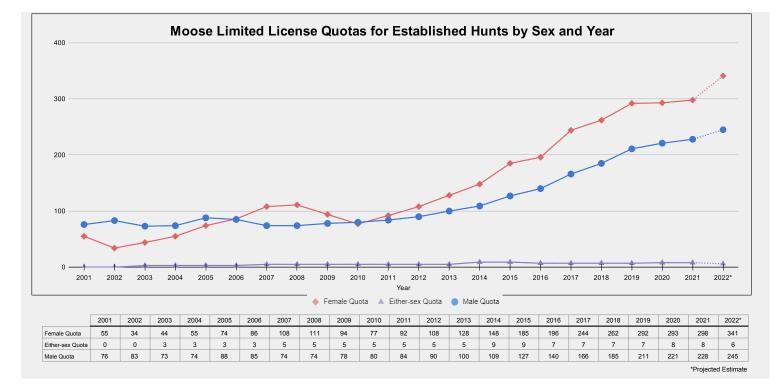
April 21, 2022











2022 BIG GAME LICENSE RECOMMENDATION DEFINITIONS

April 21, 2022



Add-on Black Bear License: Archery and muzzleloader unlimited OTC black bear licenses only available to purchase by hunters who have a deer or elk license for the same manner of take and GMU.

Age Ratio: Number of young-of-the-year per 100 females in a herd. Age ratios are observed during big game surveys and provide an estimate of the number of young that were born in summer and survived until the survey. Age ratios are a measure of herd productivity and are used in population modeling.

Antlered License: A deer, elk, or moose license that is valid for the take of any animal with an antler or antlers of at least five inches in length.

Antlerless License: A deer, elk, or moose license that is valid for the take of any animal without antlers or with antlers of less than five inches in length

Black Bear Age and Gender Composition: Metrics used as indicators of black bear population trajectory in relation to harvest levels. Harvested black bears are divided into 4 age-sex classes (adult male, adult female, subadult male, and subadult female).

% Adult Male in Harvest: The adult male segment of a population is the first to be reduced under increasing hunter pressure, therefore proportions of adult males (>5 yr old) in the harvest can indicate stability, increase or decrease in the population.

% Female in Harvest: As harvest levels increase and additional adult and sub-adult males are removed, the proportion of females of all ages in the harvest begins to increase. Therefore, proportions of females of all ages in the total harvest can indicate stability, increase or decrease in the population.

% Adult Females in Female Harvest: With increasing harvest, younger females are removed and older females (>5 yr old) become more common in the harvest. Thus, the proportion of adult females in the female harvest should rise with increasing harvest rates, indicating stability, increase or decrease in the population.

Classified Animals: During big game surveys, animals are categorized by age and sex. That is, animals are identified as adult males, adult females and young-of-the-year. These classifications are then used to calculate sex and age ratios.

Concurrent Rifle Season: Limited and unlimited black bear seasons that occur during the regular deer and elk rifle seasons. There are both regular concurrent and PLO concurrent black bear seasons.

Chronic Wasting Disease (CWD): A fatal neurological disease that attacks the brains of deer, elk and moose.

Data Analysis Unit (DAU): The geographic area that represents the year-round range of a specific big game herd/population. Each DAU is composed of one or more Game Management Units (GMUs). DAUs are used to monitor distinct herds/populations.

Either-sex License: A license that is valid for the take of either male or female animals.

Established Hunts: Ranching for Wildlife and Auction & Raffle hunts or hunts approved annually by PWC.

Game Management Unit (GMU): A defined geographic area that provides a practical framework where management goals can be refined and applied on a finer scale than a DAU, typically through hunting regulations. GMUs are used to monitor hunter distribution.

Leftover Draw: Deer and elk applicants unsuccessful in the primary draw have the first chance at the limited licenses that are remaining after the primary draw by selecting Leftover Draw on their application.

Limited Licenses: A set (limited) number of licenses are available for specific units and dates for each species, and are initially issued through an application and draw process

Manner of Take: Colorado hunting seasons are based on hunting methods (i.e., archery, muzzleloader and rifle/associated) permissible during each season.

Modeled Estimates: Mathematical models that integrate observed data (e.g., sex ratios, age ratios, population estimates, harvest estimates) are used to estimate the population size and demographic composition of each herd. Estimates derived from these models are referred to as modeled estimates.

Non-Established Hunts: Hunts and quota not specified in regulation and approved by PWC, or Ranching for Wildlife or Auction & Raffle hunts. Non-Established hunts include game damage, dispersal, youth and novice outreach, etc.

Over-the-Counter (OTC) Season: In contrast to limited seasons, licenses in OTC seasons are not available through the draw. They do not require buying/having a qualifying license, do not use preference points and may be purchased any time through the end of the season. Prior to 2020, the number of licenses available in OTC seasons were either unlimited or capped at a predetermined number. Starting in 2020, there are no longer OTC with caps seasons.

Plains Units: GMUs east of Interstate I-25 except unit 140.

Private Land Only (PLO) License: Licenses that are only valid on private land.

Population Estimate: The estimate of the number post-season (winter) animals in a herd. CPW estimates the size of each herd annually based on population models.

Population Objective: The target number of animals in a herd. Population objectives are expressed as ranges and are established in the Herd Management Plan (HMP) for each herd. License numbers and hunting strategies are designed to reach or maintain the population objective of each herd.

Post-hunt: The period after the hunting seasons. Most big game populations are surveyed post-hunt (in the winter), when they are concentrated at lower elevations in open terrain by snow, in order to estimate winter population levels and demographics.

Pre-hunt: The period before the hunting season. Many pronghorn surveys are conducted pre-hunt (in the summer) to estimate summer population levels and demographics.

Primary Draw: The first, main big game draw of the year for hunters applying for limited hunting licenses.

September Rifle Season: Limited rifle black bear seasons that occur during the month of September (before the regular deer and elk rifle seasons). The majority of black bear harvest occurs during these seasons and, therefore, they have the largest effect on black bear management.

Sex Ratio: Number of males per 100 females in a herd. Sex ratios are observed during big game surveys and used in population models. Sex ratio objectives are established for each herd in a Herd Management Plan. Hunting licensing numbers and strategies are established to achieve and maintain these objectives.

Unlimited Licenses: Licenses that are not restricted in number. They are not available through the draw.

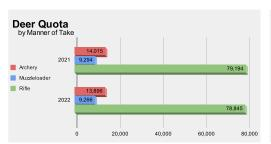
Weighted Average: An average that is calculated taking population size into account, so that larger populations contribute more to the average than smaller populations (i.e., populations influence the average in proportion to their size).

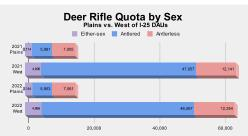
West of I-25 Units: GMUs west of Interstate I-25 and unit 140.

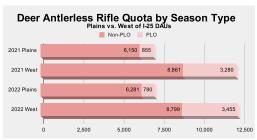
2022 DEER

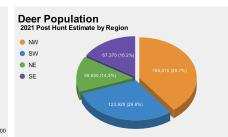
Colorado Parks and Wildlife April 21, 2022

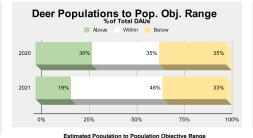


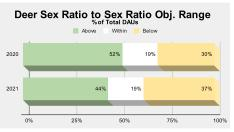












positive % change = increase in licenses negative % change = decrease in licenses

% of Total DAUs
 2020
 2021
 % Change

 30%
 19%
 -11%

 35%
 48%
 13%
 Above 30% Within 35%

% of Total DAUs
 2020
 2021
 % Change

 52%
 44%
 -7%

 19%
 19%
 0%
 Above 52% Within 19%

																		>	10%		Below	35%	33%	-2%		Below	30%	37% 7%		
	LIMITED ARCHERY SEASONS		LIMITED ZLELOADER	٦					LIMITED RII	FLE SEASC	NS*								G DISEASE	POPULA	TION OBJECTI	VE RANGE		ED POST-H PULATIONS		POST-HUNT SEX RAT	10 N	MODELED POST		
	SEASONS		SEASONS		ALL LIMITE	D RIFLE	EITHER-SE	EX LICENSES	ANTLERE	D LICENSE	S ANTLE	RLESS LICE	NSES PL	O ANTLER	LESS RIFLE	- 1		CWD) TEST					FUI	PULATIONS		OBJECTIVE RANGE	-	SEX RATIO	J.S	Number of
	2021-2 2021 2022 PERCE			1-2022 RCENT	2021 203	2021-2022 022 PERCENT	2021	2021-2022 2022 PERCENT	2021	2021-2 2022 PERC	022 ENT 202		021-2022 ERCENT	2021 2	2021-2022 2022 PERCENT			Adult Bucks Te Sample Prev	alence Confidenc	2021 Relative to			2020	2021	Rela	21 ive to Ratio		2020 2021	2022	Animals Classified
•	LICENSES LICENSES CHAP	NGE LICENSES	LICENSES CH	HANGE LICE			LICENSES LIC	ENSES CHANGE			NGE LICENSE	S LICENSES	CHANGE LIC	ENSES LICEN	SES CHANGE	DAU	(s)				Minimum Maximu		+	ESTIMATE PRO	OJECTION Obj.	Range Minimum Maximum	Target ES		PROJECTION	
W 01 1, 2, 201	16 16	0 16	16	0		106 0	0	0 (106	106	0	0 0	0	0	0 0	01	2020-21	93	1.8-12.1	Below	13,500 13,5		-,	1,380	.,=	ove 15 15	15	41 25	20	821
W 02 3, 4, 5, 14, 214, 301, 441	605 605 155 170	0 175		40.5		580 -0.4	2,007	2,024 0.8	2,891	2,848	-1.4 1,71	2 1,708	-0.2	0	0 0	02			8% 16.5-20.5	Above		800 37,80		38,860		ove 22 22	22	22 27	28	12,152
W 03 6, 16, 17, 161, 171 E 04 7, 8, 9, 19, 191	155 170 1,000 1,000	9.6 95		10.5		624 15.7 290 0	0	0 (2,420	624 2,420	15.7	0 0	0	100	100 0	03		293 416	9% 6.2-13.1 6% 4.1-9	Within		600 5,40 000 14,00		5,750 13,970		ove 30 40 thin 25 30	40	55 45 27 28	44	444 1,131
, -, -,,		0 90		0		940 0	350	350 0			0 86		0	100	0 0	05				Within		000 14,00		2.980			20	41 38	30	718
05 87, 88, 89, 90, 95 06 10	100 100 5 5	0 90	90	0	, ,.	52 0	350	350 (730	730 52	0 86	0 860	0	0	0 0	05	2018-19		1% 25.9-35.9 4% 0.1-21.9	Below		000 7,00		2,980 960		ove 30 35 ove 20 20	35	41 38 50 45	35	317
7 06 10 7 07 11, 12, 13, 22, 23, 24, 131, 211, 231	525 525	0 350	350	0		899 -3	1,677	1,680 0.1	3,825	3,825	0 1,61	5 1,394	12.6	0	0 0	00	2020		5% 13.1-17.8	Within	25,000 7,0			32,280		thin 18 25	20	29 24	43	13,364
08 15, 35, 36, 45	385 385	0 450		0	3,040 3,0		1,077	125 (2,575	2,575	0 1,01		-13.0	0	0 0	07	2017		4% 2.3-5.7	Above		000 30,00		14 460		low 26 30	28	29 24	26	2,850
09 18, 27, 28, 37, 181, 371	1,125 1,015	-9.7 1,100		-5.9	6,605 6,1		340	305 -102	3,940	3,550	-9.8 2,32		0	0	0 0	00			3% 2.3-4.9	Within		000 12,50		13,990		ove 30 35	30	38 35	34	592
10 20	300 300	0 120		0.0		085 1.4	0.0	0 0	1,475	1,505	2 58		0	550	550 0	10	2017		2% 7.9-17.1	Within		000 9,00		8,410		ove 25 30	25	42 45	45	898
11 21, 30	135 135	0 25		0		570 0	0	0 0	550	550	0 3	0 20	0	0	0 0	11	2020		3% 1-5.7	Below		000 11,00		8,660		thin 30 35	33	30 33	22	1.745
12 41, 42, 421	450 500	11.1 260		0		700 0	0	0 0	1.680	1 680	0 3	0 20	0	0	0 0	12	2018		1% 0.6-2.9	Below		000 20,00		16,550		low 25 30	28	20 23	25	2,278
13 43, 47, 471	225 225	0 220		0		810 0	50	50 (720	720	0 4	0 40	0	0	0 0	13	2020		0% 0-3	Below		500 8,00		5,930		low 30 35	33	29 27	27	880
14 44	65 65	0 70		0		190 0	20	20 (120	120	0 5	0 50	0	0	0 0	14	2020-21		0% 0-5.7	Within		500 2,50		2,190		thin 35 45	40	38 36	38	564
15 48, 56, 481, 561	200 200	0 110		0		670 0	0	0 (560	560	0 1	10 110	0	90	90 0	15	2020		0-3.8	Below		700 7,00		3.600		low 30 35	30	18 24	22	157
16 49, 57, 58, 581	330 330	0 175		0		490 0	0	0 0	1,350	1,350	0 14		0		100 0	16	2020		0% 0-1.2	Below	16,000 20,0			13,540		low 30 35	30	22 26	25	1,299
17 39, 46, 51, 391, 461	530 530	0 275		0	, ,	020 0.4	0	0 0	1,430	1,430	0 58		1.7	475	485 2.1	17	2019	277	5% 3.1-8.8	Within	.,	300 7,90		7,640		ove 20 30	25	32 32	32	749
18 40	80 80	0 35		0		321 0	0	0 0	321	321	0	0 0	0	0	0 0	18	2020		0% 0-4.5	Below		500 7,50		3,900		low 30 35	32	35 27	21	702
19 61, 62	240 250	4.1 95	5 120	26.3		270 0	100	100 0	1,150	1,150	0 2	10 20	0	20	20 0	19	2017		4% 1.9-7	Below		000 36,00		10,520		low 34 36	34	31 30	31	1,373
20 53,63	100 100	0 45	5 45	0	645 6	645 0	0	0 0	555	555	0 9	10 90	0	90	90 0	20	2020	191	0% 0-1.9	Within	7,500 9,5	500 9,50	0 7,840	7,850	8,360 W	thin 33 38	35	37 38	41	1,772
21 54	55 55	0 50	50	0	475 5	520 9.4	0	0 0	475	445	-6.3	0 75	100	0	0 0	21	2020	82	0% 0-4.4	Within	5,000 5,5	500 5,50	0 5,710	5,260	5,870 A	ove 35 40	38	47 48	48	1,443
22 55, 551	110 110	0 100	100	0	990 1,0	030 4	0	0 0	605	605	0 38	5 425	10.3	0	0 0	22	2020	141	0% 0-2.6	Above	5,000 5,5	500 5,50	0 6,380	6,220	6,290 A	ove 35 40	38	42 46	44	2,984
23 60	45 45	0 10) 10	0	205 2	205 0	0	0 0	195	195	0 1	0 10	0	10	10 0	23	2020	15 2	7% 7.8-55.1	Below	2,500 3,0	000 2,50	0 1,500	1,440	1,450 A	ove 25 30	30	40 34	35	39
24 70, 71, 711	285 245	-14 165	140	-15.1	2,170 1,8	865 -14	0	0 0	2,150	1,835	14.6 2	0 30	50	20	30 50	24	2020	424	3% 1.6-5.2	Below	15,000 19,0	000 17,00	0 14,890	14,950	15,110 B	low 23 28	25	24 21	24	1,644
25 66, 67	130 130	0 125	125	0	875 8	810 -7.4	0	0 0	590	500	15.2 28	5 310	8.7	0	0 0	25	2020	186	0% 0-2	Above	5,400 5,9	900 5,90	0 7,450	6,210	6,330 A	ove 35 40	38	43 41	41	3,065
26 68, 681, 682	115 115	0 115	5 115	0	555 5	555 0	0	0 0	555	555	0	0 0	0	0	0 0	26	2020	130	0% 0-2.8	Below	5,500 6,5	500 6,00	5,890	5,430	5,710 W	thin 26 29	28	31 28	28	884
27 29, 38	350 350	0 180	180	0	2,390 2,3	390 0	200	200 0	1,390	1,390	0 80	008 00	0	375	375 0	27	2019	141 2	1% 14.2-28.2	Within	6,000 7,5	500 7,00	0 8,780	7,150	7,200 A	ove 25 30	27	52 53	51	699
28 122, 125, 126, 127, 130, 132, 137, 138, 139, 146	545 605	11 135	160	18.5	1,415 1,7	785 26.1	290	355 22.4	625	785	25.6 50	0 645	29	0	25 100	28	2019	266	9% 5.6-12.7	Above	3,600 3,6	600 3,60	6,260	6,310	6,060 B	low 43 43	43	37 33	28	3,018
29 72, 73	125 145	16 105	120	14.2	975 1,2	250 28.2	0	0 0	915	1,070	16.9	0 180	200	60	180 200	29	2020	175	2% 0.6-5.7	Above	5,500 7,0	000 7,00	7,650	8,500	7,400 A	ove 23 28	25	28 30	21	534
30 75, 77, 78, 751, 771	525 525	0 425		5.8	3,135 3,2		0	0 0	2,810	2,810	0 32	5 425	30.7	255	285 11.7	30	2020		0% 0-1	Within		000 25,00		24,350		thin 26 30	28	28 29	33	1,458
31 83		42.8	3 10	25		70 -55.1	0	0 (125	70	-44 3	1 0	-100	0	0 0	31	2020		0% 0-12.8	Within		500 2,25	-	2,220		ove 35 40	35	45 46	50	944
32 85, 140, 851	190 190	0 60		0		056 0	0	0 (923	923	0 13		0		125 0	32	2019		0% 0-2.6	Within		800 10,00		10,420		ove 25 29	27	37 39	37	721
33 143, 144, 145	90 0	-100 60		-100	355	0 -100	55	0 -100	190	0	-100 11		-100	25	0 -100	33	2019-20		0% 0-2.7	Below		350 2,35		1,780	1,000	ove 33 33	33	35 36	48	469
34 69, 84, 86, 691, 861	290 335	15.5 250		12		030 2.7	0	0 0	1,700	1,825	7.3 27	5 205	-25.4	200	130 -35	34	2019		0-0.9	Below		500 17,00		13,080		ove 20 25	23	23 32	32	1,270
35 80, 81	250 250	0 200		0		650 0	0	0 (650	650	7.0	0 0	0	0	0 0	35	2020		0-2.5	Within		500 6,00		6,340		ove 23 25	25	29 29	30	1,344
36 76, 79, 791	35 35	0 45		0		330 -5.7	0	0 (275	255	-7.2	5 /5	0	75	75 0	36	2020		0-4.8	Within		800 2,50		2,570		thin 23 28	26	29 26	25	485
37 82	50 50	0 60 -9 135		14.0		365 2.8 575 -14.8	0	0 0	355	365 455	2.8 -18 12	0 0	0	0	0 0	37	2020		0-7.5	Within		000 2,80 100 2.80		2,530		ove 25 29 low 25 30	28	32 31	30	288
38 50, 500, 501 40 64, 65	220 200 140 165	-9 135 17.8 60		-14.8		930 -7.4	50	50 (955	455 880	-10 12 -7.8	n n	0	0	0 0	40	2020 2017		1% 0-3.8 1% 0.4-3.8	Above Below		100 2,80 500 8,50		3,590 6.170		low 25 30 low 25 30	28	31 24 25 25	2/	352 731
41 31, 32	135 135	0 100		41.0		575 9.5	0	0 (525	575	0.5	0 0	0	0	0 0	41			5% 3.3-9.8	Below		500 7,50		4 480		low 25 30	27	25 25	29	951
41 31, 32	150 150	0 100		٥		210 0	0	0 (970	970	0 24	0 240	0	240	240 0	42	2020-21	234	0% 5.3-9.8 0% 6.4-14.6	Below		400 7,50 400 8,40		6,390	7	low 25 30 low 30 35	32	27 24	20	438
43 25, 26, 34	210 210	0 240		0		919 -0.6	147	147 (1,575	1,575	0 21		-6.1	0	0 0	42	2017		4% 9.1-20.7	Within		400 6,40 000 5,50		5,460		low 28 32	30	25 17	17	634
43 25, 26, 34 44 91 92 94 96 951	415 405	-2.4 235		0	1,932 1,9		147	0 (800	795	-0.6 1.18		3.8		575 -5.7		2018-19		1% 16.8-25.6	Within		000 5,50		3,840		ove 30 35	35	42 37	33	3 256
45 128, 129, 133, 134, 135, 136, 141, 142, 147		14.9 95		0	,	858 7.2	89	109 22.4	376	398	5.8 33	.,	4.7	0	0 -0	45	2019-20		1% 0-3.8	Below	.,	400 3,40	,	3,140	.,	low 70 70	70	22 21	24	3,230
46 107, 112, 113, 114, 115, 120, 121	300 300	0 215		0	1,295 1,2		300	300 (530	530	0 46			0	0 0	46	2019		8% 13.4-24.4	Above		500 2,50		5,010	-	low 50 50	50	42 38	37	95
47 103, 109, 116, 117	375 375	0 380		0		540 0	320	320	570	570	0 65		0	100	100 0	47	2019		6% 19.6-33.3	Above		000 2,00		3,350		low 40 40	40	43 32	28	569
48 110, 111, 118, 119, 123, 124	450 450	0 240		0		775 0	110	110	395	395	0 27		0	0	0 0	48	2019-20		5% 2.8-9.9	Above		800 1,80		2,590		low 45 45	45	20 11	14	272
49 104, 105, 106	650 650	0 160		6.2	2,115 2,1		100	100	795	825	3.7 1,22		0	0	0 0	49			0% 7.1-14.6	Within		500 6,00		5.780		ove 30 35	33	44 39	35	873
50 59, 511, 512, 591	175 175	0 90		0		635 -0.7	0	0 0	475	473	-0.4 16		-1.8	80	80 0	50	2019-20	316	5% 2.9-8.1	Within		000 4,50		4,580		thin 35 40	37.5	34 36	35	234
51 52, 411, 521	110 130	18.1 60		33.3		780 26.2	30	15 -50	1.005		30.8 37		20		450 20	51	2020-21	381	7% 4.9-10.4	Within		000 10,00		9.110		ove 25 30	27	36 37	36	645
52 74, 741		18.1 130		-19.2		560 -19.4	0	0 0	655	,	20.6	0 40	0	40	40 0	52	2020		0% 0-3.8	Within	-,	000 6,00		4,260		low 25 30	30	25 19	35	397
53 444	120 120	0 85		0		600 0	150	150 0	370	370	0 8	0 80	0	0	0 0	53	2020-21		1% 0-2.9	Within		000 5,00		4,260		low 32 40	36	33 29	28	206
54 93, 97, 98, 99, 100	150 150	0 170	170	0		985 0.2	300	300 0	645	650	0.7 1,03	5 1,035	0	0	0 0	54			2% 17.6-27.4	Within		000 4,00		3,900		ove 30 35	35	37 40	35	
55 101, 102	100 90	-10 110	90	-18.1	905 8	815 -9.9	200	200	325	275	15.3 38	0 340	-10.5	120	80 -33.3	55			0% 23.6-37.7	Within	2,300 2,7	700 2,70	0 2,710	2,390	2,480 W	thin 35 40	35	41 36	36	1,209
TOTAL	14,015 13,896	-0.8 9,294	9,266	-0.3	79,194 78,8	845 -0.4	7,010	7.010 (53.038	52,520	-0.9 19.14	6 19,315	0.8	4,135 4	,235 2.4			14,285			438,350 520,2	250 484,10	0 427,540	416,430	417.890	27 31	29	31 30	30	78,160

Plains DAUs

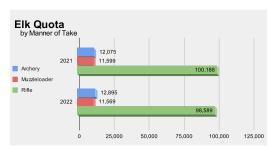
2021-2022 2021-2 2021-2022 2021 2022 PERCENT LICENSES LICENSES CHANGE PLO ANTLERLESS RIFLE LIMITED ARCHERY SEASONS LIMITED RIFLE SEASONS*

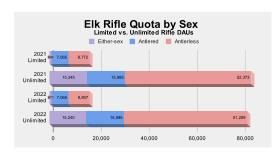
andatory string Year (s) Sample Size Prevalence Confidence Interval (%) Prevalence Interval (%) Pop. Obj. Range 2020 2021 2022 ESTIMATE ESTIMATE PROJECTION POST-HUNT SEX RATIO OBJECTIVE RANGE MODELED POST-HUN POPULATIONS OPULATION OBJECTIVE RANGE

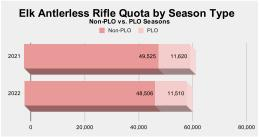
2022 ELK

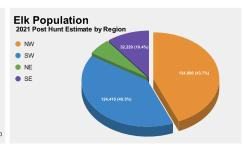
Colorado Parks and Wildlife April 21, 2022

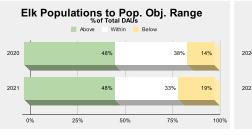


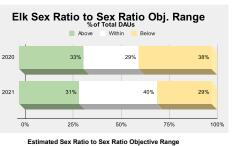












positive % change = increase in licenses

Estimated F	opulation	to Popula	tion Objective	e Range
	%	of Total DA	AUs	
	2020	2021	% Change	
Above	48%	48%	0%	
Within	38%	33%	-5%	
Below	14%	19%	5%	

	2020	2021	% Change
Above	33%	31%	-2%
Within	29%	40%	12%
Below	38%	29%	-10%

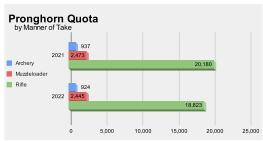
							Below	14% 19% 5%	Below 38% 29% -10%
	LIMITED ARCHERY	LIMITED MUZZLELOADER		LIMITED RIFLE SEASONS*	POPUL	ATION OBJECTIVE	MODELED POST-HUNT	POST-HUNT SEX RATIO	MODELED POST-HUNT
	SEASONS	SEASONS	ALL LIMITED RIFLE EITHER-SEX LICENSES	S ANTLERED LICENSES ANTLERLESS LICENSES PLO ANTLERLESS RIF		RANGE	POPULATIONS	OBJECTIVE RANGE	SEX RATIOS
	2021-2022	2 2021-2022	2 2021-2022 2021-202	022 2021-2022 2021-2022 2021-	2021			2021	Number of
egion DAU Units Involved	2021 2022 PERCENT	7 2021 2022 PERCENT	T 2021 2022 PERCENT 2021 2022 PERCEN		NT Pop. Obj.	Minimum Maximum Target	2020 2021 2022	Relative to Sex Ratio Obj. Range Minimum Maximum Target	2020 2021 2022 Classified in 2021 DAU Region
W 01 2.201	20 20	0 30 30 0	0 355 355 0 60 60 60	0 0 0 0 295 295 0 0 0	0 01 Within	700 1,700 1,200	1,210 1,500 1,660	Below 40 40 40	0 27 37 42 3,178 01 NW
02 3, 301, 4, 441, 5, 14, 214	500 500	0 620 620 0	0 10,583 10,204 -3.5 3,339 3,364 0	0.7 335 335 0 6,909 6,505 -5.8 850 850	0 02 Above	15,000 18,000 15,000		Within 20 25 22	2 24 25 28 9,629 02 NW
03 6, 16, 161, 17, 171	0 0	0 550 550 0	0 6,505 6,358 -2.2 1,271 1,264 -0		1.1 03 Above	4,000 4,500 4,500	6,020 4,720 3,740	Within 20 23 23	
04 7, 8, 9, 19, 191	1,110 1,110	0 750 750 0	0 4,400 4,400 0 0 0	0 2,935 2,935 0 1,465 1,465 0 595 605	1.6 04 Above	3,600 4,200 4,200	4,430 6,440 6,170	Within 30 35 33	3 31 31 28 2,221 04 NE
05 53.54.63	200 200	0 250 250 0	0 1,600 1,600 0 150 150	0 595 595 0 855 855 0 360 360	0 05 Within	7,800 8,800 8,800	8,530 8,480 8,620	Below 23 28 25	5 18 20 18 3,899 05 SW
06 11, 12, 13, 23, 24, 25, 26, 33, 34, 131, 211, 23			0 21,041 20,979 -0.2 1,149 1,168 1	1.6 6,330 6,330 0 13,562 13,481 -0.5 1,910 1,910		32,000 39,000 39,000		Below 22 27 22	2 26 13 12 18,242 06 NW
07 15, 27	0 0	0 450 425 -5.5		0 0 0 0 2,890 2,665 -7.7 425 425	0 07 Within	4,000 5,000 5,000	5,080 4,870 5,100	Above 24 28 28	8 29 35 38 1,135 07 NW
08 18 181	0 0								4 47 42 45 1,549 08 NW
08 18, 181	125 125	0 565 565 0 0 40 40 0				3,600 4,300 4,000		Above 21 26 24 Above 40 45 45	4 47 42 45 1,549 08 NW 5 43 48 50 15 09 NE
	125 125					2,200 2,600 2,400	, , , , , ,		
10 21, 22, 30, 31, 32		0 325 325 0			0 10 Above	7,000 9,000 8,000			
11 82	0 0	0 105 125 19	9 840 925 10.1 375 400 6	6.6 0 0 0 465 525 12.9 0 0	0 11 Above	3,000 4,000 3,500	5,280 5,780 5,620	Above 17 23 23	3 35 35 32 2,309 11 SW
12 35, 36	0 0	0 285 285 0	0 855 855 0 295 295	0 0 0 0 560 560 0 140 140	0 12 Within	3,000 4,600 3,800	3,710 4,090 4,460	Below 22 44 33	3 21 21 24 980 12 NW
13 28, 37, 371	0 0	0 605 540 -10.7	.7 4,645 4,085 -12 1,875 1,685 -10		0.6 13 Below	4,700 5,500 5,000	4,740 4,120 4,070		4 47 40 43 1,559 13 NW
14 41, 411, 42, 421, 52, 521	0 0	0 875 875 0	0 4,895 4,895 0 350 350	0 1,200 1,200 0 3,345 3,345 0 1,000 1,000	0 14 Below	15,000 19,000 15,000	15,400 14,340 11,600	Above 20 25 22	2 27 28 10 5,329 14 NW
15 43,471	0 0	0 215 215 0	0 1,400 1,400 0 335 335	0 0 0 0 1,065 1,065 0 135 110	8.5 15 Within	3,600 5,400 4,500	4,960 4,440 4,600		2 28 23 24 880 15 NW
16 44, 444, 45, 47	700 700	0 210 210 0	0 270 285 5.5 0 0	0 260 260 0 10 25 150 0 0	0 16 Within	5,500 8,500 7,000			4 18 20 22 1,326 16 NW
17 48, 481, 56, 561	370 370	0 250 250 0	0 1,060 1,060 0 0 0	0 535 535 0 525 525 0 60 60	0 17 Below	3,150 3,850 3,500	2,820 3,070 2,910	Below 30 35 30	0 22 22 20 796 17 SE
18 50, 500, 501	240 240	0 250 250 0	0 1,380 1,380 0 0 0	0 470 470 0 910 910 0 80 80	0 18 Within	2,000 2,400 2,200	2,020 2,260 2,230	Within 35 40 35	5 35 37 40 3,186 18 NE
19 40	65 65	0 45 45 0	0 399 399 0 129 129	0 0 0 0 270 270 0 100 100	0 19 Above	2,800 3,800 3,300	3,430 3,910 3,480	Below 30 35 32	2 26 25 18 1,198 19 NW
20 61, 62	90 90	0 280 280 0	0 1,980 1,980 0 280 280	0 595 595 0 1,105 1,105 0 220 220	0 20 Above	8,500 9,500 9,500			0 21 22 21 3,819 20 SW
21 10	15 15	0 10 10 0	0 671 671 0 36 36	0 0 0 0 635 635 0 150 150	0 21 Above	1,200 1,200 1,200	1,480 1,480 1,460	Within 40 40 40	0 69 40 74 1,760 21 NW
22 49, 57, 58	350 350	0 330 330 0	0 1,670 1,670 0 0 0	0 540 540 0 1,130 1,130 0 250 250	0 22 Above	3,150 3,500 3,300	3,750 3,850 3,770	Below 35 40 35	5 32 30 32 1,559 22 SE
23 511, 512, 581, 59, 591	0 0	0 220 220 0	0 1,220 1,220 0 0 0	0 455 455 0 765 765 0 370 370	0 23 Above	2,700 3,300 3,000	3,500 4,510 4,110	Within 15 25 20	0 20 23 26 404 23 SE
24 70, 71, 711, 72, 73	2,225 1,750 -21.	3 485 485 0	0 1,685 1,675 -0.5 200 200	0 920 920 0 565 555 -1.7 205 195	4.8 24 Below	21,000 24,000 22,500	19,980 19,550 20,050	Within 12 20 16	6 17 17 17 5,113 24 SW
25 66, 67	250 250	0 150 150 0	0 2,065 2,065 0 0 0	0 1,095 1,095 0 970 970 0 0 0	0 25 Within	6,000 7,000 7,000	5,990 6,570 6,610	Within 23 28 23	3 22 24 27 3,420 25 SW
26 68, 681	0 0	0 95 95 0	0 575 635 10.4 0 0	0 505 505 0 70 130 85.7 10 10	0 26 Above	4,000 4,800 4,500		Within 18 22 20	0 21 21 22 1,710 26 SW
27 86, 691, 861	0 0	0 195 195 0	0 815 815 0 315 315	0 0 0 0 500 500 0 300 300	0 27 Above	1,800 2,200 2,100	2,640 2,340 2,310	Within 18 30 21	1 20 19 18 939 27 SE
28 69, 84	105 105	0 80 80 0	0 559 659 17.8 37 37	0 225 225 0 297 397 33.6 125 200	60 28 Below	2,400 2,800 2,600	2,370 2,290 2,450	Within 35 40 37	7 36 37 35 1,051 28 SE
30 74, 741	690 600 -1	3 195 195 0	0 520 445 -14.4 0 0	0 415 340 -18 105 105 0 45 45	0 30 Below	7,500 9,000 8,300	5,120 6,140 6,690	Within 15 25 20	0 13 15 18 720 30 SW
31 75, 751, 77, 771, 78	2,280 1,965 -13.	8 415 415 0	0 1,630 1,715 5.2 0 0	0 1,310 1,415 8 320 300 -6.2 75 55	6.6 31 Below	25,000 28,000 26,500	22,050 23,670 24,670	Within 12 20 16	6 13 14 15 4,790 31 SW
32 80, 81	0 2,000 10	0 165 165 0	0 830 830 0 0 0	0 490 490 0 340 340 0 40 40	0 32 Within	11,500 13,000 12,000	11,870 12,860 13,150	Below 18 21 20	0 17 17 16 4,416 32 SW
33 83, 85, 851, 140	8 8	0 330 355 7.5	.5 2,152 2,051 -4.6 1,375 1,348 -1	-1.9 20 20 0 757 683 -9.7 365 365	0 33 Within	14,000 16,000 16,000	14,080 14,890 15,820	Below 35 40 37	7 23 33 33 3,346 33 SE
34 76, 79	160 160	0 125 140 12	2 1,620 1,660 2.4 0 0	0 665 645 -3 955 1,015 6.2 0 0	0 34 Within	6,000 8,000 7,000	6,990 7,330 7,800	Above 20 25 25	5 29 30 31 2,391 34 SW
35 64, 65	0 0	0 230 230 0	0 1,955 1,955 0 690 765 10	10.8 0 0 0 1,265 1,190 -5.9 425 425	0 35 Within	6,000 9,000 9,000	7,340 7,400 7,390	Within 20 25 20	0 22 23 20 2,095 35 SW
38 29, 38	30 30	0 90 90 0	0 465 465 0 0 0	0 50 50 0 415 415 0 100 100	0 38 Above	1,000 1,400 1,200	1,410 1,550 1,490	Below 35 40 35	5 31 29 28 1,109 38 NE
39 39, 46, 391, 461	240 240	0 240 240 0	0 760 760 0 0 0	0 375 375 0 385 385 0 255 255	0 39 Within	2,200 2,600 2,400	2,210 2,420 2,260	Within 30 40 35	5 39 37 37 303 39 NE
40 60	0 0	0 30 30 0	0 235 235 0 70 70	0 45 45 0 120 120 0 80 80	0 40 Above	900 1,100 1,100	3,990 2,580 2,590	Above 25 30 30	0 49 31 31 733 40 SW
43 55, 551	525 525	0 275 275 0	0 965 965 0 0 0	0 250 250 0 715 715 0 0 0	0 43 Above	3,000 3,500 3,500	5,720 6,550 7,340	Above 25 25 25	5 20 26 28 2,854 43 SW
47 1	2 2	0 9 9 0	0 111 111 0 11 11	0 0 0 0 100 100 0 10 10	0 47 Above	170 170 170	200 200 250	Above 30 30 30	0 33 33 34 1,335 47 NW
51 51, 104, 105, 106, 110, 111	125 125	0 125 125 0	0 937 937 0 26 26	0 255 255 0 656 656 0 500 500	0 51 Above	1,200 1,200 1,200	2,320 2,520 2,570	Below 40 40 40	0 21 24 22 51 NE
53 133, 134, 135, 141, 142	0 0	0 20 20 0	0 100 100 0 0 0	0 30 30 0 70 70 0 0	0 53 Above	250 250 250	1,200 1,270 1,410	Below 40 40 40	0 21 27 29 53 SE
55 682, 791	0 0	0 10 10 0	0 1,150 1,150 0 0 0	0 700 700 0 450 450 0 450 450	0 55 Above	0 0 0	150 150 0	Above 0 0 0	0 18 16 55 SW
99 eastern plains units not in a DAU	0 0	0 25 25 0	0 200 200 0 0 0	0 0 0 0 200 200 0 0	0 99			_	99 SE
STATEWIDE TOTA	ALS 12,075 12,895 6.	7 11,599 11,569 -0.2	.2 100,188 98,589 -1.5 15,993 15,913 -0	-0.5 23,050 22,660 -1.6 61,145 60,016 -1.8 11,620 11,510	0.9	252,120 305,670 284,220	293,590 308,920 311,850	21 27 23	3 24 23 21 108,214
h OTC Bull Rifle Licenses		•	* Rifle license numbers include regular rifle, Ranching for Wildlife, Pl						DAUs with OTC Bull Rifle Licenses
DAII Unite Involved					- DAIL		Т	0004	DAU Region
DAU Units Involved	2021-2022 2021 2022 PERCENT		2 2021-2022 2021-202 T 2021 2022 PERCENT 2021 2022 PERCEN	022 2021-2022 2021-2022 2021-2022 2021- NT 2021 2022 PERCENT 2021 2022 PERCENT 2021 2022 PERC	IT INGIBILIYE TO		2020 2021 2022	2021 Relative to	DAU Region Number of
		E LICENSES LICENSES CHANGE	E LICENSES LICENSES CHANGE LICENSES LICENSES CHANG	IGE LICENSES LICENSES CHANGE LICENSES LICENSES CHANGE LICENSES LICENSES CHA		Minimum Maximum Target		Sex Ratio Dbj. Range Minimum Maximum Target	
		LIMITED	ALL LIMITED RIFLEEITHER-SEX LICENSES	S ANTLERED LICENSES ANTLERLESS LICENSES PLO ANTLERLESS RIF	F				Classified
	LIMITED ARCHERY	MUZZLELOADER	ALL LIMITED KILL CHILLIAGE X EIGENGES		POPUL	LATION OBJECTIVE	MODELED POST-HUNT	POST-HUNT SEX RATIO	MODELED POST-HUNT
	SEASONS	SEASONS		LIMITED RIFLE SEASONS*		RANGE	POPULATIONS	OBJECTIVE RANGE	SEX RATIOS
		SEASUNS							

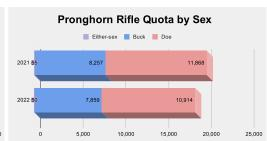
2 T SE	Rel	2021 lative to op. Obj. Range	Minimum	Maximum	Target	2020 ESTIMATE	2021 ESTIMATE	2022 PROJECTION	2021 Relative to Sex Ratio Obj. Range	Minimum	Maximum	Target	2020 ESTIMATE	2021 ESTIMATE	2022 PROJECTION	Number of Animals Classified	DAU	Region
		POPU	JLATION RAN		TIVE		LED POS				SEX RAT			LED POS SEX RATI		in 2021		

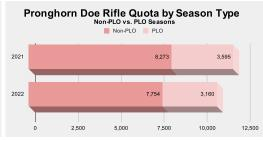
2022 PRONGHORN

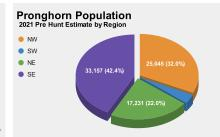
Colorado Parks and Wildlife April 21, 2022

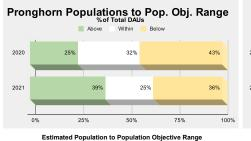


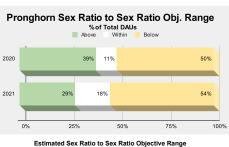












Plains DAUs

positive % change = increase in licenses negative % change = decrease in licenses

% of Total I	- A
/0 OI 10tai i	DAUS
20 2021	% Change
% 39%	14%
% 25%	-7%
% 36%	-7%
	% 39% % 25%

	% (of Total D	AUs
	2020	2021	% Change
Above	39%	29%	-11%
Within	11%	18%	7%
Below	50%	54%	4%

	LIMITED ARCHERY		IMITED Leloade	ED .						LIN	MITED RIF	LE SEAS	ONS*								POPULA	TION		MODELE	D PRE-H			SEX RATIO		ODELED	PRE-HUN	IT SEX		
	SEASONS		EASONS		ALLI	IMITED R	IFI F	FITHER	R-SEX LICENS	-s	BUCK L	ICENSES	_	DOF L	CENSES		PI O D	OE RIFLE		OE	BJECTIVE	RANGE		POP	ULATION:	S (BJECTIV	E RANGE		R	ATIOS			
Region DAU Units Involved	2021-2022 2021 2022 PERCENT LICENSES LICENSES CHANGE	2021	20 2022 PI	021-2022 ERCENT	2021		2021-2022 PERCENT	2021	2021- 2022 PERC LICENSES CHA	2022 ENT		2021 2022 PER	CENT		2021-20 2022 PERCE	ENT	2021	2021-2022 2022 PERCENT ENSES CHANGE	E DAU	2021 Relative to Pop. Obj. Range	Minimum M	Maximum 1	Γarget E	2020 STIMATE ES	2021 STIMATE PR	2021 Relative to Sex Ratio DJECTION Obj. Rang	Minimum	Maximum			2021 STIMATE PRO	2022 DJECTION	umber of Animals lassified in 2021	OAU Region
NE 01 87, 88, 89, 90, 94, 95, 951	275 250 -9	155	155	0	1,810	1,370	-24	0	0	0	855	725	-15	955	645	-32	515	380 -26	6 01	Within	6,500	7,500	7,000	7,530	6,630	6,590 Within	30	35	30	53	31	26	1,619	01 NE
NE 02 99, 100	0 0 0	35	25	-29	315	205	-35	0	0	0	125	105	-16	190	100	-47	0	0 (02	Below	1,400	1,700	1,500	1,610	1,320	1,300 Above	25	30	30	32	32	28	286	02 NE
NW 03 6, 16, 17, 161, 171	90 90 0	65	65	0	165	200	21	7	7	0	83	83	0	75	110	47	0	0 (03	Above	1,400	1,600	1,600	1,420	1,760	1,780 Within	30	40	40	29	34	38	1,667	03 NW
NE 04 93, 97, 98, 101, 102	0 0 0	10	10	0	100	105	5	0	0	0	60	65	8	40	40	0	0	0 (04	Above	550	650	650	630	670	680 Below	25	30	30	19	11	17	.00	04 NE
SE 05 120, 121, 125, 126	0 0 0	100	100	0	1,300	1,100	-15	0	0	0	500	400	-20	800	700	-13	0	0 (05	Within	3,000	4,000	3,500	2,780	3,090	3,170 Below	35	45	40	25	25	28	771	05 SE
SE 06 112, 113, 114, 115	0 0 0	100	100	0	1,650	1,650	0	0	0	0	450	450	0	1,200	1,200	0	0	0 (06	Above	2,250	2,750	2,500	2,950	2,900	2,890 Above	20	30	25	34	32	32	939	06 SE
SE 07 128, 129, 133, 134, 135, 140, 141, 142, 147	0 0 0	225	185	-18	2,830	2,410	-15	0	0	0	1,046	931	-11	1,784	1,479	-17	870	650 -25	5 07	Within	7,800	8,800	8,000	8,990	8,690	8,790 Below	30	40	35	40	30	32	1,686	07 SE
SE 08 110, 111, 118, 119, 123, 124	0 0 0	800	800	0	3,255	3,255	0	0	0	0	1,105	1,105	0	2,150	2,150	0	0	0 (08	Above	5,400	6,600	6,000	8,780	8,240	8,190 Within	25	35	30	53	29	28	2,521	08 SE
NW 09 3, 4, 5, 13, 14, 214, 301, 441	260 260 0	120	120	0	2,024	2,032	0	10	6	-40	1,269	1,289	2	745	737	-1	430	430 (09	Above	15,800	15,800	15,800	19,380	20,530	23,080 Below	55	55	55	38	40	42	7,010	09 NW
NW 10 11	10 10 0	10	10	0	80	61	-24	0	0	0	46	36	-22	34	25	-26	0	0 0	10	Below	1,400	1,400	1,400	420	780	740 Above	40	40	40	14	46	47	343	10 NW
NW 11 1, 2, 201	10 10 0	10	10	0	85	85	0	0	0	0	60	60	0	25	25	0	0	0 (11	Below	3,200	3,200	3,200	1,470	840	830 Below	68	68	68	42	32	27	735	11 NW
SE 12 116, 117, 122, 127	0 0 0	100	100	0	550	470	-15	0	0	0	200	160	-20	350	310	-11	0	0 (12	Below	1,500	2,000	1,750	1,190	1,360	1,500 Below	35	45	40	28	23	27	676	12 SE
SE 13 130, 136, 137, 138, 143, 144, 146	0 0 0	100	100	0	1,603	1,286	-20	3	2	-33	541	433	-20	1,059	851	-20	800	720 -10	13	Below	3,000	4,000	3,500	2,960	2,710	2,720 Below	23	31	27	25	21	20	914	13 SE
SW 14 68, 79, 82, 681, 682, 791	40 40 0	10	15	50	145	145	0	0	0	0	110	110	0	35	35	0	30	30 (14	Below	2,000	2,500	2,000	1,470	1,490	1,540 Below	27	33	30	12	11	13	670	14 SW
SW 16 80, 81, 83	20 30 50	0	0	0	80	90	13	0	0	0	80	90	13	0	0	0	0	0 0	16	Below	1,000	1,500	1,250	840	850	850 Below	27	33	30	23	19	16	478	16 SW
SE 18 132, 139, 145	0 0 0	40	40	0	1,020	1,020	0	0	0	0	210	210	0	810	810	0	800	800	18	Within	300	1,500	1,000	1,000	1,000	1,240 Within	40	100	40	40	50	55		18 SE
SE 19 103, 106, 107, 109	0 0 0	60	60	0	685	770	12	0	0	0	380	430	13	305	340	11	0	0 0	19	Above	1,800	2,200	2,000	1,910	2,420	2,370 Below	30	40	35	13	20	19	674	19 SE
SE 20 69, 84, 85, 86, 691, 851, 861	0 0 0	145	135	-7	500	475	-5	0	0	0	225	200	-11	275	275	0	0	0 (20	Within	2,200	2,600	2,400	2,140	2,250	2,330 Below	30	40	35	27	27	26	1,853	20 SE
NW 21 10, 21	0 0 0	0	0	0	10	10	0	0	0	0	10	10	0	0	0	0	0	0 (21	Below	300	300	300	250	250	290 Above	30	30	30	88	88	79	61	21 NW
SW 23 66, 67, 551	7 9 29	5	5	0	12	12	0	0	0	0	12	12	0	0	0	0	0	0 (23	Below	450	450	450	440	410	380 Below	40	40	40	36	36	37	339	23 SW
NE/SE 30 49, 50, 57, 58, 500, 501, 511, 581	100 100 0	30	40	33	150	150	0	0	0	0	85	85	0	65	65	0	0	0 0	30	Above	1,000	1,200	1,100	1,360	1,330	1,330 Below	30	35	35	44	25	24	640	30 NE/SE
SE 31 59, 591	0 0 0	10	10	0	25	25	0	0	0	0	15	15	0	10	10	0	0	0 (31	Above	200	200	200	260	270	270 Below	80	80	80	69	59	73		31 SE
NE 33 9, 19, 191	0 0 0	38	35	-8	290	290	0	0	0	0	145	145	0	145	145	0	35	35 (33	Above	1,000	1,200	1,050	940	1,210	1,130 Above	25	30	27	101	103	94		33 NE
NW 34 12, 23, 211	10 10 0	10	10	0	94	95	1	6	6	0	40	40	0	48	49	2	35	35 (34	Below	300	300	300	260	190	190 Below	35	35	35	50	27	32	139	34 NW
NE 35 51, 104, 105	0 0 0	160	180	13	982	1,092	11	29	29	0	420	485	15	533	578	8	0	0 (35	Above	4,000	5,000	4,500	4,820	5,490	5,360 Above	30	35	35	36	47	45	1,095	35 NE
NE 36 7, 8	0 0 0	15	15	0	90	90	0	0	0	0	50	50	0	40	40	0	30	30 (36	Within	550	650	600	640	580	580 Above	30	35	33	55	44	50		36 NE
NW 37 15, 18, 26, 27, 28, 37, 181, 231, 371	75 75 0	110	110	0	320	320	0	0	0	0	130	130	0	190	190	0	50	50 (37	Within	600	800	700	760	700	690 Above	35	45	40	84	76	76	310	37 NW
SE 39 48, 56, 481	40 40 0	10	10	0	10	10	0	0	0	0	5	5	0	5	5	0	0	0 (39	Above	150	200	200	200	230	220 Within	20	25	25	3	20	19	149	39 SE
ALL 99 units not in a DAU	2 3 50	0	0	0	0	0	0	0	0	0	0	0	0	0	0	0	0	0 (99															99 ALL
STATEWIDE TOTALS	S 937 924 -1.3	2,473	2,445	-1.1	20,180	18,823	-6.7	55	50	-9	8,257	7,859	-4.8	11,868	10,914	-8	3,595	3,160 -12.	1		69,050	80,600	74,450	77,390	78,180	81,040	39	43	39	40	35	41	25,761	

Plains	DAUs	

Region DAU Units Involved

* Rifle license numbers include regular rifle, Ranching for Wildlife, PLO, early rifle, late rifle, and Season Choice seasons

	D ARCH			ZLELOA				VII EE	EIIIIEI	I-OLA LIC		LIMITED				L LIGEI	J	1 20	DOL IG		
LICENSES L	ICENSES	CHANGE	LICENSES	LICENSES	CHANGE		LICENSES				CHANGE CENSES		LICENSES K LICEN			LICENSES E LICENS			DOE RI		
2021		2021-2022 PERCENT	2021	2022	2021-2022 PERCENT	2021		2021-2022 PERCENT	2021	2022	2021-2022 PERCENT	2021	2022	2021-2022 PERCENT	2021	2022	2021-2022 PERCENT	2021	2022	2021-2022 PERCENT	DA

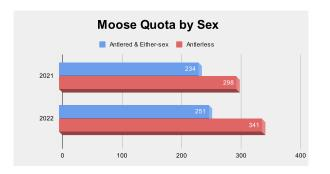
DAU	2021 Relative to Pop. Obj. Range	Minimum	Maximum	Target	2020 ESTIMATE	2021 ESTIMATE	2022 PROJECTION	2021 Relative to Sex Ratio Obj. Range	Minimum	Maximum	Target	2020 ESTIMATE	2021 ESTIMATE	2022 PROJECTION	Number of Animals Classified	DAU	Region
	OI		ATION E RANGE			LED PRE				SEX RAT		MODELE	ED PRE-H RATIOS	IUNT SEX	in 2021		

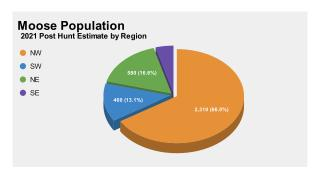
2022 Big Game License Recommendation Summary 042122

8

2022 MOOSE

Colorado Parks and Wildlife April 21, 2022





positive % change = increase in licenses negative % change = decrease in licenses

ANTLERED & EITHER-SEX SEASONS ANTLERLESS SEASONS 2021-2022 2021-2 Region DAU Units Involved 01 6, 16, 17, 161, 171 102 12.5 24.3 01 02 7, 8, 19, 191 20 03 15, 18, 27, 28, 36, 37, 181, 361, 371 68 15.2 14.2 43 50 16.2 14.2 04 65, 66, 67, 68, 70, 71, 72, 73, 74, 75, 76, 77, 78, 79, 80, 81, 681, 682, 711, 741, 751, 771, 791 sw 22.2 19 19 21 32 05 41, 42, 43, 52, 53, 54, 63, 64, 411, 421, 521 14 15 06 12, 13, 23, 24, 25, 26, 33, 34, 35, 131, 231 NE NE 20 26 07 20, 29, 38 -12.5 -12.5 -33.3 08 39, 46, 49, 60, 51, 391, 500, 501 6.2 NW 100 09 4, 5, 14, 214, 441 55.5 45.4 13 44.4 09 NW 10 1, 201 11 44, 45, 47, 444, 471 SE/SW 12 48, 55, 56, 471, 481, 551, 561 100 STATEWIDE TOTALS 14.4

	O		.ATION ⁄E RANG	E		ED POS				SEX RAT	-		_ED POS	-			
DAU	2021 Relative to Pop. Obj. Range	Minimum	Maximum	Target	2020 ESTIMATE	2021 ESTIMATE	2022 PROJECTION	2021 Relative to Sex Ratio Obj. Range	Minimum	Maximum	Target	2020 ESTIMATE	2021 ESTIMATE	2022 PROJECTION	Number of Animals Classified in 2021	DAU	Region
01	Above	500	600	550	810	820	830	Above	60	65	60	82	81	82	249	01	NW
02	Above	200	250	225	230	330	300	Above	70	75	70	149	135	135	30	02	NE
03	Above	190	190	190	160	310	250	Above	65	65	65	110	74	52	33	03	NW
04	Within	400	500	450	460	460	450	Below	55	60	55	50	50	44		04	SW
05	Above	300	400	400	840	840	810	Above	55	60	55	79	79	78		05	NW
06	Within	100	200	150	150	150	180	Within	50	50	50	50	50	40	9	06	NW
07	Above	90	90	90	100	100	100	Within	80	80	80	80	80	83		07	NE
80	Above	150	150	150	130	150	160	Above	65	65	65	100	82	85		80	NE
09	Above	40	100	80	120	150	170	Above	50	70	50	83	80	70	70	09	NW
10	Within	15	15	15	20	20	10	Below	100	100	100	75	75	58		10	NW
11	Within	30	60	45	40	40	50	Above	0	65	0	100	100	69		11	NW
12	Above	110	110	110	120	150	140	Within	50	50	50	50	50	39		12	SE/SW
		2,125	2,665	2,455	3,160	3,510	3,460		67	59	58	81	78	18	391		

*Ranching for Wildlife quota are included in resident licenses

Region DAU Units Involved	2021-2022 2021 2022 PERCENT LICENSES LICENSES CHANGE		2021-2022 2021 2022 PERCENT LICENSES LICENSES CHANGE			
	Nonresident Licenses	Resident Licenses*	Nonresident Licenses	Resident Licenses*	Antlered & Either-sex	Antlerless
	ANTLERED & EITH	ER-SEX SEASONS	ANTLERLES	S SEASONS	TOTAL LICENSES I	FOR ALL SEASONS

AU	2021 Relative to Pop. Obj. Range Minimum Maximum Target	2020 2021 2022 ESTIMATE ESTIMATE PROJECTION	2021 Relative to Sex Ratio Obj. Range Minimum Maximum Target	2020 2021 2022 ESTIMATE ESTIMATE PROJECTION	Number of Animals Classified	DAU	Region
	POPULATION OBJECTIVE RANGE	MODELED POST-HUNT POPULATIONS	POST-HUNT SEX RATIO OBJECTIVE RANGE	MODELED POST-HUNT SEX RATIOS	in 2021		

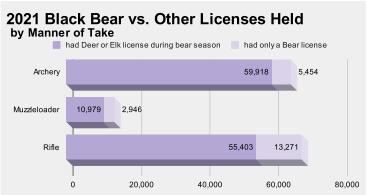
2022 Big Game License Recommendation Summary 042122

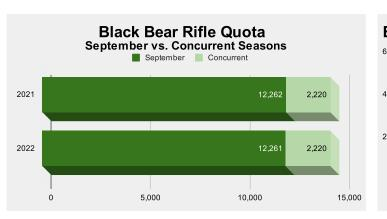
2022 BEAR

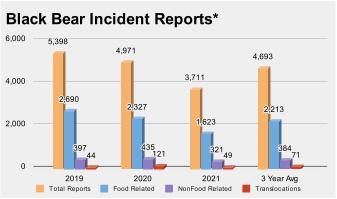
Colorado Parks and Wildlife April 21, 2022











* Each incident report may be counted in more than one category.

*The 2020-2024 Big Game Season Structure created unlimited OTC black bear licenses in DAUs which have a management strategy of reducing bear populations and where harvest objectives are not being met.

positive % change = increase in licenses negative % change = decrease in licenses

																		_							_
			HAS UN	NLIMITE	OTC SE	ASONS	LIMITED				MITED			LIMITE	D RIFL	E SEASC	ONS)21 AGE/G OMPOSITI		
			ARCH	HERY, OADER: &	PRIVATE LA		SE	ASONS			.ELOADI ASONS	EK	CEDTEM	BER RIFL	E ***	CONCU	RRENT RIFLE	2	022		R (2019-		% IN HARVES		-
				RENT RIFLE	(PL	.0)				JL			SEPTEM			CONCU			DICTED	2021) A	VERAGE		% IN HARVES	ADULT	
			2021	2022	2021	2022	2021	2022	021-2022 PERCENT	2021		21-2022 RCENT	2021	2022 P	021-2022 ERCENT	2021	2021-202 2022 PERCEN		TOTAL		TOTAL	ADULT		FEMALES IN	
Region	DAU Units Involved	DAU Management Goal			LICENSES												CENSES CHANG			HARVEST	MORTALITY	MALE	FEMALES	FEMALE HARVEST	DAU Region
NW	01 21, 22, 30, 31, 32	Slight Decrease	YES	YES	YES	YES	175	175	0	60	60	0	775	775	0	0	0	0 68	80	62	74	26%	37%	47%	01 NW
SE	02 58, 59, 511, 512, 581, 591	Stable following Decrease	no	no	YES	YES	175	175	0	70	70	0	170	170	0	175	175	0 22	49	24	51	23%	41%	56%	02 SE
NE	03 7, 8, 9, 19, 20, 29, 38, 191	Stable	no	no	YES	YES	130	130	0	55	55	0	225	225	0	320	320	0 28	47	31	49	18%	39%	45%	03 NE
NW	04 4, 5, 6, 14, 16, 17, 161, 171, 214, 441	Decrease	YES	YES	YES	YES	300	300	0	100	100	0	1,200	1,200	0	0	0	0 107	151	92	135	15%	47%	46%	04 NW
SW	05 40, 60, 61, 62, 64, 65, 70	Decrease	mixed	mixed	YES	YES	630	630	0	140	140	0	1,360	1,360	0	10	10	0 215	254	204	243	32%	41%	66%	05 SW
SW	06 71, 72, 73, 74, 711, 741	Decrease	YES	YES	YES	YES	120	120	0	35	35	0	780	780	0	0	0	0 134	159	121	146	29%	42%	67%	06 SW
SW	07 69, 82, 83, 84, 85, 86, 140, 691, 851, 861	Stable following Decrease	no	no	YES	YES	154	154	0	69	69	0	329	329	0	260	260	0 121	157	125	161	20%	38%	51%	07 SW
NW	10 12, 13, 23, 24, 25, 26, 33, 34, 131, 231	Slight Decrease	YES	YES	YES	YES	510	510	0	250	250	0	1,240	1,240	0	0	0	0 145	235	138	228	12%	39%	44%	10 NW
NW	11 35, 36, 43, 44, 45, 47, 444, 471	Stable	no	no	YES	YES	630	630	0	300	300	0	1,520	1,520	0	800	800	0 104	147	105	147	21%	39%	55%	11 NW
SW	12 54, 55, 66, 67, 551	Stable	no	no	no	no	160	160	0	120	120	0	190	190	0	130	130	0 22	27	21	25	41%	35%	83%	12 SW
SW	13 68, 76, 79, 80, 81, 681, 682, 791	Stable	no	no	no	no	140	140	0	60	60	0	250	250	0	110	110	0 23	32	22	31	26%	39%	67%	13 SW
SE	14 48, 49, 56, 57, 481, 561	Stable	no	no	YES	YES	110	110	0	45	45	0	250	250	0	240	240	0 7	12	9	13	17%	33%	50%	14 SE
NW	15 1, 2, 3, 10, 11, 201, 211, 301	Stable	no	no	no	no	95	95	0	40	40	0	178	177	-1	175	175	0 17	21	15	19	11%	44%	38%	15 NW
NW	16 15, 18, 27, 28, 37, 181, 371	Slight Decrease	YES	YES	YES	YES	150	150	0	50	50	0	200	200	0	0	0	0 66	89	65	88	23%	40%	54%	16 NW
NW	17 41, 42, 52, 53, 63, 411, 421, 521	Decrease	YES	YES	YES	YES	700	700	0	250	250	0	2,500	2,500	0	0	0	0 311	380	284	353	20%	36%	48%	17 NW
sw	18 75, 77, 78, 751, 771	Decrease	YES	YES	YES	YES	125	125	0	45	45	0	700	700	0	0	0	0 132	157	127	152	27%	36%	70%	18 SW
NE	19 39, 46, 50, 51, 104, 391, 461, 500, 501	Decrease	YES	YES	YES	YES	150	150	0	90	90	0	395	395	0	0	0	0 24	55	24	54	16%	36%	56%	19 NE
ALL	99 eastern plains units not in a DAU	None	YES	YES	no	no	0	0	0	0	0	0	0	0	0	0	0	0 7	15	7	14	50%	17%	0%	99 ALL
		STATEWIDE TOTALS	İ				4,454	4,454	0	1,779	1,779	0	12,262	12,261	0	2,220	2,220	0 1,546	2,051	1,468	1,969				

DAUs with OTC Archery, Muzzleloader, & Concurrent Rifle Licenses

***Limited September rifle numbers include early rifle and Ranching for Wildlife seasons

Harvest Co	mposition	Monitoring S	Standards
Decreasing	<25%	>40%	>55%
Stable	25-35%	30-40%	45-55%
Increasing	> 35%	< 30%	< 45%

10

2020-2021 BIG GAME LICENSE SALES COMPARISON BY LICENSE TYPE*

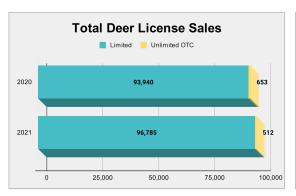
* Includes license sales for both established and non-established hunts

April 21, 2022

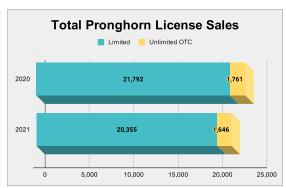


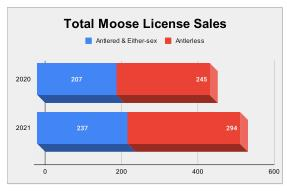
DEER

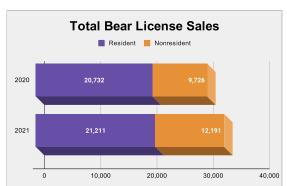
ELK











DEER

	Lice	TOTAL enses Sol	d		RY SEAS			DADER SE enses Solo		TO ⁻	TAL RIFLE		EITHER-S		License	SEASONS * s Sold ANTLER		RIFLE	ANTLERLE	ESS ONLY	RIFLE	PRIM		plications	NSE DRAW Submitted SECO		AW	
License Type	2020	2021	2020-2021 PERCENT CHANGE	2020	2021	2020-2021 PERCENT CHANGE	2020	2021	2020-2021 PERCENT CHANGE	2020	2021	2020-2021 PERCENT CHANGE	2020	2021	2020-2021 PERCENT CHANGE	2020	2021	2020-2021 PERCENT CHANGE	2020	2021	2020-2021 PERCENT CHANGE	2020	2021	2020-2021 PERCENT CHANGE	2020	2021	2020-2021 PERCENT CHANGE	License Type
Limited 1	93,940	96,785	3.0	13,053	13,040	0	8,049	8,385	4.1	72,838	75,360	3.4	5,750	6,248	8.6	51,266	50,515	-1.4	15,822	18,597	17.5	211,968	228,087	7.6	9,022	21,738	140.9	Limited *
Unlimited	653	512	-21.5	0	0	0	0	0	0	653	512	-21.5	653	512	-21.5	0	0	0	0	0	0							Unlimited
Tota	94,593	97,297	2.8	13,053	13,040	0	8,049	8,385	4.1	73,491	75,872	3.2	6,403	6,760	5.5	51,266	50,515	-1.4	15,822	18,597	17.5	211,968	228,087	7.6	9,022	21,738	140.9	Total

ELK

		TOTAL enses Sol	d		RY SEAS		MUZZLEL(OADER SE enses Solo		TO [*]	TAL RIFLE		EITHER-S		License		ED ONLY F	RIFLE	ANTLERL	ESS ONLY	RIFLE	PRIM		lications	NSE DRAW Submitted SECO		w	
License Type	2020	2021	2020-2021 PERCENT CHANGE	2020	2021	2020-2021 PERCENT CHANGE	2020	2021	2020-2021 PERCENT CHANGE	2020	2021	2020-2021 PERCENT CHANGE	2020	2021	2020-2021 PERCENT CHANGE	2020	2021	2020-2021 PERCENT CHANGE	2020	2021	2020-2021 PERCENT CHANGE	2020	2021	2020-2021 PERCENT CHANGE	2020	2021	2020-2021 PERCENT CHANGE	License Type
Limited *	117,457	116,638	-0.6	11,834	11,850	0.1	11,106	11,233	1.1	94,517	93,555	-1.0	14,716	13,844	-5.9	20,980	22,049	5	58,821	57,662	-1.9	215,207	246,602	14.5	13,791	23,386	69.5	Limited *
Unlimited	92,567	94,254	1.8	34,667	35,283	1.7	0	0	0	57,900	58,971	1.8	1,801	1,841	2.2	56,099	57,130	1.8	0	0	0							Unlimited
Total	210,024	210,892	0.4	46,501	47,133	1.3	11,106	11,233	1.1	152,417	152,526	0	16,517	15,685	-5.0	77,079	79,179	2.7	58,821	57,662	-1.9	215,207	246,602	14.5	13,791	23,386	69.5	Total

PRONGHORN

IGHORN																												PRONGHORN
	TOTAL ARCHERY SEASONS MUZZLELOADER SEASONS Licenses Sold Licenses Sold Licenses Sold					ALL RIFLE SEASONS * Licenses Sold									LIMITED LICENSE DRAWS Applications Submitted													
						тот	AL RIFLE		EITHER-SI	EX ONLY	RIFLE	ANTLERE	D ONLY RI	FLE	ANTLERLE	SS ONLY	RIFLE	PRIM	IARY DRA	N	SECON	DARY DRAV	N					
License Type	2020	2021	2020-2021 PERCENT CHANGE	2020	2021	2020-2021 PERCENT CHANGE	2020	2021	2020-2021 PERCENT CHANGE	2020	2021	2020-2021 PERCENT CHANGE	2020	2021	2020-2021 PERCENT CHANGE	2020		2020-2021 PERCENT CHANGE	2020	2021	2020-2021 PERCENT CHANGE	2020	2021	2020-2021 PERCENT CHANGE	2020		2020-2021 PERCENT	License Type
			GHANGE			OHAROL			OHAROL			GHARGE						OHAROL						OTIAITOL				
Limited *	21,792	20,355	-6.5	834	879	5.3	2,013	1,953	-2.9	18,945	17,523	-7.5	95	70	-26.3	7,870	7,664	-2.6	10,980	9,789	-10.8	86,913	91,540	5.3	2,103	5,891	180.1	Limited *
Unlimited	1,761	1,646	-6.5	1,761	1,646	-6.5	0	0	0	0	0	0	0	0	0	0	0	0	0	0	0							Unlimited
Total	23,553	22,001	-6.5	2,595	2,525	-2.6	2,013	1,953	-2.9	18,945	17,523	-7.5	95	70	-26.3	7,870	7,664	-2.6	10,980	9,789	-10.8	86,913	91,540	5.3	2,103	5,891	180.1	Total
			•						•	Rifle license numbers	s include all rifle	and Season Choice	e seasons								•							

MOOSE

=																MOOSE
TOTAL Licenses Sold			d	ANTLERED & EITHER-SEX SEASONS **			ANTLERLESS SEASONS Licenses Sold						NSE DRAWS Submitted	S		
	Licei	ises soi	u	Lice	nses Sol	d	Lice	inses soi	a	PRIM	IARY DRA	W	SECON	DARY DR	ΑW	
License Type	2020	2021	2020-2021 PERCENT CHANGE	2020	2021	2020-2021 PERCENT CHANGE	2020	2021	2020-2021 PERCENT CHANGE	2020	2021	2020-2021 PERCENT CHANGE	2020	2021	2020-2021 PERCENT CHANGE	License Type
Resident	411	482	17	186	212	14	225	270	20							Resident
Nonresident	41	49	20	21	25	19	20	24	20							Nonresident
Total	452	531	17	207	237	14	245	294	20	45,412	52,823	16.3	n/a	n/a		Total
				** Includes Auction a	nd Raffle license	es	-									

BEAR	

BEAR																														BEAR
			TOTAL enses Sol	Ч	ARCHE	RY SEAS		MUZZLELO	ADER SEA	ASONS		SEPTE	MBER RI License	IFLE SEAS(es Sold	ONS		CONCURRENT RIFLE SEASONS Licenses Sold		LIMITED LICENSE DRAWS Applications Submitted											
		Lice	311363 001	u	Lice	11363 00	· ·	2.00	11000 0014		SEPTE	MBER RIF	LE	SEPT	EMBER PL	0	CONCU	RRENT RI	FLE	CONCU	RRENT PLC		PRIMA	ARY DRAW		SECON	IDARY DRAW	1		
Residency	License Type	2020	2021	2020-2021 PERCENT CHANGE	2020	2021	2020-2021 PERCENT CHANGE	2020		2020-2021 PERCENT CHANGE	2020	2021	2020-2021 PERCENT CHANGE	2020	2021	2020-2021 PERCENT CHANGE	2020	2021	2020-2021 PERCENT CHANGE	2020	P	020-2021 ERCENT CHANGE	2020	2021	2020-2021 PERCENT CHANGE	2020		2020-2021 PERCENT CHANGE Lice	ense Type Lic	ense Type
	Limited *	14,002	14.444	3.1	2,513	2,517	0.1	875	861	-16	8,931	9,312	4.2	0	0	0	1,681	1,754	4.3	0	0	0						Limite	ed *	
Resident	Unlimited OTC	6,730	6,767	0.5	1,898	2,016	6.2	378	306	-19	0,551	0,012	0	443	444	0.2	3,388	3,452	1.8	623	549	-11.8								Resident
	Total	20,732	21,211	2.3		4,533	2.7	1,253	1,167	-6.8	8,933	9,312	4.2	443	444	0.2	5,069	5,206	2.7	623	549	-11.8						Total	ı	
	Limited *	3,267	4,177	27.8	862	1,160	34.5	366	484	32.2	1,704	2,081	22.1	0	0	0	335	452	34.9	0	0	0			į			Limite	ed *	
Nonresident	Unlimited OTC	6,459	8,014	24	1,998	2,631	31.6	366	395	7.9	0	0	0	361	354	-1.9	3,463	4,415	27.4	271	219	-19.1						Unlim	nited OTC No	onresident
	Total	9,726	12,191	25.3	2,860	3,791	32.5	732	879	20	1,704	2,081	22.1	361	354	-1.9	3,798	4,867	28.1	271	219	-19.1						Total	ı	
	Limited *	17,269	18,621	7.8	3,375	3,677	8.9	1,241	1,345	8.3	10,635	11,393	7.1	0	0	0	2,016	2,206	9.4	0	0	0	30,873	36,718	18.9	1,802	2,915	61.7 Limite	ed *	
OVERALL	Unlimited OTC	13,189	14,781	12.0	3,896	4,647	19.2	744	701	-5.7	0	0	0	804	798	-0.7	6,851	7,867	14.8	894	768	-14						Unlim	nited OTC	OVERALL
	Total	30,458	33,402	9.6	7,271	8,324	14.4	1,985	2,046	3.0	10,637	11,393	7.1	804	798	-0.7	8,867	10,073	13.6	894	768	-14	30,873	36,718	18.9	1,802	2,915	61.7 Total	1	

FINAL REGULATIONS - CHAPTER W-2 - BIG GAME

ARTICLE V - BLACK BEAR

#236 - BAITING

A. It shall be unlawful to hunt black bear over bait as prohibited in §33-4-101.3, C.R.S.

#237 - ARCHERY BLACK BEAR SEASONS - ONLY LAWFUL HAND-HELD BOWS MAY BE USED TO HUNT OR TAKE BLACK BEAR DURING THIS SEASON.

A. Archery Seasons

1. Hunt type, Dates, Units (as described in Chapter 0 of these regulations), Limited Licenses

Licenses		
Unit(s)	09/02/2022-	n Dates: - 09/30/2022 rwise Shown
Offic(s)	Hunt Code	Either-Sex Licenses (<u>2022<mark>2021</mark>)</u>
1	BE001O1A	5
2	BE002O1A	5
3, 11, 211, 301	BE003O1A	75
4, 5, 6, 14, 16, 17, 161, 171, 214, 441	BE004O1A	300
7, 8, 9, 19, 191	BE007O1A	50
10	BE010O1A	5
12, 13, 23, 24, 25, 26, 33, 131, 231	BE012O1A	450
15, 18, 27, 28, 37, 181, 371	BE015O1A	150
20, 29, 38	BE020O1A	80
21, 22, 30, 31, 32	BE02101A	175
34	BE034O1A	60
35, 36, 44, 45, 361, 444	BE035O1A	310
39, 46, 51, 391, 461	BE039O1A	90
40	BE040O1A	30
41, 42, 52, 411, 421, 521	BE041O1A	550
43 - north and west of Capitol Creek and Capitol Peak, west and south of the Elk Mountains ridgeline between Capitol Peak and Snowmass Mountain, and west of Pitkin-Gunnison County lines	BE043O1A	160
43 - south and east of Capitol Creek and Capitol Peak, east and north of the Elk Mountains ridgeline between Capitol Peak and Snowmass Mountain, and east of Pitkin-Gunnison County lines, 47, 471	BE047O1A	160
48, 49, 56, 57, 481, 561	BE048O1A	110
50, 500, 501	BE050O1A	60
53, 63	BE053O1A	150
54, 55, 551	BE054O1A	130
58, 581	BE058O1A	75
59, 511, 591	BE059O1A	100
60, 70	BE060O1A	90
61	BE061O1A	10
62, 64, 65	BE062O1A	500
66, 67	BE066O1A	30

Hnit(a)	Season Dates: 09/02/2022– 09/30/2022 Unless Otherwise Shown					
Unit(s)	Hunt Code	Either-Sex Licenses (<u>2022</u> 2021)				
68, 76, 79, 80, 81, 681, 682, 791	BE068O1A	140				
69, 84, 691	BE069O1A	50				
71, 72, 73, 74, 711, 741	BE071O1A	120				
75, 77, 78, 751, 771	BE075O1A	125				
82, 86, 861	BE082O1A	60				
83, 85, 140, 851 except Bosque del Oso SWA	BE083O1A	40				
201	BE201O1A	5				
851 Bosque del Oso SWA only	BE851O1A	4				
	TOTAL	4454				

2. Unlimited Licenses, Dates, Units (as described in Chapter 0 of these regulations), Licenses as shown by hunt code, concurrent with Archery Deer and Elk Seasons subject to season participation restrictions in #207.

Unit(s)	09/02/2022 -	n Dates: - 09/30/2022 rwise Shown
Offic(s)	Hunt Code	Either-Sex Licenses (<u>2022<mark>2021</mark>)</u>
4, 5, 6, 14, 16, 17, 161, 171, 214, 441	BE004U1A	
12, 13, 23, 24, 25, 26, 33, 131, 231	BE012U1A	
15, 18, 27, 28, 37, 181, 371	BE015U1A	
21, 22, 30, 31, 32	BE021U1A	
34	BE034U1A	
39, 46, 51, 391, 461	BE039U1A	
40	BE040U1A	Unlimited
41, 42, 52, 411, 421, 521	BE041U1A	Uniimilea
50, 500, 501	BE050U1A	
53, 63	BE053U1A	
60, 70	BE060U1A	
62, 64, 65	BE062U1A	
71, 72, 73, 74, 711, 741	BE071U1A	
75, 77, 78, 751, 771	BE075U1A	
	TOTAL	Unlimited

#238 - MUZZLE-LOADING FIREARMS BLACK BEAR SEASON - ONLY LAWFUL MUZZLE-LOADING FIREARMS (RIFLES AND SMOOTHBORE MUSKETS) MAY BE USED TO HUNT OR TAKE BLACK BEAR

A. Muzzle-loading Firearms Seasons

1. Hunt type, Dates, Units (as described in Chapter 0 of these regulations), Limited Licenses

	Season I 09/10/2022 – 0 Unless Otherv	09/18/2022
Unit(s)	Hunt Code	Either-Sex Licenses (2021 2022)
1	BE001O1M	5
2	BE002O1M	5
3, 11, 211, 301	BE003O1M	20
4, 5, 6, 14, 16, 17, 161, 171, 214, 441	BE004O1M	100
7, 8, 9, 19, 191	BE007O1M	20
10	BE010O1M	5
12, 13, 23, 24, 25, 26, 33, 131, 231	BE012O1M	200
15, 18, 27, 28, 37, 181, 371	BE015O1M	50
20, 29, 38	BE020O1M	35
21, 22, 30, 31, 32	BE021O1M	60
34	BE034O1M	50
35, 36, 44, 45, 361, 444	BE035O1M	200
39, 46, 51, 391, 461	BE039O1M	40
40	BE040O1M	15
41, 42, 52, 411, 421, 521	BE041O1M	150
43 - north and west of Capitol Creek and Capitol Peak, west and south of the Elk Mountains ridgeline between Capitol Peak and Snowmass Mountain, and west of Pitkin-Gunnison County lines	BE043O1M	50
43 - south and east of Capitol Creek and Capitol Peak, east and north of the Elk Mountains ridgeline between Capitol Peak and Snowmass Mountain, and east of Pitkin-Gunnison County lines, 47, 471	BE047O1M	50
48, 49, 56, 57, 481, 561	BE048O1M	45
50, 500, 501	BE050O1M	50
53, 63	BE053O1M	100
54, 55, 551	BE054O1M	105
58, 581	BE058O1M	30
59, 511, 591	BE059O1M	40
60, 70	BE060O1M	40
61	BE061O1M	10
62, 64, 65	BE062O1M	75
66, 67	BE066O1M	15
68, 76, 79, 80, 81, 681, 682, 791	BE068O1M	60
69, 84, 691	BE069O1M	20
71, 72, 73, 74, 711, 741	BE071O1M	35
75, 77, 78, 751, 771	BE075O1M	45
82, 86, 861	BE082O1M	30
83, 85, 140, 851 except Bosque del Oso SWA	BE083O1M	15
201	BE201O1M	5
851 Bosque del Oso SWA only	BE851O1M	4
	TOTAL	1779

2. Unlimited Licenses, Dates, Units (as described in Chapter 0 of these regulations), Licenses as shown by hunt code, concurrent with Muzzleloader Deer and Elk Seasons subject to season participation restrictions in #207.

linit(a)	09/10/2022	Dates: - 09/18/2022 rwise Shown
Unit(s)	Hunt Code	Either-Sex Licenses (20222021)
4, 5, 6, 14, 16, 17, 161, 171, 214, 441	BE004U1M	
12, 13, 23, 24, 25, 26, 33, 131, 231	BE012U1M	
15, 18, 27, 28, 37, 181, 371	BE015U1M	
21, 22, 30, 31, 32	BE021U1M	
34	BE034U1M	
39, 46, 51, 391, 461	BE039U1M	
40	BE040U1M	Unlimited
41, 42, 52, 411, 421, 521	BE041U1M	Onlimited
50, 500, 501	BE050U1M	
53, 63	BE053U1M	
60, 70	BE060U1M	
62, 64, 65	BE062U1M	
71, 72, 73, 74, 711, 741	BE071U1M	
75, 77, 78, 751, 771	BE075U1M	
	TOTAL	Unlimited

#239 - RIFLE AND ASSOCIATED METHODS - BLACK BEAR

A. Limited Rifle Seasons

1. Season Dates and Units (as described in Chapter 0 of these regulations)

		9/02-09/30 Annually nerwise Shown
Unit	Hunt Code	Either-Sex Licenses (20222021)
1	BE001O1R	5
2	BE002O1R	5
3, 11, 211, 301	BE003O1R	150
4, 5, 6, 14, 16, 17, 161, 171, 214, 441	BE004O1R	1200
7, 8, 9, 19, 191	BE007O1R	135
10	BE01001R	5
12, 13, 23, 24, 25, 26, 33, 131, 231	BE012O1R	1000
15, 18, 27, 28, 37, 181, 371	BE015O1R	200
20, 29, 38	BE020O1R	90
21, 22, 30, 31, 32	BE02101R	775
34	BE034O1R	240
35, 36, 44, 45, 361, 444	BE035O1R	1000
39, 46, 51, 391, 461	BE039O1R	275
40	BE040O1R	100
41, 42, 52, 411, 421, 521	BE041O1R	1700
43 - north and west of Capitol Creek and Capitol Peak, west and south of the Elk Mountains ridgeline between Capitol Peak and Snowmass Mountain, and west of Pitkin-Gunnison County lines	BE043O1R	270
43 - south and east of Capitol Creek and Capitol Peak, east and north of the Elk	BE047O1R	250

		9/02-09/30 Annually erwise Shown
Unit	Hunt Code	Either-Sex Licenses (<u>2022</u> 2021)
Mountains ridgeline between Capitol Peak		
and Snowmass Mountain, and east of		
Pitkin-Gunnison County lines,		
47, 471	DE04004B	050
48, 49, 56, 57, 481, 561	BE04801R	250
50, 500, 501	BE050O1R	120
53, 63	BE053O1R	800
54, 55, 551	BE054O1R	125
58, 581	BE058O1R	90
59, 511, 591	BE059O1R	80
60, 70	BE060O1R	300
61	BE061O1R	250
	BE061O2R	
61	10/01/2022 -	10
	10/07/2022	
62, 64, 65	BE062O1R	700
66, 67	BE066O1R	65
68, 76, 79, 80, 81, 681, 682, 791	BE068O1R	250
69, 84, 691	BE069O1R	120
71, 72, 73, 74, 711, 741	BE071O1R	780
75, 77, 78, 751, 771	BE075O1R	700
82, 86, 861	BE082O1R	100
83, 85, 140, 851 except Bosque del Oso	BE083O1R	95
SWA		
201	BE201O1R	10
	BE851O1R	
851 Bosque del Oso SWA only	09/02/2022 -	4
	09/16/2022	
	BE851O2R	
851 Bosque del Oso SWA only	09/17/2022 -	4
	10/02/2022	
	TOTAL	12253

2. Limited Either-Sex Concurrent Rifle Season Dates and Units (as described in Chapter 0 of these regulations). Licenses as shown by hunt code concurrent with Regular Rifle Deer and Elk Seasons.

	10/15/20 10/29/20 11/12/20 11/23/20	ason Dates: 022 –10/19/2022 022 –11/06/2022 022 –11/18/2022 022 –11/27/2022 0therwise Shown
Unit	Hunt Code	Either-Sex Licenses (2022<mark>2021</mark>)
1	BE00105R	5
2	BE002O5R	5
3, 11, 211, 301	BE003O5R	150
7, 8, 9, 19, 191	BE007O5R	160
10	BE01005R	5
20, 29, 38	BE020O5R	160

	Season Dates: 10/15/2022 –10/19/2022 10/29/2022 –11/06/2022 11/12/2022 –11/18/2022 11/23/2022 –11/27/2022 Unless Otherwise Shown		
Unit	Hunt Code	Either-Sex Licenses (<u>2022<mark>2024</mark>)</u>	
35, 36, 43, 44, 45, 47, 361, 444, 471	BE03505R	800	
48, 49, 56, 57, 481, 561	BE04805R	240	
54, 55, 551	BE054O5R	85	
58, 59, 511, 581, 591	BE058O5R	175	
61	BE06105R	10	
66, 67	BE066O5R	45	
68, 79, 80, 81, 681, 682, 791	BE068O5R	100	
69, 84, 691	BE06905R	60	
76	BE076O5R	10	
82, 86, 861	BE08205R	90	
83, 85, 140, 851 except Bosque del Oso SWA	BE083O5R	105	
201	BE20105R	10	
851 Bosque del Oso SWA only	BE85105R	5	
	TOTAL	2220	

B. Over the Counter Either-Sex Concurrent Rifle Season Dates and Units (as described in Chapter 0 of these regulations). Licenses as shown by hunt code, concurrent with Regular Rifle Deer and Elk Seasons.

	Season Dates: 10/15/2022 -10/19/2022 10/29/2022 -11/06/2022 11/12/2022 -11/18/2022 11/23/2022 -11/27/2022 Unless Otherwise Shown		
Unit	Hunt Code	Either-Sex Licenses (2022 2021)	
4, 5, 6, 14, 16, 17, 161, 171, 214, 441	BE004U5R		
12, 13, 23, 24, 25, 26, 33, 34, 131, 231	BE012U5R		
15, 18, 27, 28, 37, 181, 371	BE015U5R		
21, 22, 30, 31, 32	BE021U5R		
39, 46, 51, 391, 461	BE039U5R		
40	BE040U5R Unlimited		
41, 42, 52, 411, 421, 521	BE041U5R	Offillifilled	
50, 500, 501	BE050U5R		
53, 63	BE053U5R		
60, 62, 64, 65, 70	BE060U5R		
71, 72, 73, 74, 711, 741	BE071U5R		
75, 77, 78, 751, 771	BE075U5R		
	TOTAL	Unlimited	

C. Over the Counter Plains Regular Rifle Season, Dates, Units (as described in Chapter 0 of these regulations), Over the Counter as shown by hunt code

Unit	Season Dates:	Licenses (<u>2022</u> 2021)

142, 143, 144, 145, 146, 147, 951	TOTAL	Unlimited
87, 88, 89, 90, 91, 92, 93, 94, 95, 96, 97, 98, 99, 100, 101, 102, 103, 104, 105, 106, 107, 109, 110, 111, 112, 113, 114, 115, 116, 117, 118, 119, 120, 121, 122, 123, 124, 125, 126, 127, 128, 129, 130, 132, 133, 134, 135, 136, 137, 138, 139, 141, 143, 143, 144, 145, 146, 147, 051	BE087U6R 09/02/2022 - 11/27/2022	Unlimited

D. Private Land Only Seasons

1. Over the Counter Private Land Only, Dates, Unit (as described in Chapter 0 of these regulations), and Unlimited Licenses as shown by hunt code.

Unit	Hunt Code	Season Dates	Either-Sex Licenses (20222021)
			(LOZZ EGZ T)
4, 5, 14, 214, 441	BE004P5R	10/01/2022 - 11/27/2022	
12, 13, 23, 24	BE012P5R	10/01/2022 - 11/27/2022	
14	BE014P1R	09/02/2022 - 09/30/2022	
15, 27	BE015P1R	09/02/2022 - 09/30/2022	
15, 27	BE015P5R	10/01/2022 - 11/27/2022	
18, 28, 181	BE018P1R	09/02/2022 - 09/30/2022	
18, 28, 181	BE018P5R	10/01/2022 - 11/27/2022	
20, 29, 38	BE020P5R	09/02/2022 - 11/27/2022	
25, 26	BE025P1R	09/02/2022 - 09/30/2022	
25, 26	BE025P5R	10/01/2022 - 11/27/2022	
30	BE030P1R	09/02/2022 - 09/30/2022	
30	BE030P5R	10/01/2022 - 11/27/2022	Unlimited
31, 32	BE031P1R	09/02/2022 - 09/30/2022	
31, 32	BE031P5R	10/01/2022 - 11/27/2022	
33	BE033P5R	10/01/2022 - 11/27/2022	
34	BE034P1R	09/02/2022 - 09/30/2022	
34	BE034P5R	10/01/2022 - 11/27/2022	
35, 36, 43, 44, 45, 47, 361, 444, 471	BE035P1R	09/02/2022 - 09/30/2022	
35, 36, 43, 44, 45, 47, 361, 444, 471	BE035P5R	10/01/2022 - 11/27/2022	
37, 371	BE037P1R	09/02/2022 - 09/30/2022	
37, 371	BE037P5R	10/01/2022 - 11/27/2022	

Unit	Hunt Code	Season Dates	Either-Sex Licenses (<u>2022</u> 2021)
39, 46, 51, 104, 391, 461	BE039P5R	09/02/2022 - 11/27/2022	
40	BE040P1R	09/02/2022 - 09/30/2022	
41, 42, 52, 411, 421, 521	BE041P1R	09/02/2022 - 09/30/2022	
41, 42, 52, 411, 421, 521	BE041P5R	10/01/2022 - 11/27/2022	
48, 49, 56, 57, 481, 561	BE048P5R	09/02/2022 - 11/27/2022	
50, 500, 501	BE050P5R	09/02/2022 - 11/27/2022	
58, 581	BE058P5R	09/02/2022 - 11/27/2022	
59, 511	BE059P5R	09/02/2022 - 11/27/2022	
60, 70	BE060P1R	09/02/2022 - 09/30/2022	
60, 70	BE060P5R	10/01/2022 - 11/27/2022	
61	BE061P1R	09/02/2022 - 09/30/2022	
62, 64, 65	BE062P1R	09/02/2022 - 09/30/2022	
62, 64, 65	BE062P5R	10/01/2022 - 11/27/2022	
69, 84, 691	BE069P1R	09/02/2022 - 09/30/2022	
71, 72, 73, 74, 711, 741	BE071P1R	09/02/2022 - 09/30/2022	
75, 77, 78, 751, 771	BE075P1R	09/02/2022 - 09/30/2022	
83, 85, 140, 851	BE083P1R	09/02/2022 - 09/30/2022	
84	BE084P5R	09/02/2022 - 11/27/2022	
86, 861	BE086P1R	09/02/2022 - 09/30/2022	
131	BE131P1R	09/02/2022 - 09/30/2022	
		TOTAL	Unlimited

#240 - VACANT

#241 - SPECIAL RESTRICTIONS

- A. No person shall hunt, take or harass a bear in its den.
- B. No cubs shall be killed nor shall any black bear accompanied by one (1) or more cubs be killed. As used herein a "cub" shall mean any black bear less than one (1) year of age.
- C. Inspection and Seal Required.
 - Black bear taken by licensed hunters shall be personally presented to the Division or other official designated by the Division for inspection and sealing within 5 working days after the taking thereof. Bear heads and hides must be unfrozen when presented for inspection. If not unfrozen, the Division may retain heads and hides as necessary for thawing sufficient to extract a premolar tooth. No fee shall be required for the inspection and issuance of a legal possession seal, which shall remain attached to the hide until such hide is tanned.
 - Black bears shall not be transported, shipped or otherwise taken out of Colorado until the hide and skull are inspected and sealed by authorized personnel of the Division.
 Possession of any bear hide not having a seal attached within the 5 working days shall be unlawful and such hide shall become the property of the State.
 - 3. Inspection and sealing shall be arranged by contacting the Division Officer or the Division office.
 - 4. A mandatory check report shall be completed at the time of inspection.

- 5. At the time of the mandatory check, the Division shall be authorized to extract and retain a premolar tooth.
- D. Individuals taking black bear under authority of §33-3-106(3) shall report the bear within five (5) days after the taking thereof as required by said statute and the carcass, hide and other parts of the bear shall remain the property of the state.

ARTICLE VI - MOUNTAIN LION

#242 - RIFLE AND ASSOCIATED METHODS MOUNTAIN LION SEASONS

- A. General and Extended Seasons
 - 1. Dogs may be used to hunt mountain lion. However, the pack size shall be limited to no more than eight (8) dogs.
 - 2. The hunter that takes a mountain lion shall be present at the time and place that any dogs are released on the track of a mountain lion and must continuously participate in the hunt until it ends. After a mountain lion has been pursued, treed, cornered or held at bay, a properly licensed person shall take or release the mountain lion immediately. No person shall in any manner restrict or hinder the mountain lion's ability to escape for the purpose of allowing a person who was not present at the time and place that any dogs were released, to arrive and take the mountain lion.
 - 3. Electronic calls are prohibited for use in the taking of big game species, except:
 - a. Starting April 1, 2021, mountain lions during open seasons only and for Game Management Units 43, 44, 45, 60, 61, 70 west of Colo 141, 72, 73, and 444 only.
 - 4. Hunt Type, Dates, Units (as described in Chapter 0 of these regulations), and Harvest Limit Quotas.
 - a. Mountain Lion, Either-sex Season and Harvest Limits In Game Management Units, as follows, with seasons as specified starting April 1, 2021:

Units	Seasons	Lion Harvest Limit
1, 2, 3, 10, 11, 21, 22, 30, 31, 32, 201, 211, 301	Mid November* – March 31 of the following year, annually	91
4 , 5, 12, 13, 14, 23, 24, 33, 131, 214, 231, 441	Mid November* – March 31 of the following year, annually	80
6, 15, 16, 17, 18, 25, 26, 27, 28, 34, 35, 36, 37, 161, 171, 181, 361, 371	Mid November* – March 31 of the following year, annually	38
7	April 1 – April 30 annually Mid November* – March 31 of the following year, annually	1
8	April 1 – April 30 annually Mid November* – March 31 of the following year, annually	4
9	April 1 – April 30 annually	3

Units	Seasons	Lion Harvest Limit
	Mid November* – March	
	31 of the following year,	
19	annually April 1 – April 30 annually	
19	Mid November* – March	
	31 of the following year,	5
	annually	
20	April 1 – April 30 annually	
	Mid November* – March	9
	31 of the following year,	Ü
20	annually	
29	April 1 – April 30 annually Mid November* – March	
	31 of the following year,	2
	annually	
38	April 1 – April 30 annually	
	Mid November* – March	7
	31 of the following year,	,
20, 204	annually	
39, 391	April 1 – April 30 annually Mid November* – March	
	31 of the following year,	7
	annually	
40, 41, 42, 47, 421, 471	Mid November* – March	
	31 of the following year,	34
	annually	
43, 44, 45, 444	April 1 – April 30 annually	
	Mid November* – March	33
	31 of the following year, annually	
46	April 1 – April 30 annually	
10	Mid November* – March	•
	31 of the following year,	6
	annually	
48, 56, 481, 561	April 1 – April 30 annually	
	Mid November* – March	10
	31 of the following year,	
49, 57, 58, 581	annually Mid November* – March	
10, 01, 00, 001	31 of the following year,	12
	annually	
50, 500, 501	April 1 – April 30 annually	
	Mid November* – March	10
	31 of the following year,	.0
51	annually April 1 – April 30 annually	
31	Mid November* – March	
	31 of the following year,	7
	annually	
52, 53, 63, 411, 521	Mid November* – March	
	31 of the following year,	31
	annually	

Units	Seasons	Lion Harvest Limit
54, 55, 66, 67, 551	Mid November* – March	
	31 of the following year,	18
	annually	
59, 591	April 1 – April 30 annually	
,	Mid November* – March	7
	31 of the following year,	7
	annually	
60, 61, 70 west of Colo	Mid November* – March	
141, 72, 73	31 of the following year,	31
	annually	
62, 64, 65, 70 east of Colo	Mid November* – March	
141, 71, 711	31 of the following year,	48
	annually	
68, 76, 79, 82, 681, 682,	Mid November* – March	
791	31 of the following year,	16
	annually	
69, 84, 86, 691, 861	Mid November* – March	
	31 of the following year,	15
	annually	
74, 75, 77, 78, 741, 751,	Mid November* – March	
771	31 of the following year,	23
	annually	
80, 81, 83	Mid November* – March	
	31 of the following year,	18
	annually	
85, 140, 851	Mid November* – March	
	31 of the following year,	34
	annually	
87, 88, 89, 90, 91, 92, 93,	April 1 – April 30 annually	
94, 95, 96, 97, 98, 99,	Mid November* – March	
100, 101, 102, 103, 106,	31 of the following year,	5
107, 109, 111, 112, 113,	annually	9
114, 115, 116, 117, 118,		
119, 120, 121, 122, 951		
104, 105, 110	April 1 – April 30 annually	
	Mid November* – March	5
	31 of the following year,	9
	annually	
123, 124, 125, 126, 127,	April 1 – April 30 annually	
128, 129, 130, 132, 133,	Mid November* – March	
134, 135, 136, 137, 138,	31 of the following year,	25
139, 141, 142, 143, 144,	annually	
145, 146, 147		
191	April 1 – April 30 annually	
	Mid November* – March	8
	31 of the following year,	
	annually	
461	April 1 – April 30 annually	
	Mid November* – March	7
	31 of the following year,	
544	annually	
511	April 1 – April 30 annually	4

Units	Seasons	Lion Harvest Limit
	Mid November* – March	
	31 of the following year,	
	annually	
TOTAL		654

^{*} The November opening date is the day after the close of the final combined deer and elk rifle season annually.

B. Licenses and GMU Harvest Limit Status

- 1. A valid mountain lion license is required to hunt any mountain lion.
- 2. Except as provided in 33-3-106 C.R.S., it is unlawful for any person to purchase or obtain a mountain lion hunting license or hunt mountain lions unless the person obtains a mountain lion education certificate issued by the Division attesting to the person's successful completion of the Division's certified mountain lion education and identification course. Any person required to obtain such a certificate shall have the certificate on his or her person while hunting or taking mountain lion.
- 3. Prior to each hunting trip in any game management unit, but not earlier than 5:00 p.m. of the day before hunting, lion hunters must check the *Available Lion Harvest Limit Report* on the Division website or any Division office to determine which game management units have not reached the unit harvest limit and are open to hunting. It shall be unlawful to hunt in a unit after it is closed.

C. Special Restrictions

- 1. Reporting and Sealing
 - a. The taking of mountain lions by licensed hunters shall be reported to the Division within 48 hours after the taking thereof, and except as provided in these regulations, the lion shall be personally presented by the hunter for inspection and sealing within five (5) days after the taking thereof. Mountain lion heads and hides must be unfrozen when presented for inspection. If not unfrozen, the Division may retain heads and hides as necessary for thawing sufficient to extract a premolar tooth. A mandatory check report shall be completed at the time of inspection.
 - b. At the time of the mandatory check, the Division shall be authorized to extract and retain a premolar tooth.
- 2. The legal possession seal when attached to the mountain lion skull or hide shall authorize possession, transportation, tanning or mounting thereof. No fee shall be required for the inspection and issuance of a legal possession seal which shall remain attached to the skull or hide until processed. Mountain lions shall not be transported, shipped or otherwise taken out of Colorado until the hide and skull are inspected and sealed.
- 3. Lions with Kittens No person shall kill a mountain lion accompanied by one or more kittens or kill a kitten.
- 4. "Kitten" shall mean a lion with spots.

ARTICLE VIII - DEER

#243-247 VACANT

#248 - ARCHERY DEER SEASONS - ONLY LAWFUL HAND HELD BOWS MAY BE USED TO HUNT OR TAKE DEER DURING THE FOLLOWING SEASONS:

OR TAKE DEER DURING T A. Regular Seasons	TIL I OLLOWING OLA	Season Dates		
A. Regular Seasons	09/02/2022– 09/30/2022 Unless Otherwise Shown			
Unit	Hunt Code Licenses (2022 202			121)
Since	Train Godo	Antlered	Antierless	Either
		7 11110104	7.11.1011000	Sex
1	DM001O1A	1		
2	DM002O1A	7		
3, 4, 5, 14, 214, 301, 441	DE003O1A			550
6, 16, 17, 161, 171	DM006O1A	170 155		
7, 8, 9, 19, 191	DE007O1A			1000
10	DM010O1A	5		
11, 13, 22, 131, 211, 231 and				
private land portions of 12, 23,	DE011O1A			250
and 24				
12, 23 north of the White River,				
and 24 north of the North Fork	DE012O1A			100
of the White River				
15	DE015O1A			165
18, 27, 28, 37, 181, 371	DE018O1A			<u>1015</u> 1125
20	DE020O1A			300
21, 30	DM021O1A	60		
23 south of the White River,				
and 24 south of the North Fork	DE023O1A			175
of the White River				
25, 26	DE025O1A			125
29	DE029O1A			150
31, 32	DE031O1A			135
33	DE033O1A			150
34	DE034O1A			85
35, 36, 45, 361	DE035O1A			220
38	DE038O1A			200
39, 46	DE039O1A			275
40	DM040O1A	80		
41, 42, 421	DE041O1A			325
43, 47, 471	DE043O1A			225
44	DE044O1A			65
48, 56, 481, 561	DM048O1A	200		
49, 57, 58, 581	DE049O1A			330
50, 500, 501	DE050O1A			<u>200</u> 220
51	DE051O1A			130
52, 411, 521	DM052O1A	<u>130</u> 110		
53	DM053O1A	50		
54	DM054O1A	55		
55	DM055O1A	60		
59, 511, 591	DM059O1A	175		
60	DM060O1A	45		
61	DM061O1A	50		
62	DM062O1A	<u>200</u> 190		
63	DM063O1A	50		

A. Regular Seasons	Season Dates: 09/02/2022– 09/30/2022 Unless Otherwise Shown			
Unit	Hunt Code	Licenses (<u>2022</u> 2021)		21)
		Antlered	Antierless	Either Sex
64, 65	DM064O1A	<u>165</u> 140		
66	DM066O1A	65		
67	DM067O1A	65		
68, 681, 682	DM068O1A	115		
69, 84, 86, 691, 861	DE069O1A			335 290
70	DM070O1A	<u>130</u> 150		
71, 711	DM071O1A	115 <mark>135</mark>		
72, 73	DM072O1A	145 <mark>125</mark>		
74	DM074O1A	<u>90110</u>		
75, 751	DE075O1A			225
76	DM076O1A	25		
77, 78, 771	DE077O1A			300
79, 791	DM079O1A	10		
80, 81	DM080O1A	250		
82	DM082O1A	50		
85, 851 except Bosque del Oso SWA	DM085O1A	125		
140	DM140O1A	60		
201	DM201O1A	8		
391, 461	DE391O1A			125
444	DE444O1A			120
551	DM551O1A	50		
741	DE741O1A			<u>45</u> 55
851 Bosque del Oso SWA only	DM851O1A	5		
	TOTALS	<u>2811</u> 2781		7320 7415

B. Late Seasons

1. Archery – Late Season, Deer, Dates, Units (as described in Chapter 0 of these regulations), Limited Licenses.

	Hunt Code	Season Dates	Licenses (20222021)			
Unit			Antlered	Antierless	Either Sex	
		10/01/2022 - 10/28/2022				
87, 88, 89, 90, 95	DE087O1A	11/09/2022 - 11/30/2022			100	
		12/15/2022 - 12/31/2022				
		10/01/2022 - 10/28/2022				
91	DE09101A	11/09/2022 - 11/30/2022			<u>70</u> 75	
		12/15/2022 - 12/31/2022				
		10/01/2022 - 10/28/2022				
92	DE092O1A	11/09/2022 - 11/30/2022			<u>75</u> 80	
		12/15/2022 - 12/31/2022				
93, 97, 98, 100	DE093O1A	10/01/2022 - 10/28/2022				
		11/09/2022 - 11/30/2022			90	
		12/15/2022 - 12/31/2022				

Unit	Hunt Code	Season Dates	Licenses (20222021)			
			Antlered	Antierless	Either Sex	
94, 951		10/01/2022 - 10/28/2022				
	DE094O1A	11/09/2022 - 11/30/2022			150	
		12/15/2022 - 12/31/2022				
96		10/01/2022 - 10/28/2022				
	DE096O1A	11/09/2022 - 11/30/2022			110	
		12/15/2022 - 12/31/2022				
		10/01/2022 - 10/28/2022				
99	DE099O1A	11/09/2022 - 11/30/2022			60	
		12/15/2022 - 12/31/2022				
		10/01/2022 - 10/28/2022				
101, 102	DE101O1A	11/09/2022 - 11/30/2022			<u>90</u> 100	
		12/15/2022 - 12/31/2022				
		10/01/2022 - 10/28/2022				
103	DE103O1A	11/09/2022 - 11/30/2022			50	
		12/15/2022 - 12/31/2022				
		10/01/2022 - 10/28/2022				
104, 105, 106	DE104O1A	11/09/2022 - 11/30/2022			600	
		12/15/2022 - 12/31/2022				
		10/01/2022 - 10/28/2022				
107	DE107O1A	11/09/2022 - 11/30/2022			30	
		12/15/2022 - 12/31/2022				
		10/01/2022 - 10/28/2022				
109	DE109O1A	11/09/2022 - 11/30/2022			50	
		12/15/2022 - 12/31/2022				
110, 111, 118,	DE11002A	10/01/2022 - 10/28/2022			200	
119, 123, 124	DE110O2A	11/09/2022 - 12/31/2022			200	
112, 113, 114,	DE112O2A	10/01/2022 - 10/28/2022			00	
115, 120, 121	DETIZOZA	11/09/2022 - 12/31/2022			90	
	DE116O1A	10/01/2022 - 10/28/2022				
116, 117		11/09/2022 - 11/30/2022			75	
,		12/15/2022 - 12/31/2022				
122, 125, 126,		10/01/2022 - 10/28/2022				
127, 129, 130,	DE122O1A	11/09/2022 - 10/20/2022			360 325	
132, 139, 145,	DE12201A	12/15/2022 - 12/31/2022			<u>300323</u>	
146		12/13/2022 - 12/31/2022				
128, 133, 134,	DE128O2A	10/01/2022 - 10/28/2022			125	
135	DL12002A	11/09/2022 - 12/31/2022			123	
		10/01/2022 - 10/28/2022				
136, 141, 147	DE136O1A	11/09/2022 - 11/30/2022			45	
		12/15/2022 - 12/31/2022				
137, 138, 143, 144	DE137O1A	10/01/2022 - 10/28/2022			<u>25</u>	
		11/09/2022 - 11/30/2022				
		12/15/2022 - 12/31/2022				
142	DE142O2A	10/01/2022 - 11/30/2022			35	
	DETAZOZA	12/15/2022 - 12/31/2022			00	
		TOTALS			<u>2430</u> 2450	

C. Private Land Only Deer Seasons

 Archery - Deer, Dates, Units (as described in Chapter 0 of these regulations), Limited Licenses.

Unit Hunt Co		Season	Licenses (20222021)		
	Hunt Code	Dates	Antlered	Antlerless	Either Sex
 4, 13, 301 – Those portions not within Craig city limits in the following townships, ranges, and sections: T6N R90W Sections 5, 6 T6N R91W Sections 1, 2, 3 T7N R90W Sections 29, 30, 31, 32 T7N R91 W Sections 25, 26, 27, 34, 36 	DF004P5A	08/15/2022 - 09/30/2022 1		50	
 4, 13, 301 – Those portions not within Craig city limits in the following townships, ranges, and sections: T6N R90W Sections 5, 6 T6N R91W Sections 1, 2, 3 T7N R90W Sections 29, 30, 31, 32 T7N R91 W Sections 25, 26, 27, 34, 36 	DM004P5A	08/15/2022 - 09/30/2022	5		
30 – that portion south of the Highline Canal and east of West Salt Creek	DE030P5A	09/01/2022 - 10/30/2022			25
30 – that portion south of the Highline Canal and east of West Salt Creek	DF030P5A	09/01/2022 - 10/30/2022		50	
41 - Those portions bounded on the north by the Colorado River; on the east by the Orchard Mesa Canal and 38 Rd; on the south by the #2 Orchard Mesa Canal; and on the west by the 28 Rd alignment.	DE041P5A	09/01/2022 - 12/30/2022			<u>100</u> 75
41 - Those portions bounded on the north by the Colorado River; on the east by the Orchard Mesa Canal and38 Rd; on the south by the #2 Orchard Mesa Canal; and on the west by the 28 Rd alignment.	DF041P5A	09/01/2022 - 12/30/2022		<u>75</u> 50	
83	DM083P1A	09/02/2022 - 09/30/2022	<u>10</u> 7		
		TOTALS	<u>15</u> 12	<u>175</u> 150	<u>125</u> 100

D. Whitetail Only Deer Seasons

1. Archery - Deer, Dates, Units (as described in Chapter 0 of these regulations), Limited Licenses.

Unit	Hunt Code	Sassan Datas	Licenses (20222021)		
Offic	Hulli Code	Season Dates	Antlered	Antlerless	Either Sex
103	DF103O3A	10/01/2022 - 10/28/2022 11/09/2022 - 11/30/2022 12/15/2022 - 12/31/2022		20	
104, 105, 106	DE104O3A	10/01/2022 - 10/28/2022 11/09/2022 - 11/30/2022 12/15/2022 - 12/31/2022			50
107	DE107O3A	10/01/2022 - 10/28/2022 11/09/2022 - 11/30/2022 12/15/2022 - 12/31/2022			30
107	DF107O3A	10/01/2022 - 10/28/2022 11/09/2022 - 11/30/2022 12/15/2022 - 12/31/2022		20	
109	DE109O3A	10/01/2022 - 10/28/2022 11/09/2022 - 11/30/2022 12/15/2022 - 12/31/2022			30
109	DF109O3A	10/01/2022 - 10/28/2022 11/09/2022 - 11/30/2022 12/15/2022 - 12/31/2022		20	
110, 111, 118, 119, 123, 124	DE110O4A	10/01/2022 - 10/28/2022 11/09/2022 - 12/31/2022			200
110, 111, 118, 119, 123, 124	DF110O4A	10/01/2022 - 10/28/2022 11/09/2022 - 12/31/2022		50	
112, 113, 114, 115, 120, 121	DE112O4A	10/01/2022 - 10/28/2022 11/09/2022 - 12/31/2022			80
112, 113, 114, 115, 120, 121	DF112O4A	10/01/2022 - 10/28/2022 11/09/2022 - 12/31/2022		50	
116, 117	DE116O3A	10/01/2022 - 10/28/2022 11/09/2022 - 11/30/2022 12/15/2022 - 12/31/2022			100

Unit	Hunt Code	Season Dates	Licenses (202222021)) 21)
Offic	Tiulit Code	Jeason Dates	Antlered	Antlerless	Either Sex
116, 117	DF116O3A	10/01/2022 - 10/28/2022 11/09/2022 - 11/30/2022 12/15/2022 - 12/31/2022		30	
122, 125, 126, 127, 129, 130, 132, 139, 145, 146	DE122O3A	10/01/2022 - 10/28/2022 11/09/2022 - 11/30/2022 12/15/2022 - 12/31/2022			120
122, 125, 126, 127, 129, 130, 132, 139, 145, 146	DF122O3A	10/01/2022 - 10/28/2022 11/09/2022 - 11/30/2022 12/15/2022 - 12/31/2022		100	
128, 133, 134, 135	DE128O4A	10/01/2022 - 10/28/2022 11/09/2022 - 12/31/2022			50
128, 133, 134, 135	DF128O4A	10/01/2022 - 10/28/2022 11/09/2022 - 12/31/2022		30	
136, 141, 147	DE136O3A	10/01/2022 - 10/28/2022 11/09/2022 - 11/30/2022 12/15/2022 - 12/31/2022			30
136, 141, 147	DF136O3A	10/01/2022 - 10/28/2022 11/09/2022 - 11/30/2022 12/15/2022 - 12/31/2022		10	
		TOTALS		<u>330</u> 375	<u>690</u> 730

#249 - MUZZLE LOADING FIREARMS (RIFLE AND SMOOTHBORE MUSKET) DEER SEASON - ONLY LAWFUL MUZZLE-LOADING FIREARMS MAY BE USED TO HUNT OR TAKE DEER DURING THE FOLLOWING SEASONS:

A. Regular Seasons

Α.	ixeguiai	Seasons				
Muzzle-loading, Deer, Dates, Units (as described in Chapter 0 of these regulations), Limited Licenses.						
				Season Dates:		
		09/10/2022 - 09/18/2022				
			Unless Otherwise Shown			
11.4		Unit	Humt Code	Licenses (20222221)		
		Offic	Hunt Code	Antlered	Antlerless	
1			DM001O1M	1		
2			DM002O1M 7			
3, 4,	5, 14, 214	, 301, 441	DM003O1M	100		

Muzzle-loading, Deer, Dates, Units (as described in Chapter 0 of these regulations), Limited Licenses.				
	Season Dates: 09/10/2022 – 09/18/2022 Unless Otherwise Shown			
Unit	Hunt Code	Licenses (<u>20222021)</u>	
Onit	nuiit code	Antlered	Antlerless	
3, 4, 5, 14, 214, 301, 441	DF003O1M		75	
6, 16, 17, 161, 171	DM006O1M	<u>105</u> 95		
7, 8, 9, 19, 191	DM007O1M	550		
7, 8, 9, 19, 191	DF007O1M		275	
10	DM010O1M	5		
11, 13, 22, 131, 211, 231 and private land portions of 12, 23, and 24	DM011O1M	150		
11, 13, 22, 131, 211, 231 and private land portions of 12, 23, and 24	DF011O1M		25	
12, 23 north of the White River, and 24 north of the North Fork of the White River	DM012O1M	50		
12, 23 north of the White River, and 24 north of the North Fork of the White River	DF012O1M		25	
15	DM015O1M	140		
15	DF015O1M		25	
18, 27, 28, 37, 181, 371	DM018O1M	<u>575</u> 640		
18, 27, 28, 37, 181, 371	DF018O1M		460	
20	DM020O1M	100		
20	DF020O1M		20	
21, 30	DM021O1M	25		
23 south of the White River, and 24 south of the North Fork of the White River	DM023O1M	75		
23 south of the White River, and 24 south of the North Fork of the White River	DF023O1M		25	
25, 26	DM025O1M	95		
25, 26	DF025O1M		25	
29	DM029O1M	60		
29	DF029O1M		50	
31, 32	DM031O1M	100		
33	DM033O1M	150		
33	DF033O1M		10	
34	DM034O1M	95		
34	DF034O1M		25	
35, 36, 45, 361	DM035O1M	245		
35, 36, 45, 361	DF035O1M		40	
38	DM038O1M	50		
38	DF038O1M		20	
39, 46	DM039O1M	150	=-	
39, 46	DF039O1M	. 50	25	
40	DM040O1M	35		
41, 42, 421	DM041O1M	250		
41, 42, 421	DF041O1M		10	
43, 47, 471	DM043O1M	200		
43, 47, 471	DF043O1M		10	
43, 47, 471 – Youth only	DF043K1M		10	
44	DM044O1M	50		
44	DF044O1M		20	
	,			

Muzzle-loading, Deer, Dates, Units (as described in Chapter 0 of these regulations), Limited Licenses.					
regulations), Elimited Electise	09	Season Dates: 09/10/2022 – 09/18/2022 Unless Otherwise Shown			
Unit	Hunt Code	Licenses (2			
		Antlered	Antlerless		
48, 56, 481, 561	DM048O1M	100			
48, 56, 481, 561	DF048O1M		10		
49, 57, 58, 581	DM049O1M	150			
49, 57, 58, 581	DF049O1M		25		
50, 500, 501	DM050O1M	<u>90</u> 110			
51	DM051O1M	50			
51	DF051O1M		15		
52, 411, 521	DM052O1M	<u>80</u> 60			
53	DM053O1M	20			
54	DM054O1M	50			
55	DM055O1M	50			
59, 511, 591	DM059O1M	60			
59, 511, 591	DF059O1M		30		
60	DM060O1M	10			
61	DM061O1M	20			
62	DM062O1M	<u>100</u> 75			
63	DM063O1M	25			
64, 65	DM064O1M	<u>85</u> 60			
66	DM066O1M	65			
67	DM067O1M	60			
68, 681, 682	DM068O1M	115			
69, 84, 86, 691, 861	DM069O1M	<u>230</u> 200			
69, 84, 86, 691, 861	DF069O1M		50		
70	DM070O1M	<u>75</u> 90			
71, 711	DM071O1M	65 75			
72, 73	DM072O1M	120 105			
74	DM074O1M	75 95			
75, 751	DM075O1M	195			
75, 751	DF075O1M		20 10		
76	DM076O1M	20			
77, 78, 771	DM077O1M	205			
77, 78, 771	DF077O1M		<u>30</u> 45		
79, 791	DM079O1M	25			
80, 81	DM080O1M	200			
82	DM082O1M	60			
85, 851 except Bosque del Oso SWA	DM085O1M	35			
140	DM140O1M	20			
201	DM201O1M	8			
391, 461	DM391O1M	25			
391, 461	DF391O1M		10		
444	DM444O1M	60			
444	DF444O1M		25		
501	DF501O1M		25		
551	DM551O1M	50			
741	DM741O1M	20 25			
741	DF741O1M		10		
851 Bosque del Oso SWA only	DM851O1M	5			

Muzzle-loading, Deer, Dates, Units (as described in Chapter 0 of these regulations), Limited Licenses.				
	Season Dates: 09/10/2022 – 09/18/2022 Unless Otherwise Shown			
Unit	Hunt Code	Licenses (2 Antlered	2022 <mark>2021</mark>) Antierless	
TOTALS			14251400	

B. Eastern Plains Season (East of I-25)

Muzzle-loading – Eastern Plains Season, Deer, Dates, Units (as described in Chapter 0 of these regulations), Limited Licenses.				
Unit		Season Dates: 0/08/2022 -10/16/nless Otherwise S	2022	
		1	(2022 2021)	
	Hunt Code	Antlered	Antierless	
87, 88, 89, 90, 95	DM087O2M	40		
87, 88, 89, 90, 95	DF087O2M		50	
91	DM091O2M	25		
91	DF091O2M		30	
92	DM092O2M	25		
92	DF092O2M		30	
93, 97, 98, 100	DM093O2M	40		
93, 97, 98, 100	DF093O2M		40	
94	DM094O2M	15		
94	DF094O2M		15	
96	DM096O2M	35		
96	DF096O2M		30	
99	DM099O2M	40		
99	DF099O2M		50	
101, 102	DM101O2M	<u>50</u> 60		
101, 102	DF101O2M		<u>40</u> 50	
103	DM103O2M	25		
103	DF103O2M		25	
104, 105, 106	DM104O2M	<u>85</u> 75		
104, 105, 106	DF104O2M		25	
107, 112, 113, 114, 115, 120, 121	DM107O2M	90		
107, 112, 113, 114, 115, 120, 121	DF107O2M		30	
109	DM109O2M	30		
109	DF109O2M		20	
110, 111, 118, 119, 123, 124	DM110O2M	80		
110, 111, 118, 119, 123, 124	DF110O2M		15	
116, 117	DM116O2M	100		
116, 117	DF116O2M		10	
122, 125, 126, 127, 129, 130, 132, 139, 145, 146	DM122O2M	35		
122, 125, 126, 127, 129, 130, 132, 139, 145, 146	DF122O2M		30	
128, 133, 134, 135, 136, 141, 147	DM128O2M	25		
128, 133, 134, 135, 136, 141, 147	DF128O2M		10	
137, 138, 143, 144	DM137O2M	<u>15</u>		
137, 138, 143, 144	DF137O2M		<u>10</u>	

Muzzle-loading – Eastern Plains Season, Deer, Dates, Units (as described in Chapter 0 of these regulations), Limited Licenses.				
Unit	Season Dates: 10/08/2022 -10/16/2022 Unless Otherwise Shown			
	Hunt Code	Licenses (20222021)		
		Antlered	Antlerless	
142	DM142O2M	15		
142	DF142O2M		15	
951	DM951O2M 15			
951	DF951O2M 15			
TOTALS		785	<u>490505</u>	

Private Land Only Deer Seasons C.

1. Muzzle-loading - Deer, Dates, Units (as described in Chapter 0 of these

regulations), Limited Licenses.

			Lic	enses (<u>202220</u>	1 21)
Unit	Hunt Code	Season Dates	Antlered	Antierless	Either Sex
83	DM083P1M	09/10/2022 - 09/18/2022	<u>10</u> 8		
		TOTAL	<u>10</u> 8		

D. **Whitetail Only Deer Seasons**

Muzzle-loading - Deer, Dates, Units (as described in Chapter 0 of these 1. regulations), Limited Licenses.

Unit	Season Dates: 10/08/2022 – 10/16/2022 Antlerless		Season Dates: 10/08/2022 – 10/16/2022 Either-sex		
	Hunt Code	Licenses (2021 2022)	Hunt Code	Licenses (2021 2022)	
104, 105, 106	DF104O3M	45	DE104O3M	15	
107, 112, 113, 114, 115, 120, 121	DF107O3M	15	DE107O3M	80	
109	DF109O3M	20	DE109O3M	35	
110, 111, 118, 119, 123, 124	DF110O3M	45	DE110O3M	100	
116, 117	DF116O3M	15	DE116O3M	100	
122, 125, 126, 127, 129, 130, 132, 139, 145, 146	DF122O3M	10	DE122O3M	60	
128, 133, 134, 135, 136, 141, 147	DF128O3M	20	DE128O3M	10	
TOTALS		<u>170</u> 180		<u>400</u> 4 20	

#250 - RIFLE AND ASSOCIATED METHODS DEER SEASONS - ANY LAWFUL METHOD OF TAKE **PERMITTED**

A. Early Seasons

1. Early Rifle Season, Deer, Dates, Units (as described in Chapter 0 of these regulations). Limited Licenses.

regulations), Limited Licenses.						
Unit	Hunt Code	Season		(2021 2022)		
	Traine Gode	Dates	Antlered	Antierless		
That portion of GMU 6 above 10,000 feet elevation and GMU 7 within the Rawah	DM006E1R	09/10/2022	2045			
Wilderness area	DIVIOUSETR	- 09/18/2022	<u>20</u> 15			
White the SS area		09/29/2022				
	DMOOOEOD	-	4540			
6	DM006E2R	10/07/2022	<u>45</u> 40			
There were a COMULE 40, 04, 05, 00, and		09/03/2022				
Those portions of GMUs 12, 24, 25, 26, and 231 within the Flat Tops Wilderness Area	DM012E1R	- 09/11/2022	10			
201 Within the Flat Tops Wilderness Area		09/11/2022				
		09/10/2022				
Those portions of GMUs 14, 16, and 161	DM014E1R	-	50			
within the Mt. Zirkel Wilderness Area	DIVIOTAL IT	09/18/2022	30			
		09/29/2022				
		09/29/2022				
16	DM016E1R	10/07/2022	<u>50</u> 4 5			
		09/29/2022				
17	DM017E1R	-	<u>50</u> 4 5			
		10/07/2022	_			
		09/10/2022				
That portion of GMU 36 within the Eagles	DM036E4D	-	10			
Nest Wilderness Area.	DM036E1R	09/18/2022	10			
		00/40/0000				
That portion of GMU 43 within the Maroon		09/10/2022				
Bells-Snowmass Wilderness area	DM043E1R	09/18/2022	40			
Deno Griewinges Wilderriess area		00/10/2022				
		09/10/2022				
Those portions of GMUs 44, 45, and 444	DM044E1R	-	15			
within the Holy Cross Wilderness Area		09/18/2022				
		09/10/2022				
That portion of GMU 47 within the Hunter-	DM047E4D	-	40			
Fryingpan Wilderness Area	DM047E1R	09/18/2022	40			
Those portions of CMUs 49, 56, 494, 564		09/10/2022				
Those portions of GMUs 48, 56, 481, 561 above timberline	DM048E1R	- 09/18/2022	20			
abovo timboriino		00/10/2022				
		09/10/2022				
That portion of GMU 65 above 11,000 feet	DM065E1R		25			
elevation	DIVIOUS IT	09/18/2022	20			
		09/03/2022				
That portion of GMU 74 above timberline	DM074E1R	-	<u>30</u> 35			
	1	l				

Unit	Hunt Code	Season	Licenses	(2021 <u>2022</u>)
Offic	Hulli Code	Dates	Antlered	Antierless
		09/11/2022		
		09/10/2022		
Those portions of GMUs 82, 86, and 861 above timberline	DM082E1R	09/18/2022	40	
		09/29/2022		
161	DM161E1R	10/07/2022	<u>55</u> 50	
		09/29/2022		
171	DM171E1R	- 10/07/2022	<u>45</u> 40	
		09/10/2022		
471	DM471E1R	- 09/18/2022	35	
	TOTAL	<u>580</u> 555		

B. Regular Rifle Deer Seasons

1. Combined over the counter white-tailed rifle deer seasons, Dates, Units (as described in Chapter 0 of these regulations).

Unit	Hunt Code	Season	Lic	enses (2021	<u>2022</u>)
Onit	Hullt Code	Dates	Antlered	Antlerless	Either Sex
48, 49, 56, 57, 58, 59, 69, 84, 85, 86, 140, 481, 511, 561, 581, 591, 691, 851 except Bosque del Oso SWA, 861 Available for purchase at CPW offices only	DE048U6R	12/01/2022 - 12/31/2022			Unlimited

C. Regular Rifle Deer Seasons

1. Combined rifle deer seasons, Dates, Units (as described in Chapter 0 of these regulations), Limited Licenses.

Unit(s)	Season Dates	Sex	Hunt Code	Licenses (2021 202 <u>2</u>)	Float Total (2021 2 <u>022</u>)	Total Licenses (2021 202 <u>2</u>)
1	10/29/2022 - 11/06/2022	Antlered	DM00102R	11		16
	11/12/2022 - 11/18/2022	Antlered	DM00103R	5		
2	10/29/2022 - 11/06/2022	Antlered	DM002O2R	20		40
	11/12/2022 - 11/18/2022	Antlered	DM002O3R	20		
3, 301	10/29/2022 - 11/06/2022	Antlered	DM003O2R	800		1975
, , , , ,	11/12/2022 - 11/18/2022	Antlered	DM003O3R	1100		1373

Unit(s)	Season Dates	Sex	Hunt Code	Licenses (2021 202 <u>2</u>)	Float Total (2021 2 <u>022</u>)	Total Licenses (2021 202 <u>2</u>)
	11/23/2022 - 11/27/2022	Antlered	DM003O4R	75		
	10/29/2022 - 11/06/2022	Antlerless	DF003O2R	240		
	11/12/2022 - 11/18/2022	Antlerless	DF003O3R	540		780
4 - That portion bounded on N by WY; on E by Moffat CR 1; on S by Moffat CR 38; on W by Colo. 13/789.	11/23/2022 - 11/27/2022	Antlerless	DF004S4R	50		50
	10/29/2022 - 11/06/2022	Antlered	DM004O2R	300		600
	11/12/2022 - 11/18/2022	Antlered	DM004O3R	250		
4, 14, 214, 441	11/23/2022 - 11/27/2022	Antlered	DM004O4R	50		
	10/29/2022 - 11/06/2022	Antlerless	DF004O2R	445		045
	11/12/2022 - 11/18/2022	Antlerless	DF004O3R	200		645
	10/29/2022 - 11/06/2022	Antlered	DM005O2R	50		
	11/12/2022 - 11/18/2022	Antlered	DM005O3R	15		75
5	11/23/2022 - 11/27/2022	Antlered	DM005O4R	10		
	10/29/2022 - 11/06/2022	Antlerless	DF005O2R	90		110
	11/12/2022 - 11/18/2022	Antlerless	DF005O3R	20		110
6	10/29/2022 - 11/06/2022	Antlered	DM006O2R	<u>40</u> 35		7060
6	11/12/2022 - 11/18/2022	Antlered	DM006O3R	<u>30</u> 25		<u>70</u> 60
6, 16, 17, 161, 171	11/23/2022 - 11/27/2022	Antlered	DM006O4R	<u>25</u> 20		<u>25</u> 20
	10/29/2022 - 11/06/2022	Antlered	DM007O2R	400		
7 0	11/12/2022 - 11/18/2022	Antlered	DM007O3R	300		870
7, 8	11/23/2022 - 11/27/2022	Antlered	DM007O4R	170		
	10/29/2022 - 11/06/2022	Antlerless	DF007O2R	200		370

Unit(s)	Season Dates	Sex	Hunt Code	Licenses (2021202 2)	Float Total (2021 2 022)	Total Licenses (2021 202 <u>2</u>)
	11/12/2022 - 11/18/2022	Antlerless	DF007O3R	170		
	10/29/2022 - 11/06/2022	Antlerless	DF009O2R	150		
9, 19, 191	11/12/2022 - 11/18/2022	Antlerless	DF009O3R	125		275
40	10/29/2022 - 11/06/2022	Antlered	DM010O2R	30		50
10	11/12/2022 - 11/18/2022	Antlered	DM010O3R	20		50
11 – That portion bounded on N by Colo. 318 and U.S. 40; on E by Deception Creek-Strawberry Creek Rd. (Moffat CR 57).; on S by Moffat CR 23 and U.S. 40; on W by Twelvemile Gulch Rd., Moffat CR 25, Yampa River and Little Snake River.	11/23/2022 - 11/27/2022	Antlerless	DF011S4R	50		50
	10/29/2022 - 11/06/2022	Antlered	DM01102R	500		
	11/12/2022 - 11/18/2022	Antlered	DM01103R	750		1305
11, 211	11/23/2022 - 11/27/2022	Antlered	DM01104R	55		
	10/29/2022 - 11/06/2022	Antlerless	DF01102R	250		500
	11/12/2022 - 11/18/2022	Antlerless	DF01103R	250		300
	10/29/2022 - 11/06/2022	Antlered	DM012O2R	950		
12, 13, 23,	11/12/2022 - 11/18/2022	Antlered	DM012O3R	800		1805
24	11/23/2022 - 11/27/2022	Antlered	DM012O4R	55		
	10/29/2022 - 11/06/2022	Antlerless	DF012O2R	250		500

Unit(s)	Season Dates	Sex	Hunt Code	Licenses (2021 202 <u>2</u>)	Float Total (2021 2 022)	Total Licenses (2021 202 2)
	11/12/2022 - 11/18/2022	Antlerless	DF012O3R	250		
	10/29/2022 - 11/06/2022	Antlered	DM015O2R	570		
	11/12/2022 - 11/18/2022	Antlered	DM015O3R	370		985
15	11/23/2022 - 11/27/2022	Antlered	DM015O4R	45		
	10/29/2022 - 11/06/2022	Antlerless	DF015O2R	110		470
	11/12/2022 - 11/18/2022	Antlerless	DF015O3R	60		170
40	10/29/2022 - 11/06/2022	Antlered	DM016O2R	<u>40</u> 35		0050
16	11/12/2022 - 11/18/2022	Antlered	DM016O3R	<u>20</u> 15		<u>60</u> 50
47	10/29/2022 - 11/06/2022	Antlered	DM017O2R	<u>3025</u>		5040
17	11/12/2022 - 11/18/2022	Antlered	DM017O3R	<u>20</u> 15		<u>50</u> 4 0
	10/29/2022 - 11/06/2022	Antlered	DM018O2R	<u>1455</u> 1615		
	11/12/2022 - 11/18/2022	Antlered	DM018O3R	<u>1105</u> 1225		<u>2770</u> 3075
18, 28, 37, 371	11/23/2022 - 11/27/2022	Antlered	DM018O4R	<u>210</u> 235		
	10/29/2022 - 11/06/2022	Antlerless	DF018O2R	925		4000
	11/12/2022 - 11/18/2022	Antlerless	DF018O3R	875		1800
	10/29/2022 - 11/06/2022	Antlered	DM019O2R	535		
19, 191	11/12/2022 - 11/18/2022	Antlered	DM019O3R	615		1430
	11/23/2022 - 11/27/2022	Antlered	DM019O4R	280		
	10/29/2022 - 11/06/2022	Antlered	DM020O2R	200		
	11/12/2022 - 11/18/2022	Antlered	DM020O3R	<u>210</u> 200		<u>655</u> 625
20	11/23/2022 - 11/27/2022	Antlered	DM020O4R	<u>245</u> 225		
20	10/29/2022 - 11/06/2022	Antlerless	DF020O2R	10		
	11/12/2022 - 11/18/2022	Antlerless	DF020O3R	10		30
	11/23/2022 - 11/27/2022	Antlerless	DF020O4R	10		
21	10/29/2022 - 11/06/2022	Antlered	DM021O2R	310		395

Unit(s)	Season Dates	Sex	Hunt Code	Licenses (2021202 2)	Float Total (2021 2 022)	Total Licenses (2021 202 2)
	11/12/2022 - 11/18/2022	Antlered	DM02103R	85		
	10/29/2022 - 11/06/2022	Antlered	DM022O2R	300		
	11/12/2022 - 11/18/2022	Antlered	DM022O3R	275		600
22	11/23/2022 - 11/27/2022	Antlered	DM022O4R	25		
	10/29/2022 - 11/06/2022	Antlerless	DF022O2R	<u>125</u> 250		075500
	11/12/2022 - 11/18/2022	Antlerless	DF022O3R	<u>150</u> 250		<u>275</u> 500
	10/29/2022 - 11/06/2022	Antlered	DM025O2R	570		
	11/12/2022 - 11/18/2022	Antlered	DM025O3R	380		1025
25, 26	11/23/2022 - 11/27/2022	Antlered	DM025O4R	75		
	10/29/2022 - 11/06/2022	Antlerless	DF025O2R	70		440
	11/12/2022 - 11/18/2022	Antlerless	DF025O3R	70		140
	10/29/2022 - 11/06/2022	Antlered	DM027O2R	<u>375</u> 415		
	11/12/2022 - 11/18/2022	Antlered	DM027O3R	<u>340</u> 380		<u>780</u> 865
27, 181	11/23/2022 - 11/27/2022	Antlered	DM027O4R	<u>65</u> 70		
	10/29/2022 - 11/06/2022	Antlerless	DF027O2R	270		505
	11/12/2022 - 11/18/2022	Antlerless	DF027O3R	255		525
	10/29/2022 - 11/06/2022	Antlered	DM029O2R	200		
	11/12/2022 - 11/18/2022	Antlered	DM029O3R	150		500
00	11/23/2022 - 11/27/2022	Antlered	DM029O4R	150		
29	10/29/2022 - 11/06/2022	Antlerless	DF029O2R	50		
	11/12/2022 - 11/18/2022	Antlerless	DF029O3R	50		150
	11/23/2022 - 11/27/2022	Antlerless	DF029O4R	50		
	10/29/2022 - 11/06/2022	Antlered	DM030O2R	100		455
30	11/12/2022 - 11/18/2022	Antlered	DM030O3R	55		155
	10/29/2022 - 11/06/2022	Antlerless	DF030O2R	10		20
	11/12/2022 - 11/18/2022	Antlerless	DF030O3R	10		20

Unit(s)	Season Dates	Sex	Hunt Code	Licenses (2021202 2)	Float Total (2021 2 022)	Total Licenses (2021 202 <u>2</u>)
	10/29/2022 - 11/06/2022	Antlered	DM031O2R	<u>200</u> 170		
31, 32	11/12/2022 - 11/18/2022	Antlered	DM03103R	<u>250</u> 230		<u>450</u> 4 00
	10/29/2022 - 11/06/2022	Antlered	DM033O2R	450		
33	11/12/2022 - 11/18/2022	Antlered	DM033O3R	450		930
	11/23/2022 - 11/27/2022	Antlered	DM033O4R	30		
	10/29/2022 - 11/06/2022	Antlered	DM034O2R	275		
	11/12/2022 - 11/18/2022	Antlered	DM034O3R	220		550
34	11/23/2022 - 11/27/2022	Antlered	DM034O4R	55		
	10/29/2022 - 11/06/2022	Antlerless	DF034O2R	25		FO
	11/12/2022 - 11/18/2022	Antlerless	DF034O3R	25		50
	10/29/2022 - 11/06/2022	Antlered	DM035O2R	915		
	11/12/2022 - 11/18/2022	Antlered	DM035O3R	640		1580
35, 36, 45, 361	11/23/2022 - 11/27/2022	Antlered	DM035O4R	25		
	10/29/2022 - 11/06/2022	Antlerless	DF035O2R	110		470
	11/12/2022 - 11/18/2022	Antlerless	DF035O3R	60		170
	10/29/2022 - 11/06/2022	Antlered	DM038O2R	150		
	11/12/2022 - 11/18/2022	Antlered	DM038O3R	150		460
20	11/23/2022 - 11/27/2022	Antlered	DM038O4R	160		
38	10/29/2022 - 11/06/2022	Antlerless	DF038O2R	25		
	11/12/2022 - 11/18/2022	Antlerless	DF038O3R	25		75
	11/23/2022 - 11/27/2022	Antlerless	DF038O4R	25		
	10/29/2022 - 11/06/2022	Antlered	DM039O2R	225		
39, 46	11/12/2022 - 11/18/2022	Antlered	DM039O3R	175		525
	11/23/2022 - 11/27/2022	Antlered	DM039O4R	125		
	10/29/2022 - 11/06/2022	Antlerless	DF039O2R	35		105

Unit(s)	Season Dates	Sex	Hunt Code	Licenses (2021 202 <u>2</u>)	Float Total (2021 2 <u>022</u>)	Total Licenses (2021 202 <u>2</u>)
	11/12/2022 - 11/18/2022					
		Antlerless	DF039O3R	35		
	11/23/2022 - 11/27/2022	Antlerless	DF039O4R	35		
	10/29/2022 - 11/06/2022	Antlered	DM040O2R	135		
40	11/12/2022 - 11/18/2022	Antlered	DM040O3R	110		255
	11/23/2022 - 11/27/2022	Antlered	DM040O4R	10		
	10/29/2022 - 11/06/2022	Antlered	DM041O2R	1000		1400
41, 42, 421	11/12/2022 - 11/18/2022	Antlered	DM04103R	400		1400
11, 12, 121	10/29/2022 - 11/06/2022	Antlerless	DF041O2R	10		
	11/12/2022 - 11/18/2022	Antlerless	DF04103R	10		20
	10/29/2022 - 11/06/2022	Antlered	DM043O2R	405		605
	11/12/2022 - 11/18/2022	Antlered	DM043O3R	175		
43, 47, 471	11/23/2022 - 11/27/2022	Antlered	DM043O4R	25		
	10/29/2022 - 11/06/2022	Antlerless	DF043O2R	10		20
	11/12/2022 - 11/18/2022	Antlerless	DF043O3R	10		20
43, 47, 471 -	10/29/2022 - 11/06/2022	Antlerless	DF043K2R	10		20
Youth Only	11/12/2022 - 11/18/2022	Antlerless	DF043K3R	10		20
	10/29/2022 - 11/06/2022	Antlered	DM044O2R	65		
	11/12/2022 - 11/18/2022	Antlered	DM044O3R	20		105
44	11/23/2022 - 11/27/2022	Antlered	DM044O4R	20		
	10/29/2022 - 11/06/2022	Antlerless	DF044O2R	35		FO
	11/12/2022 - 11/18/2022	Antlerless	DF044O3R	15		50
48, 56, 481,	10/29/2022 - 11/06/2022	Antlered	DM048O2R	320		F40
561	11/12/2022 - 11/18/2022	Antlered	DM048O3R	220		540
49, 57, 58,	10/29/2022 - 11/06/2022	Antlered	DM049O2R	800	44	1350
581	11/12/2022 - 11/18/2022	Antlered	DM049O3R	550		1330

Unit(s)	Season Dates	Sex	Hunt Code	Licenses (2021202 2)	Float Total (2021 2 022)	Total Licenses (2021 202 2)
40.57	10/29/2022 - 11/06/2022	Antlerless	DF049O2R	10		
49, 57	11/12/2022 - 11/18/2022	Antlerless	DF049O3R	10		20
FO FOO FOA	10/29/2022 - 11/06/2022	Antlered	DM050O2R	<u>225</u> 275		405505
50, 500, 501	11/12/2022 - 11/18/2022	Antlered	DM050O3R	<u>200</u> 250		<u>425</u> 525
	10/29/2022 - 11/06/2022	Antlered	DM05102R	90		
51	11/12/2022 - 11/18/2022	Antlered	DM05103R	90		230
	11/23/2022 - 11/27/2022	Antlered	DM051O4R	50		
	10/29/2022 - 11/06/2022	Antlered	DM052O2R	<u>500</u> 4 00		
52, 411, 521	11/12/2022 - 11/18/2022	Antlered	DM052O3R	<u>200</u> 180		<u>735</u> 605
	11/23/2022 - 11/27/2022	Antlered	DM052O4R	<u>35</u> 25		
	10/29/2022 - 11/06/2022	Antlered	DM053O2R	115		200
53	11/12/2022 - 11/18/2022	Antlered	DM053O3R	75		
	11/23/2022 - 11/27/2022	Antlered	DM053O4R	10		
	10/29/2022 - 11/06/2022	Antlered	DM054O2R	<u>355</u> 400		
	11/12/2022 - 11/18/2022	Antlered	DM054O3R	<u>75</u> 60		<u>445</u> 4 75
54	11/23/2022 - 11/27/2022	Antlered	DM054O4R	15		
	10/29/2022 - 11/06/2022	Antlerless	DF054O2R	<u>25</u>		<u>75</u>
	11/12/2022 - 11/18/2022	Antlerless	DF054O3R	<u>50</u>		<u>10</u>
	10/29/2022 - 11/06/2022	Antlered	DM055O2R	245		
	11/12/2022 - 11/18/2022	Antlered	DM055O3R	100		365
55	11/23/2022 - 11/27/2022	Antlered	DM055O4R	20		
	10/29/2022 - 11/06/2022	Antlerless	DF055O2R	<u>175</u> 160		265240
	11/12/2022 - 11/18/2022	Antlerless	DF055O3R	<u>90</u> 80		<u>265</u> 240
58, 581	10/29/2022 - 11/06/2022	Antlerless	DF058O2R	10		20
30, 301	11/12/2022 - 11/18/2022	Antlerless	DF058O3R	10		20
59, 511	10/29/2022 - 11/06/2022	Antlered	DM059O2R	175		250

Unit(s)	Season Dates	Sex	Hunt Code	Licenses (2021 202 <u>2</u>)	Float Total (2021 2 022)	Total Licenses (2021 202 2)
	11/12/2022 - 11/18/2022	Antlered	DM059O3R	75		
	10/29/2022 - 11/06/2022	Antlered	DM060O2R	65		
60	11/12/2022 - 11/18/2022	Antlered	DM060O3R	65		135
	11/23/2022 - 11/27/2022	Antlered	DM060O4R	5		
04	10/29/2022 - 11/06/2022	Antlered	DM061O2R	90		400
61	11/12/2022 - 11/18/2022	Antlered	DM06103R	90		180
00	10/29/2022 - 11/06/2022 Antlered DM062O2R 410	410		700		
62	11/12/2022 - 11/18/2022	Antlered	DM062O3R	370		780
	10/29/2022 - 11/06/2022	Antlered	DM063O2R	95		
63	11/12/2022 - 11/18/2022	Antlered	DM063O3R	75		180
	11/23/2022 - 11/27/2022	Antlered	DM063O4R	10		
	10/29/2022 - 11/06/2022	Antlered	DM064O2R	<u>400</u> 4 50		
64, 65	11/12/2022 - 11/18/2022	Antlered	DM064O3R	<u>275</u> 300		<u>695</u> 770
	11/23/2022 - 11/27/2022	Antlered	DM064O4R	20		
	10/29/2022 - 11/06/2022	Antlered	DM066O2R	<u>185</u> 220		
	11/12/2022 - 11/18/2022	Antlered	DM066O3R	<u>45</u> 55		<u>250</u> 295
66	11/23/2022 - 11/27/2022	Antlered	DM066O4R	20		
	10/29/2022 - 11/06/2022	Antlerless	DF066O2R	<u>90</u> 85		140120
	11/12/2022 - 11/18/2022	Antlerless	DF066O3R	<u>50</u> 4 5		<u>140</u> 130
	10/29/2022 - 11/06/2022	Antlered	DM067O2R	<u>185220</u>		
	11/12/2022 - 11/18/2022	Antlered	DM067O3R	<u>45</u> 55		<u>250</u> 295
67	11/23/2022 - 11/27/2022	Antlered	DM067O4R	20		
	10/29/2022 - 11/06/2022	Antlerless	DF067O2R	<u>105</u> 95		170455
	11/12/2022 - 11/18/2022	Antlerless	DF067O3R	<u>65</u> 60		<u>170</u> 155
68, 681, 682	10/29/2022 - 11/06/2022	Antlered	DM068O2R	320		555

Unit(s)	Season Dates	Sex	Hunt Code	Licenses (2021202 2)	Float Total (2021 2 022)	Total Licenses (2021 202 2)
	11/12/2022 - 11/18/2022	Antlered	DM068O3R	220		
	11/23/2022 - 11/27/2022	Antlered	DM068O4R	15		
	10/29/2022 - 11/06/2022	Antlered	DM069O2R	<u>565</u> 490		
69, 84, 86, 691, 861	11/12/2022 - 11/18/2022	Antlered	DM069O3R	<u>330</u> 300		<u>935</u> 830
,	11/23/2022 - 11/27/2022	Antlered	DM069O4R	40		
	10/29/2022 - 11/06/2022	Antlered	DM070O2R	<u>345</u> 405		
70	11/12/2022 - 11/18/2022	Antlered	DM070O3R	<u>345</u> 405		<u>750</u> 880
	11/23/2022 - 11/27/2022	Antlered	DM070O4R	<u>60</u> 70		
	10/29/2022 - 11/06/2022	Antlered	DM071O2R	<u>305</u> 360		
71, 711	11/12/2022 - 11/18/2022	Antlered	DM07103R	<u>430</u> 505		<u>775</u> 910
	11/23/2022 - 11/27/2022	Antlered	DM07104R	<u>40</u> 45		
	10/29/2022 - 11/06/2022	Antlered	DM072O2R	<u>345</u> 300		
72, 73	11/12/2022 - 11/18/2022	Antlered	DM072O3R	<u>435</u> 380		<u>850</u> 740
	11/23/2022 - 11/27/2022	Antlered	DM072O4R	<u>70</u> 60		
	10/29/2022 - 11/06/2022	Antlered	DM074O2R	<u>90</u> 110		
74	11/12/2022 - 11/18/2022	Antlered	DM074O3R	<u>50</u> 65		<u>150</u> 190
	11/23/2022 - 11/27/2022	Antlered	DM074O4R	<u>1045</u>		
	10/29/2022 - 11/06/2022	Antlered	DM075O2R	510		
	11/12/2022 - 11/18/2022	Antlered	DM075O3R	400		990
75 754	11/23/2022 - 11/27/2022	Antlered	DM075O4R	80		
75, 751	10/29/2022 - 11/06/2022	Antlerless	DF075O2R	<u>20</u> 10		
	11/12/2022 - 11/18/2022	Antlerless	DF075O3R	<u>20</u> 10		30 60
	11/23/2022 - 11/27/2022	Antlerless	DF075O4R	<u>20</u> 10		
76	10/29/2022 - 11/06/2022	Antlered	DM076O2R	25		45
76	11/12/2022 - 11/18/2022	Antlered	DM076O3R	20		45

Unit(s)	Season Dates	Sex	Hunt Code	Licenses (2021202 2)	Float Total (2021 2 022)	Total Licenses (2021 202 2)
	10/29/2022 - 11/06/2022	Antlered	DM077O2R	870		_
	11/12/2022 - 11/18/2022	Antlered	DM077O3R	590		1555
	11/23/2022 - 11/27/2022	Antlered	DM077O4R	95		
77, 78, 771	10/29/2022 - 11/06/2022	Antlerless	DF077O2R	<u>30</u> 45		
	11/12/2022 - 11/18/2022	Antlerless	DF077O3R	<u>30</u> 45		<u>80</u> 4 0
	11/23/2022 - 11/27/2022	Antlerless	DF077O4R	<u>20</u> 10		
	10/29/2022 - 11/06/2022	Antlered	DM079O2R	100		
79, 791	11/12/2022 - 11/18/2022	Antlered	DM079O3R	<u>100</u> 120		230 210
	11/23/2022 - 11/27/2022	Antlered	DM079O4R	10		
	10/29/2022 - 11/06/2022	Antlered	DM080O2R	300		
80, 81	11/12/2022 - 11/18/2022	Antlered	DM080O3R	300		650
	11/23/2022 - 11/27/2022	Antlered	DM080O4R	50		
	10/29/2022 - 11/06/2022	Antlered	DM082O2R	170		
82	11/12/2022 - 11/18/2022	Antlered	DM082O3R	125		<u>325</u> 315
	11/23/2022 - 11/27/2022	Antlered	DM082O4R	20 30		
	10/29/2022 - 11/06/2022	Antlered	DM085O2R	400		COF
85, 851	11/12/2022 - 11/18/2022	Antlered	DM085O3R	225		625
121 221	10/29/2022 - 11/06/2022	Antlered	DM131O2R	70		105
131, 231	11/12/2022 - 11/18/2022	Antlered	DM13103R	35		105
140	10/29/2022 - 11/06/2022	Antlered	DM140O2R	145		245
140	11/12/2022 - 11/18/2022	Antlered	DM140O3R	100		245
161	10/29/2022 - 11/06/2022	Antlered	DM161O2R	<u>55</u> 50		0575
161	11/12/2022 - 11/18/2022	Antlered	DM161O3R	<u>30</u> 25		<u>85</u> 75
	10/29/2022 - 11/06/2022	Antlered	DM171O2R	<u>35</u> 30		GEFF
171	11/12/2022 - 11/18/2022	Antlered	DM17103R	<u>30</u> 25		<u>65</u> 55

Unit(s)	Season Dates	Sex	Hunt Code	Licenses (2021202 2)	Float Total (2021 <u>2</u> <u>022</u>)	Total Licenses (2021 202 2)
	10/29/2022 - 11/06/2022	Antlered	DM20102R	25		_
201	11/12/2022 - 11/18/2022	Antlered	DM20103R	20		50
	11/23/2022 - 11/27/2022	Antlered	DM20104R	5		
211 - That portion bounded on N by U.S. 40 and Yampa River; on E by Colo.13/789; on S by Moffat CRs 17, 51 and 32, on W by Deception Creek-Strawberry Creek Rd. (Moffat CR 57).	11/23/2022 - 11/27/2022	Antlerless	DF211S4R	50		50
	10/29/2022 - 11/06/2022	Antlered	DM391O2R	10		
391, 461	11/12/2022 - 11/18/2022	Antlered	DM391O3R	10		30
	11/23/2022 - 11/27/2022	Antlered	DM391O4R	10		
	10/29/2022 - 11/06/2022	Antlered	DM444O2R	240		
	11/12/2022 - 11/18/2022	Antlered	DM444O3R	100		370
444	11/23/2022 - 11/27/2022	Antlered	DM444O4R	30		
	10/29/2022 - 11/06/2022	Antlerless	DF444O2R	40		00
	11/12/2022 - 11/18/2022	Antlerless	DF444O3R	40		80
	11/23/2022 - 11/27/2022	Antlered	DM501O4R	30		30
501	10/29/2022 - 11/06/2022	Antlerless	DF501O2R	60		400
	11/12/2022 - 11/18/2022	Antlerless	DF501O3R	60		120
	11/23/2022 - 11/27/2022	Antlered	DM51104R	35		35
511	10/29/2022 - 11/06/2022	Antlerless	DF51102R	20		40
	11/12/2022 - 11/18/2022	Antlerless	DF51103R	20		. 0

Unit(s)	Season Dates	Sex	Hunt Code	Licenses (2021 202 <u>2</u>)	Float Total (2021 2 <u>022</u>)	Total Licenses (2021 202 <u>2</u>)
F10	10/01/2022 - 12/31/2022	Antlered	DM512S1R	<u>1820</u>		<u>18</u> 20
512	10/01/2022 - 12/31/2022	Antlerless	DF512S1R	<u>7</u> 10		<u>7</u> 10
	10/29/2022 - 11/06/2022	Antlered	DM551O2R	180		
	11/12/2022 - 11/18/2022	Antlered	DM551O3R	45		240
551	11/23/2022 - 11/27/2022	Antlered	DM551O4R	15		
	10/29/2022 - 11/06/2022	Antlerless	DF551O2R	<u>110</u> 100		100115
	11/12/2022 - 11/18/2022	Antlerless	DF551O3R	<u>50</u> 4 5		<u>160</u> 145
	10/29/2022 - 11/06/2022	Antlered	DM741O2R	<u>70</u> 85		
741	11/12/2022 - 11/18/2022	Antlered	DM741O3R	<u>30</u> 40		<u>115</u> 145
	11/23/2022 - 11/27/2022	Antlered	DM741O4R	<u>15</u> 20		
851 Bosque	10/15/2022 - 10/19/2022	Antlered	DM851O1R	5		40
del Oso SWA only	10/29/2022 - 11/06/2022	Antlered	DM851O2R	5		10
			TOTALS	48106 48676		48106 48676

	a. Sum of Combined Rifle Deer Season Licenses by Season and Sex (20222021)											
	2nd Season Season Dates: 10/29/2022 - 11/06/2022	3rd Season Season Dates: 11/12/2022 - 11/18/2022	4th Season Season Dates: 11/23/2022 - 11/27/2022	Float Total (2021 2022)	Other Season Dates	Total Licenses (2021 2022)						
Antlered	<u>21041</u> 21331	<u>16025</u> 16285	2830	0	<u>23</u> 25	<u>39919</u> 40471						
Antlerless	<u>4150</u> 4185	3720	310 290	0	<u>7</u> 10	8187 <mark>8205</mark>						
Either	0	0	0	0	0	0						
Totals	<u>25191</u> 25516	<u>19745</u> 20005	<u>3140</u> 3120	0	<u>30</u> 35	<u>48106</u> 48676						

2. Plains Regular Rifle, Season Dates, Units (as described in Chapter 0 of these regulations), Limited Licenses.								
		Seasor	n Dates					
Unit	10/29/2022 – 11/08/2022 Unless Otherwise Shown							
Onit	Hunt Code	Antlered Licenses (20222024)	Hunt Code	Antlerless Licenses (<u>20222021)</u>				
87	DM08701R	100	DF087O1R	60				
88	DM088O1R	65	DF088O1R	60				
89	DM089O1R	65	DF089O1R	65				
90	DM090O1R	20	DF090O1R	25				
91	DM09101R	25	DF091O1R	<u>70</u> 60				
92	DM092O1R	<u>3025</u>	DF092O1R	<u>60</u> 50				
93	DM093O1R	25	DF093O1R	35				
94	DM094O1R	<u>45</u> 40	DF094O1R	<u>60</u> 50				
95	DM095O1R	80	DF095O1R	65				
96	DM096O1R	85	DF096O1R	60				
97	DM097O1R	<u>25</u> 20	DF097O1R	30				
98	DM098O1R	<u>100</u> 110	DF098O1R	100				
99	DM099O1R	100 90	DF099O1R	140				
100	DM100O1R	45 50	DF100O1R	60				
101	DM10101R	30 40	DF10101R	30				
102	DM102O1R	15	DF102O1R	20				
103	DM103O1R	50	DF103O1R	90				
104	DM104O1R	170 165	DF104O1R	55				
105, 106	DM105O1R	465 450	DF105O1R	135				
107	DM107O1R	125	DF107O1R	60				
109	DM109O1R	70	DF109O1R	50				
110	DM11001R	85	DF110O1R	65				
111	DM11101R	60	DF11101R	30				
112	DM11201R	50	DF112O1R	35				
113	DM11301R	40	DF113O1R	25				
114, 115	DM11401R	125	DF114O1R	80				
116	DM116O1R	85	DF116O1R	20				
117	DM11701R	50	DF117O1R	20				
118, 123	DM118O1R	120	DF118O1R	80				
119	DM11901R	65	DF119O1R	25				
120, 121	DM120O1R	100	DF120O1R	70				
122, 127, 132	DM122O1R	140 50	DF122O1R	9045				
124	DM124O1R	65	DF124O1R	40				
125, 130	DM125O1R	50 20	DF125O1R	30 15				
126, 146	DM126O1R	<u>55</u> 30	DF126O1R	45 35				
128	DM128O1R	90	DF128O1R	50				
129	DM129O1R	20	DF129O1R	15				
133	DM133O1R	20	DF133O1R	10				
134	DM134O1R	30	DF134O1R	15				
135	DM13501R	30	DF135O1R	25				
136, 147	DM136O1R	85	DF136O1R	10				
137, 138, 143, 144	DM137O1R	35 30	DF13701R	25 10				
139, 145	DM139O1R	55 35	DF139O1R	15 10				
141	DM14101R	15	DF14101R	20				
L	Diminion		Dillion					

2. Plains Regular Rifle, Season Dates, Units (as described in Chapter 0 of these regulations), Limited Licenses.							
Unit							
Unit	Hunt Code	Antlered Licenses (20222024)	Hunt Code	Antlerless Licenses (2022 2021)			
951	DM951O1R	<u>85</u> 75	DF951O1R	<u>80</u> 50			
TOTALS		<u>3290</u> 3275		<u>2250</u> 2185			

3. Regular Plains Whitetail Only Season, Dates, Units (as described in Chapter 0 of these regulations, Limited Licenses							
Unit	Season I 10/29/2022 – Antler	Dates: 11/08/2022	Season Dates: 10/29/2022 – 11/08/2022 Either-sex				
	Hunt Code	Licenses (<u>2022</u> 2021)	Hunt Code	Licenses (<u>20222021)</u>			
104	DF104O2R	50	DE104O2R	10			
105, 106	DF105O2R	60	DE105O2R	30			
107, 112, 113, 114, 115, 120, 121	DF107O2R	75	DE107O2R	200			
109	DF109O2R	60	DE109O2R	75			
110, 111, 118, 119, 123, 124	DF110O2R	30	DE110O2R	110			
116, 117	DF116O2R	25	DE116O2R	100			
122, 127, 132	DF122O2R	<u>30</u> 35	DE12202R	55			
125, 130	DF125O2R	20	DE12502R	25			
126, 146	DF126O2R	<u>20</u>	DE126O2R	<u>30</u>			
128, 133, 134, 135, 136, 141, 147	DF128O2R	75	DE128O2R	65			
129	DF129O2R	<u>10</u>	DE12902R	<u>20</u>			
137, 138, 143, 144	DF137O2R	10	DE137O2R	10			
139, 145	DF139O2R	<u>25</u>	DE13902R	<u>40</u>			
TOTALS		<u>490</u> 4 65		<u>770</u> 74 5			

D. Late Deer Seasons

1. Late Regular Rifle Seasons, Dates, Units (as described in Chapter 0 of these regulations), Licenses.

Unit	Hunt Code	Season		Licenses (<u>2022</u> 20)	21)
Onit	Huilt Code	Dates	Antlered	Antlerless	Either sex
9, 19, 191	DF009L1R	12/03/2022 - 12/17/2022		125	
9	DM009L1R	10/29/2022 - 11/30/2022	120		
38 Jefferson County portion only	DF038L1R	12/01/2022 - 01/31/2023		200	
38 Jefferson County portion only	DE038L1R	12/01/2022 - 01/31/2023			200
56, 57-Those portions of 56 and 57 bounded on the N and E by Colo 291; on the S by US 50; on the W by Colo 285	DF056L1R	09/01/2022 - 10/31/2022		20	
69, 581- Those portions bounded on the N by a straight line connecting US 50 and North Street in Canyon City; on the E by Mackenzie Ave/Fourmile Lane; on the S by a straight line connecting Pinion Ave to Fremont CR 143, Fremont CR 143, Fremont CR 143, and the Tanner/East Bear Gulch Trail 1333; and on the W by the BLM and USFS boundary, Temple Canyon Rd, and US 50	DF069L1R	09/01/2022 - 10/31/2022		75	
104 – Those portions bounded on the north by the Arapahoe/ Douglas/ Elbert County lines; on the east by CR 29, CR 33, Colo 86, CR 17/21, CR 15/21; on the south by CR 86/Steele Ave, E. Cherry Creek Rd and E. Jones Rd,; and on the west by Colo 83	DF104L3R	10/01/2022 - 12/31/2022		600	

Unit Hunt Co		Hunt Code Season		icenses (<u>2022<mark>2021</mark></u>)		
Offit	Hullt Code	Dates	Antlered	Antlerless	Either sex	
591	DM591L1R	10/01/2022 - 01/31/2023	100			
591	DF591L1R	10/01/2022 - 01/31/2023		35		
		TOTALS	220	1055	200	

	e Plains Season, Dates (unless otherwise shown), Units (as described in Chapter these regulations), Limited Licenses.							
Unit	Season 12/01/2022 – Antie	12/14/2022	Season Dates: 12/01/2022 – 12/14/2022 Antlerless					
	Hunt Code	Licenses (<u>2022<mark>2021</mark>)</u>	Hunt Code	Licenses (<u>2022<mark>2021</mark></u>)				
87	DM087L1R	115	DF087L1R	40				
88	DM088L1R	75	DF088L1R	40				
89	DM089L1R	85	DF089L1R	65				
90	DM090L1R	25	DF090L1R	25				
91	DM091L1R	<u>30</u> 35	DF091L1R	<u>70</u> 60				
92	DM092L1R	<u>30</u> 35	DF092L1R	<u>60</u> 50				
93	DM093L1R	30	DF093L1R	40				
94	DM094L1R	<u>65</u> 55	DF094L1R	60				
95	DM095L1R	100	DF095L1R	65				
96	DM096L1R	80	DF096L1R	60				
97	DM097L1R	<u>3025</u>	DF097L1R	30				
98	DM098L1R	<u>120125</u>	DF098L1R	100				
99	DM099L1R	<u>120</u> 110	DF099L1R	140				
100	DM100L1R	<u>55</u> 60	DF100L1R	60				
101	DM101L1R	40 55	DF101L1R	30				
102	DM102L1R	<u>1520</u>	DF102L1R	20				
103	DM103L1R	30	DF103L1R	35				
104	DM104L1R	75	DF104L1R	100				
105, 106	DM105L1R	115 105	DF105L1R	105				
107	DM107L1R	90	DF107L1R	40				
109	DM109L1R	95	DF109L1R	50				
116	DM116L1R	80	DF116L1R	10				
117	DM117L1R	60	DF117L1R	15				
122, 127, 132	DM122L1R	130 50	DF122L1R	70 25				
125, 130	DM125L1R	50 10	DF125L1R	30 10				
126, 146	DM126L1R	65 40	DF126L1R	<u>3525</u>				
129	DM129L1R	10	DF129L1R	20				
136, 147	DM136L1R	15						
136			DF136L1R	10				
137, 138, 143, 144	DM137L1R	60 25	DF137L1R	40 10				
139, 145	DM139L1R	45 35	DF139L1R	35 10				
141	DM141L1R	10	DF141L1R	10				
142	DM142L1R	20	DF142L1R	20				

	2. Late Plains Season, Dates (unless otherwise shown), Units (as described in Chapter 0 of these regulations), Limited Licenses.							
Unit	Season Dates: 12/01/2022 – 12/14/2022 Antlered		Season Dates: 12/01/2022 – 12/14/2022 Antlerless					
	Hunt Code	Licenses (<u>2022</u> 2021)	Hunt Code	Licenses (<u>2022</u> 2021)				
147			DF147L1R	10				
951	DM951L1R	<u>75</u> 85	DF951L1R	70				
TOTALS		<u>2040</u> 2070		<u>1610</u> 1555				

3. Late Plains Whitetail Only Season, Dates, Units (as described in Chapter 0 of these regulations, Limited Licenses								
Unit	Season I 12/01/2022 – Antler	Dates: 12/14/2022	Season Dates: 12/01/2022 – 12/14/2022 Either-sex					
	Hunt Code	Licenses (<u>2022<mark>2021</mark></u>)	Hunt Code	Licenses (<u>20222021)</u>				
103 and the portion of 109 bounded on the west by Kit Carson CR 40 and Yuma CR V.	DF103L2R 01/01/2023 - 01/15/2023	125						
104	DF104L2R	45	DE104L2R	10				
105, 106	DF105L2R	60	DE105L2R	30				
107	DF107L2R	80	DE107L2R	100				
109	DF109L2R	35	DE109L2R	60				
116, 117	DF116L2R	15	DE116L2R	85				
122, 127, 132	DF122L2R	<u>25</u> 40	DE122L2R	<u>50</u> 55				
125, 130	DF125L2R	20	DE125L2R	25				
126, 146	DF126L2R	<u>30</u>	DE126L2R	<u>60</u>				
129	DF129L2R	<u>15</u> 25	DE129L2R	10				
136, 141, 147	DF136L2R	10	DE136L2R	10				
137, 138, 143, 144	DF137L2R	10	DE137L2R	<u>15</u> 40				
139, 145	DF139L2R	<u>15</u>	DE139L2R	<u>45</u>				
TOTALS		<u>485</u> 500		<u>500</u> 4 95				

Season-Choice Whitetail Only Deer Seasons, Dates, Units (as described in Chapter 0 of these regulations). Licenses are valid during Archery, Muzzleloader, Regular Rifle and Late Rifle seasons until filled, License holders must comply with all applicable season restrictions, including but not limited to, applicable season dates and manner of take restrictions.

		Arch	nery	Muzzl	eloader	Ri	fle	Lice: (2022	
Unit	Hunt Code	Date Open	Date Closed	Date Open	Date Closed	Date Open	Date Closed	Antl er- less	Eith er Sex
87, 88, 89, 90, 95	DE087O2X	10/01/2022 11/09/2022 12/15/2022	10/28/2022 11/30/2022 12/31/2022	10/08/2022	10/16/2022	10/29/2022 12/01/2022	11/08/2022 12/14/2022		350
87, 88, 89, 90, 95	DF087O2X	10/01/2022 11/09/2022 12/15/2022	10/28/2022 11/30/2022 12/31/2022	10/08/2022	10/16/2022	10/29/2022 12/01/2022	11/08/2022 12/14/2022	350	
93, 97, 98, 99, 100	DE093O2X	10/01/2022 11/09/2022 12/15/2022	10/28/2022 11/30/2022 12/31/2022	10/08/2022	10/16/2022	10/29/2022 12/01/2022	11/08/2022 12/14/2022		300
93. 97, 98, 99, 100	DF093O2X	10/01/2022 11/09/2022 12/15/2022	10/28/2022 11/30/2022 12/31/2022	10/08/2022	10/16/2022	10/29/2022 12/01/2022	11/08/2022 12/14/2022	300	
101, 102	DE10102X	10/01/2022 11/09/2022 12/15/2022	10/28/2022 11/30/2022 12/31/2022	10/08/2022	10/16/2022	10/29/2022 12/01/2022	11/08/2022 12/14/2022		200
101, 102	DF101O2X	10/01/2022 11/09/2022 12/15/2022	10/28/2022 11/30/2022 12/31/2022	10/08/2022	10/16/2022	10/29/2022 12/01/2022	11/08/2022 12/14/2022	160	
TOTALS								810	850

E. Private-Land-Only Deer Seasons

1. Private Land Only, Season Dates, Units (as described in Chapter 0 of these regulations), Limited Licenses.

a. All applicants for "Private Land Only" licenses must obtain permission to hunt from at least one private landowner within the game management unit prior to hunting.

b. Private land only licenses are valid on all private land within the game management

unit upon which the license holder has permission to hunt.

Unit(s)	Season Dates	Sex	Hunt Code	Licenses (2021 202 <u>2</u>)	Float Total (<u>2022</u> 2021)	Total Licenses (2022202 4)
3, 4, 5, 14, 214,	10/29/2022 - 11/06/2022	Either Sex	DE003P2R	700		1600
301, 441	11/12/2022 - 11/18/2022	Either Sex	DE003P3R	900		1600
3, 301	11/23/2022 - 11/27/2022	Either Sex	DE003P4R	100		100

4, 441	11/23/2022 - 11/27/2022	Either Sex	DE004P4R	100		100	
5	11/23/2022 - 11/27/2022	Either Sex	DE005P4R	10		10	
9	09/01/2022 - 11/30/2022	Antlerless	DF009P5R	100		100	
11, 12, 13, 22,	10/29/2022 - 11/06/2022	Either Sex	DE011P2R	500		4000	
23, 24, 211	11/12/2022 - 11/18/2022	Either Sex	DE011P3R	700		1200	
11, 211	11/23/2022 - 11/27/2022	Either Sex	DE011P4R	100		100	
12, 13, 23, 24	11/23/2022 - 11/27/2022	Either Sex	DE012P4R	200		200	
45	10/29/2022 - 11/06/2022	Either Sex	DE015P2R	40		7.5	
15	11/12/2022 - 11/18/2022	Either Sex	DE015P3R	35		75	
18, 27, 28, 37,	10/29/2022 - 11/06/2022	Either Sex	DE018P2R		<u>305</u> 34	0.40005	
181, 371	11/12/2022 - 11/18/2022	Either Sex	DE018P3R		0	340 305	
00	10/29/2022 - 11/30/2022	Antlered	DM020P5R	850		850	
20	09/01/2022 - 11/30/2022	Antlerless	DF020P5R	550		550	
05.00	10/29/2022 - 11/06/2022	Either Sex	DE025P2R	35		70	
25, 26	11/12/2022 - 11/18/2022	Either Sex	DE025P3R	35			
	10/29/2022 - 11/30/2022	Antlered	DM029P5R	175		175	
29	09/01/2022 - 11/30/2022	Antlerless	DF029P5R	155		155	
04.00	10/29/2022 - 11/06/2022	Antlered	DM031P2R	50		405	
31, 32	11/12/2022 - 11/18/2022	Antlered	DM031P3R	75		125	
	10/29/2022 - 11/06/2022	Antlered	DM033P2R		40	40	
33	11/12/2022 - 11/18/2022	Antlered	DM033P3R		40	40	
	12/01/2022 - 01/31/2023	Antlerless	DF033P5R	40		40	
33 - Those portions bounded on the north by Co Rd 226 and Co Rd 245; on the east by Elk Creek; on the south by the Colorado River; and on	08/15/2022 - 01/31/2023	Antlerless	DF033P6R	200		200	

the west by Colo 13 and Colo 325						
24	10/29/2022 - 11/06/2022	Either Sex	DE034P2R	15		20
34	11/12/2022 - 11/18/2022	Either Sex	DE034P3R	15		30
25 26 45 264	10/29/2022 - 11/06/2022	Either Sex	DE035P2R	25		50
35, 36, 45, 361	11/12/2022 - 11/18/2022	Either Sex	DE035P3R	25		50
38 – Those portions bounded on the north by Colo Hwys 72, 93 and 128; on the east by Interstate 25; on the south by Interstate 70; on the west by US Hwy 6/Colo Hwy 119 and Colo Hwy 119.	10/29/2022 - 11/30/2022	Antlered	DM038P5R	255		255
38- Those portions bounded on the north by Colo Hwys 72, 93 and 128; on the east by Interstate 25; on the south by Interstate 70; on the west by US Hwy 6/Colo Hwy 119 and Colo Hwy 119.	09/01/2022 - 11/30/2022	Antlerless	DF038P5R	220		220
39, 46	09/01/2022 - 11/30/2022	Antlerless	DF039P5R	150		150
40	10/29/2022 - 11/06/2022	Antlered	DM040P2R	25		50
40	11/12/2022 - 11/18/2022	Antlered	DM040P3R	25		30
44 42 424	10/29/2022 - 11/06/2022	Antlered	DM041P2R	170		280
41, 42, 421	11/12/2022 - 11/18/2022	Antlered	DM041P3R	110		
43, 47, 471	10/29/2022 - 11/06/2022	Either Sex	DE043P2R	25		50

	11/12/2022 - 11/18/2022	Either Sex	DE043P3R	25		
	10/29/2022 - 11/06/2022	Either Sex	DE044P2R	10		00
44	11/12/2022 - 11/18/2022	Either Sex	DE044P3R	10		20
	10/29/2022 - 11/06/2022	Antlerless	DF049P2R	50		
49, 57	11/12/2022 - 11/18/2022	Antlerless	DF049P3R	50		100
	10/22/2022 - 11/20/2022	Antlered	DM051P5R	100		100
51	09/01/2022 - 11/30/2022	Antlerless	DF051P5R	<u>85</u> 75		<u>85</u> 75
	10/29/2022 - 11/06/2022	Antlered	DM052P2R	<u>340</u> 250		
52, 411, 521	11/12/2022 - 11/18/2022	Antlered	DM052P3R	<u>240</u> 150		<u>580</u> 4 00
52	09/01/2022 - 10/31/2022	Antlerless	DF052P5R	<u>250</u> 200		<u>250</u> 200
53	10/29/2022 - 11/06/2022	Antlered	DM053P2R	50		90
	11/12/2022 - 11/18/2022	Antlered	DM053P3R	30		80
	09/01/2022 - 10/31/2022	Antlerless	DF053P5R	40		40
50	10/29/2022 - 11/06/2022	Antlerless	DF056P2R	10		22
56	11/12/2022 - 11/18/2022	Antlerless	DF056P3R	10		20
	10/29/2022 - 11/06/2022	Antlered	DM060P2R	30		20
00	11/12/2022 - 11/18/2022	Antlered	DM060P3R	30		60
60	10/29/2022 - 11/06/2022	Antlerless	DF060P2R	5		40
	11/12/2022 - 11/18/2022	Antlerless	DF060P3R	5		10
	10/29/2022 - 11/06/2022	Antlered	DM062P2R	100		100
	11/12/2022 - 11/18/2022	Antlered	DM062P3R	90		190
62	10/29/2022 - 11/06/2022	Antlerless	DF062P2R	10		
	11/12/2022 - 11/18/2022	Antlerless	DF062P3R	10		20

62 – Those portions bounded on the north by the unit boundary; on the east by the unit boundary; on the south by West Canal; on the west by West Canal, CQ Lateral Canal, Ironstone Canal, Roubideau Creek, Gunnison River and G50 Rd.	08/15/2022 - 08/25/2022	Either Sex	DE062P6R	100	100	
	10/29/2022 - 11/06/2022	Antlered	DM063P2R	50	95	
63	11/12/2022 - 11/18/2022	Antlered	DM063P3R	45	93	
	09/01/2022 - 10/31/2022	Antlerless	DF063P5R	50	50	
64 65	10/29/2022 - 11/06/2022	Antlered	DM064P2R	80	160	
64, 65	11/12/2022 - 11/18/2022	Antlered	DM064P3R	80	100	
64, 65 – Those portions bounded on the north by the unit boundary; on the east by 2200 Rd, F Rd, Peach Valley Rd, Selig Canal, Loutsenhizer Canal, AB Lateral Canal, Landfill Rd, AB Lateral Canal, South Canal and West Canal; on the west by the unit boundary.	08/15/2022 - 08/25/2022	Either Sex	DE064P6R	50	50	
,	10/29/2022 - 11/06/2022	Antlered	DM069P2R	<u>550</u> 540	900070	
69, 84, 86, 691, 861	11/12/2022 - 11/18/2022	Antlered	DM069P3R	<u>340</u> 330	<u>890</u> 8 70	
	10/29/2022 - 11/06/2022	Antlerless	DF069P2R	<u>65</u> 100	120200	
	11/12/2022 - 11/18/2022	Antlerless	DF069P3R	<u>65</u> 100	<u>130</u> 200	
70	10/29/2022 - 11/06/2022	Antlered	DM070P2R	<u>130</u> 150	<u>260</u> 300	

	11/12/2022 - 11/18/2022	Antlered	DM070P3R	<u>130</u> 150		
	10/29/2022 - 11/06/2022	Antlerless	DF070P2R	<u>20</u> 10		3030
	11/12/2022 - 11/18/2022	Antlerless	DF070P3R	10		<u>30</u> 20
74 744	10/29/2022 - 11/06/2022	Antlered	DM071P2R	<u>30</u> 35		F060
71, 711	11/12/2022 - 11/18/2022	Antlered	DM071P3R	<u>2025</u>		<u>50</u> 60
	10/29/2022 - 11/06/2022	Antlerless	DF072P2R	<u>40</u>		
72	11/12/2022 - 11/18/2022	Antlerless	DF072P3R	40		<u>100</u>
	11/23/2022 - 11/27/2022	Antlerless	DF072P4R	20		
70. 70	10/29/2022 - 11/06/2022	Antlered	DM072P2R	<u>100</u> 80		000475
72, 73	11/12/2022 - 11/18/2022	Antlered	DM072P3R	<u>120</u> 95		<u>220</u> 175
72, 73 south of Colo 184 and US 160	09/01/2022 - 09/30/2022	Antlerless	DF072P5R	<u>80</u> 60		<u>80</u> 60
74	10/29/2022 - 11/06/2022	Antlered	DM074P2R		10	10
74	11/12/2022 - 11/18/2022	Antlered	DM074P3R		10	10
	10/29/2022 - 11/06/2022	Antlered	DM075P2R		115	115
	11/12/2022 - 11/18/2022	Antlered	DM075P3R		113	115
75 751	11/23/2022 - 11/27/2022	Antlered	DM075P4R	30		30
75, 751	10/29/2022 - 11/06/2022	Antlerless	DF075P2R	<u>20</u> 10		
	11/12/2022 - 11/18/2022	Antlerless	DF075P3R	<u>20</u> 10		<u>60</u> 30
	11/23/2022 - 11/27/2022	Antlerless	DF075P4R	<u>20</u> 10		
75 and 751- S of US 160 Only	12/01/2022 - 01/15/2023	Antlerless	DF075P5R	150		150
	10/29/2022 - 11/06/2022	Antlered	DM077P2R		100	100
77 70 771	11/12/2022 - 11/18/2022	Antlered	DM077P3R		100	100
77, 78, 771	11/23/2022 - 11/27/2022	Antlered	DM077P4R	20		20
	12/01/2022 - 01/15/2023	Antlerless	DF077P5R	75		75
79	09/01/2022 - 12/31/2022	Antlerless	DF079P5R	50		50
	10/29/2022 - 11/06/2022	Antlered	DM083P2R	30		
83	11/12/2022 - 11/18/2022	Antlered	DM083P3R	30		<u>70</u> 65
	11/23/2022 - 11/27/2022	Antlered	DM083P4R	<u>10</u> 5		

85 - Those portions bounded on the north by Colo 160; on the east by Co Rd 350 and Wahatoya Creek; on the south by Co Rd 362, 360 and the fenceline on the south side of LaVeta Town Lakes and golf course from the intersection of Co Rds 360 and 361 to Colo 12, and Co Rd 420; and on the west by Colo 12, and Co Rds 430, 440 and 451.	09/01/2022 - 12/31/2022	Antlerless	DF085P5R	125	125
91	12/01/2022 - 12/14/2022	Antlered	DM091P5R	40	40
92	12/01/2022 - 12/14/2022	Antlered	DM092P5R	<u>60</u> 65	<u>60</u> 65
96	12/01/2022 - 12/14/2022	Antlered	DM096P5R	125	125
	10/29/2022 - 11/08/2022	Antlered	DM102P1R	<u>85</u> 95	<u>85</u> 95
400	12/01/2022 - 12/14/2022	Antlered	DM102P5R	<u>90</u> 100	<u>90</u> 100
102	10/29/2022 - 11/08/2022	Antlerless	DF102P1R	<u>40</u> 65	<u>40</u> 65
	12/01/2022 - 12/14/2022	Antlerless	DF102P5R	<u>40</u> 55	<u>40</u> 55
	12/01/2022 - 12/14/2022	Antlered	DM103P5R	50	50
103	12/01/2022 - 12/14/2022	Antlerless	DF103P5R	100	100
404 004	10/29/2022 - 11/06/2022	Either Sex	DE131P2R	40	0.7
131, 231	11/12/2022 - 11/18/2022	Either Sex	DE131P3R	25	65
137, 138, 143, 144	10/29/2022 - 11/08/2022		DM137P1R	<u>100</u>	40=
137, 138, 143, 144	10/29/2022 - 11/08/2022		DF137P1R	<u>25</u>	<u>125</u>
	10/29/2022 - 11/30/2022	Antlered	DM391P5R	545	545
391, 461	09/01/2022 - 11/30/2022	Antlerless	DF391P5R	250	250
411	09/01/2022 - 10/31/2022	Antlerless	DF411P5R	<u>200</u> 175	<u>200</u> 175

411 – Those portions bounded on the north by North Delta Canal, Tongue Creek and Fairview Rd; on the east by the unit boundary; on the south by the unit boundary; on the west by 1550 Rd.	08/15/2022 - 08/25/2022	Either Sex	DE411P6R	<u>15</u> 30	<u>15</u> 30	
444	10/29/2022 - 11/06/2022	Either Sex	DE444P2R	100	150	
777	11/12/2022 - 11/18/2022	Either Sex	DE444P3R	50	130	
481	10/29/2022 - 11/06/2022	Antlerless	DF481P2R	25	50	
	11/12/2022 - 11/18/2022	Antlerless	DF481P3R	25	50	
481 – That portion bounded on the north by Chaffee Co Rds 384A and 384; on the east by the Arkansas River; on the south by Chaffee Co Rds 306, 337, Gregg Drive, Chaffee Co Rd 319 and US 24; and on the west by Chaffee Co Rd 361	09/01/2022 - 10/31/2022	Antlerless	DF481P5R	20	20	
	10/29/2022 - 11/06/2022	Antlerless	DF511P2R	40	80	
511	11/12/2022 - 11/18/2022	Antlerless	DF511P3R	40	00	
	11/23/2022 - 11/27/2022	Antlered	DM511P4R	70	70	
	10/29/2022 - 11/06/2022	Antlered	DM741P2R	<u>115</u> 145		
741	11/12/2022 - 11/18/2022	Antlered	DM741P3R	<u>70</u> 90	<u>215</u> 275	
	11/23/2022 - 11/27/2022	Antlered	DM741P4R	<u>30</u> 40		
	10/29/2022 - 11/06/2022	Antlerless	DF741P2R	20	40	
	11/12/2022 - 11/18/2022	Antlerless	DF741P3R	10	40	

	11/23/2022 - 11/27/2022	Antlerless	DF741P4R	10		
791	09/01/2022 - 12/31/2022	Antlerless	DF791P5R	25		25
	13565 13310	570 605	14135 13915			

c. Sum of Private Land Only Deer Licenses by Season and Sex (2022)									
	2nd Season 3rd Season 4th Season Season Season Season Dates:10/29/2022 Dates:11/12/2022 Dates:11/23/2022 - 11/06/2022 - 11/18/2022 - 11/27/2022		Float Total (<u>2022</u> 2021)	Other Season Dates	Total Licenses (<u>2022</u> 2021)				
Antlered	<u>1850</u> 1785	1355 1435	<u>160</u> 165	265	<u>2475</u> 2480	6185 <mark>6050</mark>			
Antlerless	<u>305</u> 280	<u>285</u> 270	<u>50</u> 20	0	<u>3020</u> 2955	<u>3660</u> 3525			
Either	1490	1820	510	<u>305</u> 340	<u>165</u> 180	<u>4290</u> 4 340			
Totals	<u>3645</u> 3555	<u>3540</u> 3445	<u>720</u> 695	<u>570</u> 605	<u>5660</u> 5615	<u>14135</u> 13915			

2. Season-Choice Private Land Only Seasons, Dates, Units (as described in Chapter 0 of these regulations). Licenses are valid during Archery, Muzzleloader, Regular Rifle and Late Rifle seasons until filled, License holders must comply with all applicable season restrictions, including but not limited to, applicable season dates and manner of take restrictions.

		Arcl	nery	Muzzle	eloader	Rifle		Licen
Unit	Hunt Code	Date Open	Date Closed	Date Open	Date Closed	Date Open	Date Closed	ses (<u>2022</u> 2021) Antler less
91	DF091P5X	10/01/2022 11/09/2022 12/15/2022	10/28/2022 11/30/2022 12/31/2022	10/08/2022	10/16/2022	10/29/2022 12/01/2022 01/01/2023	11/08/2022 12/14/2022 01/31/2023	150 130
92	DF092P5X	10/01/2022 11/09/2022 12/15/2022	10/28/2022 11/30/2022 12/31/2022	10/08/2022	10/16/2022	10/29/2022 12/01/2022 01/01/2023	11/08/2022 12/14/2022 01/31/2023	150 130
96	DF096P5X	10/01/2022 11/09/2022 12/15/2022	10/28/2022 11/30/2022 12/31/2022	10/08/2022	10/16/2022	10/29/2022 12/01/2022 01/01/2023	11/08/2022 12/14/2022 01/31/2023	<u>50</u> 100
96 - East of Hwy 71	DF096P6X	10/01/2022 11/09/2022 12/15/2022	10/28/2022 11/30/2022 12/31/2022	10/08/2022	10/16/2022	10/29/2022 12/01/2022 01/01/2023	11/08/2022 12/14/2022 01/31/2023	225 250
TOTAL								575 610

3. Private Land Only, Mule Deer Only Season Dates, Units (as described in Chapter 0 of these regulations), Limited Licenses.

- a. All applicants for "Private Land Only" licenses must obtain permission to hunt from at least one private landowner within the game management unit prior to hunting.
- b. Private land only licenses are valid on all private land within the game management unit upon which the license holder has permission to hunt.

Unit(s)	Hunt Code	Season Dates	Licenses (2022202 4)
951 - Those portions bounded on the north by Riverside Inlet Canal, south bank of Riverside Reservoir and Riverside Outlet Canal; on the east by Morgan CR 2 and Colo 144; on the south by I-76; on the west by Weld CR 386, US 34 and Weld CR 69.	DM951P7R	10/29/2022 - 11/08/2022 and 12/01/2022 - 12/14/2022	<u>20</u> 30

#251-#253 - VACANT

ARTICLE IX - ELK

#254 - ANTLER POINT RESTRICTIONS BY UNIT - ELK

- A. All antlered elk taken in the following game management units during any established season, including archery, muzzle-loading rifle or rifle seasons, shall have four (4) or more points or a brow tine on one antler: GMU's 3, 4, 5, 6, 7, 8, 9, 11, 12, 13, 14, 15, 16, 17, 18, 19, 21, 22, 23, 24, 25, 26, 27, 28, 30, 31, 32, 33, 34, 35, 36, 37, 38, 41, 42, 43, 44, 45, 47, 52, 53, 54, 55, 59, 60, 62, 63, 64, 65, 66, 67, 68, 70, 71, 72, 73, 74, 75, 77, 78, 79 (except as referenced in 254.D), 80, 81, 82 (except as referenced in 254.D), 83, 85, 86, 131, 140, 161, 171, 181, 191, 211, 214, 231, 301, 361, 371, 411, 421, 441, 444, 471, 511, 521, 551, 581, 591, 681, 691, 711, 741, 751, 771, 851, and 861.
- B. There are no antler point restrictions for elk taken during any established season, including archery, muzzle-loading rifle or rifle seasons, in the following game management units: 1, 2, 10, 20, 29, 39, 40, 46, 48, 49, 50, 51, 56, 57, 58, 61, 69, 76, 84, 201, 391, 461, 481, 500, 501, 561, 591, 682, 791, or in any unit east of I-25 except 140.
- C. There are no antler point restrictions for elk on Wildlife Ranching properties during Wildlife Ranching seasons.
- D. There are no antler point restrictions for elk licenses issued for the following hunt codes: EF682P5R, EM682P5R, EM682P6R.

#255 - ARCHERY ELK SEASONS - ONLY LAWFUL HAND HELD BOWS MAY BE USED TO HUNT OR TAKE ELK DURING THE FOLLOWING SEASONS:

- A. Early Seasons None
- B. Regular Archery Elk Seasons
 - 1. Archery Season Dates, Units (as described in Chapter 0 of these regulations), Limited or Unlimited License as shown by hunt code

Unit(s)	Season Dates: 09/02/2022 – 09/30/2022 Unless Otherwise Shown					
		Lice	ense Numb	ers (<u>2022</u> 2	(021)	
	Hunt Code	Antlered	Antler- less	Limited Either Sex	Unlimited Either Sex	
3, 6, 11, 13, 14, 15, 16, 17, 18, 21, 22, 25, 26, 27, 28, 30, 31, 32, 34, 35, 36, 37, 38, 41, 42, 43, 52, 53, 59, 60, 62, 63, 64, 65, 68, 79 (north and west of Colo 112), 82 (public lands only), 83, 85, 86, 87, 88, 89, 90, 91, 92, 93, 94, 95, 96, 97, 98, 99, 100, 101, 102, 103, 105, 106, 107, 109, 110, 111, 112, 113, 114, 115, 116, 117, 118, 119, 120, 121, 122, 123, 124, 125, 126, 127, 128, 129, 130, 131, 132, 133, 134, 135, 136, 137, 138, 139, 140, 141, 142, 143, 144, 145, 146, 147, 161, 171, 181, 211, 214, 231, 301, 361, 371, 411, 421, 471, 511, 521, 581, 591, 681, 691, 851 except Bosque del Oso SWA, 861, 951, private land portions of 4, 5, 12, 23, 24, 33, and 441	EE000U1A				Unlimited	
3, 6, 11, 13, 15, 16, 17, 18, 21, 22, 25, 26, 27, 28, 30, 31, 32, 34, 37, 38, 41, 42, 43, 52, 82 (public lands only), 85, 86, 131, 133, 134, 140, 141, 142, 161, 171, 181, 211, 231, 301, 371, 411, 421, 471, 682, 691, 791, 851 except Bosque del Oso SWA, 861, private land portions of 4, 5, 12, 23, 24, 33, and 441	EF000U1A		Unlimited			
1	EE00101A			2		
2	EE002O1A			10		
Public and private lands in 4, 5, 441	EE004O1A			500		
7, 8, 9, 19, 191	EE007O1A			1110		
10	EE010O1A			15		
12, 23 north of the White River, and 24 north of the North Fork of the White River	EE012O1A			<u>550</u> 650		
20	EM020O1A	10				
20	EF020O1A		10			
20 excluding the area around the town of Estes Park bounded by Rocky Mountain National Park on the north and west and by the boundary of Roosevelt National Forest on the north, east and south	EE020O1A			105		
29	EE029O1A			30		
33, 23 south of the White River, and 24 south of the North Fork of the White River	EE033O1A			800100 0		
39	EE039O1A			80		
40	EE040O1A			65		
44, 45, 47, 444	EM044O1A	700				
46	EE046O1A			60		
48	EE048O1A			100		
49	EE049O1A			170		

Unit(s)	Season Dates: 09/02/2022 – 09/30/2022 Unless Otherwise Shown License Numbers (2022 2021)						
	Hunt Code	Antlered	Antler- less	Limited Either Sex	Unlimited Either Sex		
50	EE050O1A			80			
51	EE05101A			100			
54	EE054O1A			200			
55	EE055O1A			335			
56	EE056O1A			100			
57, 58	EE057O1A			180			
61	EE061O1A			90			
66	EE066O1A			150			
67	EE067O1A			100			
69, 84	EE069O1A			105			
70	EM070O1A	415 565					
70	EF070O1A		80 180				
71, 72, 73, 711	EM07101A	800 1000					
71, 72, 73, 711	EF07101A		100				
74, 741	EM074O1A	500 550					
74, 741	EF074O1A		25 40				
75, 751	EM075O1A	450 500					
75, 751	EF075O1A		55 70				
76	EE076O1A			160			
77, 78, 771	EM077O1A	1100130 0					
77, 78, 771	EF077O1A		130				
80, 81	EE080O1A			2000			
104	EE104O1A			25			
201	EE20101A			10			
391	EE39101A			50			
461	EE46101A			50			
481	EE48101A			100			
500	EE500O1A			90			
501	EE501O1A			70			
551	EE55101A			190			
561	EE561O1A			70			
851 Bosque del Oso SWA only	EE85101A			8			
TOTALS		397 <u>5</u> 4 625	<u>400</u> 530	7860 6160	Unlimited		

C. Private Land Only Archery Elk Season

1. Archery - Elk, Dates, Units (as described in Chapter 0 of these regulations), Limited Licenses.

				License Numbers (20222021)					
Unit	Hunt Code	Date Open	Date Closed	Antlered	Antlerless	Either Sex			
70	EE070P1A	09/02/2022	09/30/2022			<u>225</u> 250			
71, 72, 73, 711	EE071P1A	09/02/2022	09/30/2022			130			

			Totals		660 760
77, 78, 771	EE077P1A	09/02/2022	09/30/2022		180
75, 751	EE075P1A	09/02/2022	09/30/2022		<u>50</u> 100
74, 741	EE074P1A	09/02/2022	09/30/2022		<u>75</u> 100

#256 - MUZZLE LOADING FIREARMS (RIFLE AND SMOOTHBORE MUSKET) ELK SEASON - ONLY LAWFUL MUZZLE-LOADING FIREARMS MAY BE USED TO HUNT OR TAKE ELK DURING THE FOLLOWING SEASONS:

A. Regular Muzzle-loading Elk Seasons

1. Muzzle-loading Season Dates, Units (as described in Chapter 0 of these regulations), Limited License Types and Numbers

Unit	Season Dates 09/10/2022 –09/18/2022 Unless Otherwise Shown						
Cint	Hunt Code	Antlered	censes (<u>2022</u> 20 Antierless	Limited			
4	EM00404M	4		Either Sex			
1	EM001O1M EF001O1M	4	5				
2	EM002O1M	10	5				
2	EF002O1M	10	5				
3, 301	EE003O1M		3	10			
3, 301	EF003O1M		10	10			
4, 5, and 441	EE004O1M		10	130			
4, 5, and 441	EF004O1M		130	130			
6, 16, 17, 161, 171	EE006O1M		130	400			
			150	400			
6, 16, 17, 161, 171	EF006O1M	275	150				
7, 8, 9, 19, 191	EM007O1M	375	075				
7, 8, 9, 19, 191	EF007O1M		375				
10	EM010O1M	5	_				
10	EF01001M		5	400			
11, 13, 131, 211	EE01101M		400	100			
11, 13, 131, 211	EF011O1M		100				
12, 23 north of the White River, and 24 north of the North Fork of the White River	EE012O1M			100			
12, 23 north of the White River, and 24 north of the North Fork of the White River	EF012O1M		100				
14, 214	EE014O1M			200			
14, 214	EF014O1M		40				
15, 27	EE015O1M			350			
15, 27	EF015O1M		<u>75</u> 100				
18, 181	EE018O1M			485			
18, 181	EF018O1M		80				
20	EM020O1M	30					
20	EF020O1M		10				
21, 22, 30, 31, 32	EE021O1M			175			
21, 22, 30, 31, 32	EF021O1M		150				
25, 26, 34, 231	EE025O1M			150			
25, 26, 34, 231	EF025O1M		150				

Unit	Season Dates 09/10/2022 -09/18/2022 Unless Otherwise Shown					
S.III.		Lic	Licenses (202220			
	Hunt Code	Antlered	Antierless	Limited Either Sex		
28, 37, 371	EE028O1M			465 520		
28, 37, 371	EF028O1M		<u>75</u> 85			
29	EM029O1M	30				
29	EF029O1M		20			
33, 23 south of the White River, and 24 south of the North Fork of the White River	EE033O1M			100		
33, 23 south of the White River, and 24 south of the North Fork of the White River	EF033O1M	10-	100			
35, 36, 361	EM035O1M	185				
35, 36, 361	EF035O1M		100			
38	EM038O1M	30				
38	EF038O1M		10			
39	EM039O1M	70				
39	EF039O1M		15			
40	EE040O1M			35		
40	EF040O1M		10			
41, 42, 52, 411, 421, 521	EM041O1M	500				
41, 42, 52, 411, 421	EF041O1M		315			
43, 471	EM043O1M	175				
43, 471	EF043O1M	-	40			
44, 45, 47, 444	EM044O1M	200				
44, 45, 47, 444	EF044O1M		10			
46	EM046O1M	30	10			
46	EF046O1M		15			
48	EM048O1M	35	10			
48	EF048O1M		30			
49	EM049O1M	70	30			
49	EF049O1M	70	70			
50	EM050O1M	30	70			
		30	40			
50 51	EF050O1M	20	40			
	EM05101M	30	40			
51	EF05101M	0.5	40			
53	EM053O1M	85	00			
53	EF053O1M		20			
54	EM054O1M	60				
54	EF054O1M		25			
55	EM055O1M	60				
55	EF055O1M		125			
56	EM056O1M	35				
56	EF056O1M		35			
57, 58	EM057O1M	100				
57, 58	EF057O1M		90			
59, 511, 581, 591	EM059O1M	100				
59, 511, 581, 591	EF059O1M		120			
60	EM060O1M	15				

Unit	Season Dates 09/10/2022 –09/18/2022 Unless Otherwise Shown					
Sint Sint		Lie	censes (<u>202220</u>			
	Hunt Code	Antlered	Antierless	Limited Either Sex		
60	EF060O1M		15			
61	EM061O1M	45				
61	EF061O1M		45			
62	EM062O1M	115				
62	EF062O1M		75			
63	EM063O1M	35				
63	EF063O1M		25			
64, 65	EM064O1M	110				
64, 65	EF064O1M	110	120			
66	EM066O1M	35				
66	EF066O1M		40			
67	EM067O1M	35	10			
67	EF067O1M		40			
68, 681	EM068O1M	85	70			
68, 681	EF068O1M	0.5	10			
69, 84	EM069O1M	50	10			
69, 84	EF069O1M	30	30			
70	EM070O1M	85	30			
70		00	20			
	EF070O1M	250	20			
71, 72, 73, 711	EM07101M	350	20			
71, 72, 73, 711	EF071O1M	400	30			
74, 741	EM074O1M	180	45			
74, 741	EF074O1M	100	15			
75, 751	EM07501M	120	45			
75, 751	EF075O1M		15			
76	EM076O1M	70	0045			
76	EF076O1M		<u>30</u> 15			
77, 78, 771	EM077O1M	250				
77, 78, 771	EF077O1M		30			
79 north and west of Colo 112	EM079O1M	15				
79 north and west of Colo 112	EF079O1M		25			
80, 81	EM080O1M	115				
80, 81	EF080O1M		50			
82 public lands only	EE082O1M			75		
82 public lands only	EF082O1M		<u>50</u> 30			
83	EE083O1M			<u>75</u> 50		
83	EF083O1M		10			
85, 140, 851 Except Bosque del Oso SWA	EE085O1M			130		
85, 140, 851 Except Bosque del Oso SWA	EF085O1M		130			
86, 691, 861	EE086O1M			115		
86, 691, 861	EF086O1M		80			
104	EM104O1M	25				
104	EF104O1M		30			
128	EE128O1M			25		
133, 134, 141, 142	EE133O1M			10		

Unit	Season Dates 09/10/2022 –09/18/2022 Unless Otherwise Shown						
Offic		Licenses (<u>2022</u> 2021)					
	Hunt Code	Hunt Code Antiered Antierles		Limited Either Sex			
133, 134, 141, 142	EF133O1M		10				
201	EM201O1M	10					
201	EF201O1M		5				
391	EM391O1M	40					
391	EF391O1M		40				
461	EM461O1M	20					
461	EF461O1M		10				
481	EM481O1M	35					
481	EF481O1M		30				
500	EM500O1M	45					
500	EF500O1M		65				
501	EM501O1M	30					
501	EF501O1M		40				
521	EF521O1M		60				
551	EM551O1M	30					
551	EF551O1M		60				
561	EM561O1M	30					
561	EF561O1M		20				
682, 791, that portion of 79 south and east of Colo 112, and 82 private land only	EF682O1M		10				
851 Bosque del Oso SWA only	EM851O1M	5					
851 Bosque del Oso SWA only	EF851O1M		5				
Limited License Totals		4229	3960	<u>3130</u> 3160			

B. Private Land Only Muzzle-loading Elk Seasons							
Muzzle-loading Season Dates, Units (as described in Section #020 of these							
regulation	ns), Limited License Types	and Numbers					
		Season	Dates				
Unit	Hunt Code	09/10/2022 –	09/18/2022				
		Unless Other	wise Shown				
		Licenses (2022 2021)					
		Antlerless	Either Sex				
4, 5, 441	EE004P1M		50				
4, 5, 441	EF004P1M	50					
12, 13, 23, 24, 33	EE012P1M		50				
12, 13, 23, 24, 33	EF012P1M	100					
TOTALS		150	100				

A. Early Rifle Elk Seasons

Early Season Dates, Units (as described in Chapter 0 of these regulations), Limited Licenses.

Unit	Hunt Code	Date Open	Date Closed		License: (2022202	4)
				Antlered	Antlerless	Either Sex
1	EE001E1R	10/01/2022	10/11/2022			11
2	EE002E1R	10/01/2022	10/11/2022			32
2, 3, 11 - Those portions bounded on the north by Moffat Co Rd 4; on the east by Moffat Co Rd 7, Moffat Co Rd 21, Moffat Co Rd 19 and Yampa River; on the south by US 40; and on the west by Twelve Mile Gulch, Yampa River, Little Snake River, Moffat Co Rd 75 and Moffat Co Rd 66	EF003E1R	08/15/2022	10/31/2022		25	
10	EE010E1R	10/01/2022	10/11/2022			32
61	EE061E1R	10/01/2022	10/07/2022			30
76	EM076E1R	10/01/2022	10/07/2022	<u>30</u> 20		
201	EE201E1R	10/01/2022	10/11/2022			28
TOTALS				<u>3020</u>	25	133

B. Regular Rifle Elk Seasons

by hunt code.									
Unit(s)	Season Dates	Sex	Hunt Code	Licenses (<u>2022<mark>2021</mark>)</u>	Total Licenses (<u>2022<mark>2021</mark></u>)				
3, 4, 5, 6, 11, 12, 13, 14, 15, 16, 17, 18, 21, 22, 23, 24, 25, 26, 27, 28, 30, 31, 32, 33, 34, 35, 36, 37, 38, 41, 42, 43, 44, 45, 47, 52, 53, 54, 55, 59, 60, 62, 63, 64, 65, 68, 70, 71, 72, 73, 74, 75, 77, 78, 80, 81, 82	10/29/2022	Antlered	EM000U2R	Unlimited	Unlimited				
	11/12/2022 - 11/18/2022	Antlered	EM000U3R	Unlimited	Unlimited				
128	10/15/2022 - 11/27/2022	Antlered	EM128U5R	Unlimited	Unlimited				
87, 88, 89, 90, 91, 92, 93, 94, 95, 96, 97, 98, 99, 100, 101, 102, 103, 105, 106, 107, 109, 110, 111, 112, 113, 114, 115, 116, 117, 118, 119, 120, 121, 122, 123, 124, 125, 126, 127, 129, 130, 132, 135, 136, 137, 138, 139, 143, 144, 145, 146, 147, 951	09/01/2022 - 01/31/2023	Either	EE087U5R	Unlimited	Unlimited				

B. Regular Rifle Elk Seasons

Unit(s)	Season Dates	Sex	Hunt Code	License s (<u>2022</u> 2021)	Float Total (<u>2022</u> 2021)	Total Licenses (<u>2022</u> 2021)
	10/15/2022 - 10/19/2022	Antlerless	EF00101R	10	,	
1	10/29/2022 - 11/06/2022	Antlerless	EF00102R	25		80
1	11/12/2022 - 11/18/2022	Antlerless	EF00103R	20		00
	11/23/2022 - 11/27/2022	Antlerless	EF00104R	25		
	10/15/2022 - 10/19/2022	Antlerless	EF002O1R	35		
2	10/29/2022 - 11/06/2022	Antlerless	EF002O2R	25		115
2	11/12/2022 - 11/18/2022	Antlerless	EF002O3R	30		110
	11/23/2022 - 11/27/2022	Antlerless	EF002O4R	25		
3, 301	11/23/2022 - 11/27/2022	Either	EE003O4R	650		650
3, 301	10/29/2022 - 11/06/2022	Antlerless	EF003O2R		800	800
3, 301	11/12/2022 - 11/18/2022	Antlerless	EF003O3R		800	000
3, 4, 5,	10/15/2022 - 10/19/2022	Either	EE003O1R	1000		4700
301, 441	11/23/2022 - 11/27/2022	Antlerless	EF003O4R	700		1700
3, 4, 5, 214, 301, 441	10/15/2022 - 10/19/2022	Antlerless	EF003O1R	500		500
4, 441	11/23/2022 - 11/27/2022	Either	EE004O4R	350		350
4, 441	10/29/2022 - 11/06/2022	Antlerless	EF004O2R		800	800
4, 44 1	11/12/2022 - 11/18/2022	Antlerless	EF004O3R		000	000
5	11/23/2022 - 11/27/2022	Either	EE005O4R	10		10
5	10/29/2022 - 11/06/2022	Antlerless	EF005O2R		150	150
3	11/12/2022 - 11/18/2022	Antlerless	EF005O3R		130	150
	11/12/2022 - 11/18/2022	Antlerless	EF006O3R	225		
6	11/23/2022 - 11/27/2022	Antlerless	EF006O4R	130		435
	11/23/2022 - 11/27/2022	Either	EE006O4R	80		
6, 16,	10/15/2022 - 10/19/2022	Antlerless	EF006O1R	1510		
17, 161,	10/15/2022 - 10/19/2022	Either	EE006O1R	780		3870
171	10/29/2022 - 11/06/2022	Antlerless	EF006O2R	1580		
7, 8	10/15/2022 - 10/19/2022	Antlered	EM007O1R	300		300
	10/29/2022 - 11/06/2022	Antlered	EM007O2R			
7, 8	11/12/2022 - 11/18/2022	Antlered	EM007O3R		1425	1425
	11/23/2022 - 11/27/2022	Antlered	EM007O4R			
7, 8	10/29/2022 - 11/06/2022	Antlerless	EF007O2R		400	400
7,0	11/12/2022 - 11/18/2022	Antlerless	EF007O3R		700	400

B. Regular Rifle Elk Seasons

Unit(s)	Season Dates	Sex	Hunt Code	License s (2022 2021)	Float Total (<u>2022</u> 2021)	Total Licenses (<u>2022</u> 2021)
	11/23/2022 - 11/27/2022	Antlerless	EF007O4R			
9	10/15/2022 - 10/19/2022	Antlered	EM009O1R	50		50
	10/29/2022 - 11/06/2022	Antlered	EM009O2R			
9	11/12/2022 - 11/18/2022	Antlered	EM009O3R		120	120
	11/23/2022 - 11/27/2022	Antlered	EM009O4R			
	10/15/2022 - 10/19/2022	Antlerless	EF010O1R	65		
10	10/29/2022 - 11/06/2022	Antlerless	EF010O2R	70		205
10	11/12/2022 - 11/18/2022	Antlerless	EF010O3R	75		295
	11/23/2022 - 11/27/2022	Antlerless	EF010O4R	85		
11, 12, 13, 23, 24, 25, 26, 33, 34, 131, 211, 231	10/15/2022 - 10/19/2022	Antlered	EM01101R	5000		5000
11, 12, 13, 23, 24, 33, 131, 211, 231	10/15/2022 - 10/19/2022	Antlerless	EF01101R	2500		2500
	10/29/2022 - 11/06/2022	Antlerless	EF01102R	500		
11, 211	11/12/2022 - 11/18/2022	Antlerless	EF01103R	800		1720
	11/23/2022 - 11/27/2022	Antlered	EM01104R	420		
11, 12, 13, 23, 24, 211	11/23/2022 - 11/27/2022	Antlerless	EF01104R	2000		2000
12, 13,	10/29/2022 - 11/06/2022	Antlerless	EF012O2R		2000	2000
23, 24	11/12/2022 - 11/18/2022	Antlerless	EF012O3R		3000	3000
12, 13, 23, 24	11/23/2022 - 11/27/2022	Antlered	EM012O4R	500		500
	10/15/2022 - 10/19/2022	Antlered	EM014O1R	150		
14	10/15/2022 - 10/19/2022	Antlerless	EF014O1R	50		275
	11/23/2022 - 11/27/2022	Antlered	EM014O4R	75		
	10/29/2022 - 11/06/2022	Antlerless	EF014O2R			
14	11/12/2022 - 11/18/2022	Antlerless	EF014O3R		125	125
	11/23/2022 - 11/27/2022	Antlerless	EF014O4R			

B. Regular Rifle Elk Seasons

Unit(s)	Season Dates	Sex	Hunt Code	License s (<u>2022</u> 2021)	Float Total (<u>2022</u> 2021)	Total Licenses (<u>2022</u> 2021)
	10/15/2022 - 10/19/2022	Antlerless	EF015O1R	<u>150</u> 175		
15	10/15/2022 - 10/19/2022	Either	EE01501R	300		<u>600</u> 625
	11/23/2022 - 11/27/2022	Either	EE015O4R	150		
	10/29/2022 - 11/06/2022	Antlerless	EF015O2R			
15	11/12/2022 - 11/18/2022	Antlerless	EF015O3R		<u>1300</u> 1500	<u>1300</u> 1500
	11/23/2022 - 11/27/2022	Antlerless	EF015O4R			
	11/12/2022 - 11/18/2022	Antlerless	EF016O3R	160		
16	11/23/2022 - 11/27/2022	Antlerless	EF016O4R	80		315
	11/23/2022 - 11/27/2022	Either	EE016O4R	75		
17	11/23/2022 - 11/27/2022	Either	EE017O4R	65		65
47 474	11/12/2022 - 11/18/2022	Antlerless	EF017O3R	340		F0F
17, 171	11/23/2022 - 11/27/2022	Antlerless	EF017O4R	185		525
	10/15/2022 - 10/19/2022	Antlerless	EF018O1R	480		
18, 181	10/15/2022 - 10/19/2022	Either	EE018O1R	840		2160
	11/23/2022 - 11/27/2022	Either	EE018O4R	840		
	10/29/2022 - 11/06/2022	Antlerless	EF018O2R	485		
18	11/12/2022 - 11/18/2022	Antlerless	EF018O3R	610		1805
	11/23/2022 - 11/27/2022	Antlerless	EF018O4R	710		
19	10/15/2022 - 10/19/2022	Antlered	EM019O1R	<u>150</u> 110		<u>150</u> 110
	10/29/2022 - 11/06/2022	Antlered	EM019O2R			
19	11/12/2022 - 11/18/2022	Antlered	EM019O3R		<u>510</u> 550	<u>510</u> 550
	11/23/2022 - 11/27/2022	Antlered	EM019O4R			
	10/29/2022 - 11/06/2022	Antlerless	EF01902R			
19	11/12/2022 - 11/18/2022	Antlerless	EF019O3R		<u>140</u> 180	<u>140</u> 180
	11/23/2022 - 11/27/2022	Antlerless	EF019O4R			
	10/15/2022 - 10/19/2022	Antlered	EM020O1R	20		
	10/29/2022 - 11/06/2022	Antlered	EM020O2R	20		
	10/29/2022 - 11/06/2022	Antlerless	EF020O2R	30		
20	11/12/2022 - 11/18/2022	Antlered	EM02003R	20		150
	11/12/2022 - 11/18/2022	Antlerless	EF020O3R	20		
	11/23/2022 - 11/27/2022	Antlered	EM020O4R	20		
	11/23/2022 - 11/27/2022	Antlerless	EF020O4R	20		
21, 22,	10/15/2022 - 10/19/2022	Antlered	EM02101R	<u>450</u> 900		
30, 31,	10/15/2022 - 10/19/2022	Antlerless	EF02101R	100		<u>960</u> 1360
32	11/23/2022 - 11/27/2022	Antlered	EM02104R	<u>410</u> 360		

B. Regular Rifle Elk Seasons

Unit(s)	Season Dates	Sex	Hunt Code	License s (<u>2022</u> 2021)	Float Total (<u>2022</u> 2021)	Total Licenses (<u>2022</u> 2021)
	10/29/2022 - 11/06/2022	Antlerless	EF02102R	200	,	,
21, 30	11/12/2022 - 11/18/2022	Antlerless	EF02103R	275		650
	11/23/2022 - 11/27/2022	Antlerless	EF02104R	175		
22	10/29/2022 - 11/06/2022	Antlerless	EF022O2R		400	400
22	11/12/2022 - 11/18/2022	Antlerless	EF022O3R		400	400
22	11/23/2022 - 11/27/2022	Antlerless	EF022O4R	100		100
25	11/23/2022 - 11/27/2022	Antlered	EM025O4R	40		40
	10/29/2022 - 11/06/2022	Antlerless	EF025O2R			
25, 26	11/12/2022 - 11/18/2022	Antlerless	EF025O3R		200	200
	11/23/2022 - 11/27/2022	Antlerless	EF025O4R			
25, 26, 34	10/15/2022 - 10/19/2022	Antlerless	EF025O1R	150		150
26	11/23/2022 - 11/27/2022	Antlered	EM026O4R	100		100
	10/15/2022 - 10/19/2022	Antlerless	EF02701R	90		
	10/15/2022 - 10/19/2022	Either	EE02701R	100		
27	10/29/2022 - 11/06/2022	Antlerless	EF02702R	300		840
21	11/12/2022 - 11/18/2022	Antlerless	EF027O3R	200		040
	11/23/2022 - 11/27/2022	Antlerless	EF027O4R	100		
	11/23/2022 - 11/27/2022	Either	EE027O4R	50		
	10/15/2022 - 10/19/2022	Antlerless	EF028O1R	<u>175</u> 195		
	10/15/2022 - 10/19/2022	Either	EE028O1R	<u>490</u> 545		
28, 37	10/29/2022 - 11/06/2022	Antlerless	EF028O2R	<u>315</u> 350		
20, 31	11/12/2022 - 11/18/2022	Antlerless	EF028O3R	<u>510</u> 565		2405 2675
	11/23/2022 - 11/27/2022	Antlerless	EF028O4R	<u>520</u> 580		
	11/23/2022 - 11/27/2022	Either	EE028O4R	<u>395</u> 440		
29	10/15/2022 - 10/19/2022	Antlered	EM029O1R	10		20
29	10/15/2022 - 10/19/2022	Antlerless	EF029O1R	10		20
	10/29/2022 - 11/06/2022	Antlered	EM029O2R			
29	11/12/2022 - 11/18/2022	Antlered	EM029O3R		20	20
	11/23/2022 - 11/27/2022	Antlered	EM029O4R			
	10/29/2022 - 11/06/2022	Antlerless	EF029O2R			
29	11/12/2022 - 11/18/2022	Antlerless	EF029O3R		65	65
	11/23/2022 - 11/27/2022	Antlerless	EF029O4R			
31	10/29/2022 - 11/06/2022	Antlerless	EF03102R		375	375
31	11/12/2022 - 11/18/2022	Antlerless	EF03103R		3/3	3/3

B. Regular Rifle Elk Seasons

Unit(s)	Season Dates	Sex	Hunt Code	License s (2022 2021)	Float Total (<u>2022</u> 2021)	Total Licenses (<u>2022</u> 2021)
	11/23/2022 - 11/27/2022	Antlerless	EF03104R			
	10/29/2022 - 11/06/2022	Antlerless	EF032O2R			
32	11/12/2022 - 11/18/2022	Antlerless	EF032O3R		150	150
	11/23/2022 - 11/27/2022	Antlerless	EF032O4R			
33	11/23/2022 - 11/27/2022	Antlered	EM033O4R	115		115
	10/29/2022 - 11/06/2022	Antlerless	EF033O2R			
33	11/12/2022 - 11/18/2022	Antlerless	EF033O3R		850	850
	11/23/2022 - 11/27/2022	Antlerless	EF033O4R			
34	11/23/2022 - 11/27/2022	Antlered	EM034O4R	35		35
	10/29/2022 - 11/06/2022	Antlerless	EF034O2R			
34	11/12/2022 - 11/18/2022	Antlerless	EF034O3R		25	25
	11/23/2022 - 11/27/2022	Antlerless	EF034O4R			
35	11/23/2022 - 11/27/2022	Either	EE035O4R	40		40
	10/29/2022 - 11/06/2022	Antlerless	EF035O2R			
35	11/12/2022 - 11/18/2022	Antlerless	EF035O3R		100	100
	11/23/2022 - 11/27/2022	Antlerless	EF035O4R			
35, 36,	10/15/2022 - 10/19/2022	Antlerless	EF035O1R	100		005
361	10/15/2022 - 10/19/2022	Either	EE035O1R	185		285
36, 361	11/23/2022 - 11/27/2022	Either	EE036O4R	40		40
	10/29/2022 - 11/06/2022	Antlerless	EF036O2R			
36, 361	11/12/2022 - 11/18/2022	Antlerless	EF036O3R		200	200
	11/23/2022 - 11/27/2022	Antlerless	EF036O4R			
	10/15/2022 - 10/19/2022	Antlered	EM038O1R	10		
38	10/15/2022 - 10/19/2022	Antlerless	EF038O1R	10		30
	11/23/2022 - 11/27/2022	Antlered	EM038O4R	10		
	10/29/2022 - 11/06/2022	Antlerless	EF038O2R			
38	11/12/2022 - 11/18/2022	Antlerless	EF038O3R		30	30
	11/23/2022 - 11/27/2022	Antlerless	EF038O4R			
	10/15/2022 - 10/19/2022	Antlered	EM039O1R	60		
	10/15/2022 - 10/19/2022	Antlerless	EF039O1R	10		
39	10/29/2022 - 11/06/2022	Antlered	EM039O2R	50		190
	11/12/2022 - 11/18/2022	Antlered	EM039O3R	50		
	11/23/2022 - 11/27/2022	Antlered	EM039O4R	20		
20	10/29/2022 - 11/06/2022	Antlerless	EF039O2R		20	20
39	11/12/2022 - 11/18/2022	Antlerless	EF039O3R		30	30

B. Regular Rifle Elk Seasons

Unit(s)	Season Dates	Sex	Hunt Code	License s (<u>2022</u> 2021)	Float Total (<u>2022</u> 2021)	Total Licenses (<u>2022</u> 2021)
	11/23/2022 - 11/27/2022	Antlerless	EF039O4R			·
	10/15/2022 - 10/19/2022	Antlerless	EF040O1R	36		
	10/15/2022 - 10/19/2022	Either	EE040O1R	28		
	10/29/2022 - 11/06/2022	Antlerless	EF040O2R	31		
40	10/29/2022 - 11/06/2022	Either	EE040O2R	26		224
40	11/12/2022 - 11/18/2022	Antlerless	EF040O3R	31		234
	11/12/2022 - 11/18/2022	Either	EE040O3R	26		
	11/23/2022 - 11/27/2022	Antlerless	EF040O4R	36		
	11/23/2022 - 11/27/2022	Either	EE040O4R	20		
41, 42,	10/15/2022 - 10/19/2022	Antlered	EM04101R	950		
52, 411, 421, 521	11/23/2022 - 11/27/2022	Antlered	EM041O4R	250		1200
41, 42, 52, 411, 421	10/15/2022 - 10/19/2022	Antlerless	EF041O1R	250		250
	10/29/2022 - 11/06/2022	Antlerless	EF04102R			
41	11/12/2022 - 11/18/2022	Antlerless	EF04103R		340	340
	11/23/2022 - 11/27/2022	Antlerless	EF04104R			
42	10/29/2022 - 11/06/2022	Antlerless	EF042O2R	300		300
42	11/12/2022 - 11/18/2022	Antlerless	EF042O3R		425	405
42	11/23/2022 - 11/27/2022	Antlerless	EF042O4R		425	425
43, 471	10/15/2022 - 10/19/2022	Antlerless	EF043O1R	75		300
43, 47 1	10/15/2022 - 10/19/2022	Either	EE043O1R	225		300
43	11/23/2022 - 11/27/2022	Either	EE043O4R	75		75
	10/29/2022 - 11/06/2022	Antlerless	EF043O2R			
43	11/12/2022 - 11/18/2022	Antlerless	EF043O3R		<u>820</u> 795	<u>820</u> 795
	11/23/2022 - 11/27/2022	Antlerless	EF043O4R			
44, 45, 47, 444	10/15/2022 - 10/19/2022	Antlered	EM044O1R	100		100
44	11/23/2022 - 11/27/2022	Antlered	EM044O4R	30		30
	10/15/2022 - 10/19/2022	Antlerless	EF044O1R			
44, 45,	10/29/2022 - 11/06/2022	Antlerless	EF044O2R		2510	<u>25</u> 10
47, 444	11/12/2022 - 11/18/2022	Antlerless	EF044O3R		<u>25</u> 10	<u>20</u> 10
	11/23/2022 - 11/27/2022	Antlerless	EF044O4R			
45	11/23/2022 - 11/27/2022	Antlered	EM045O4R	30		30
46	10/15/2022 - 10/19/2022	Antlered	EM046O1R	25		45

B. Regular Rifle Elk Seasons

Unit(s)	Season Dates	Sex	Hunt Code	License s (<u>2022</u> 2021)	Float Total (<u>2022</u> 2021)	Total Licenses (<u>2022</u> 2021)
	10/15/2022 - 10/19/2022	Antlerless	EF046O1R	20		,
	10/29/2022 - 11/06/2022	Antlered	EM046O2R			
46	11/12/2022 - 11/18/2022	Antlered	EM046O3R		60	60
	11/23/2022 - 11/27/2022	Antlered	EM046O4R			
	10/29/2022 - 11/06/2022	Antlerless	EF046O2R			
46	11/12/2022 - 11/18/2022	Antlerless	EF046O3R		60	60
	11/23/2022 - 11/27/2022	Antlerless	EF046O4R			
47	11/23/2022 - 11/27/2022	Antlered	EM047O4R	50		50
40	10/15/2022 - 10/19/2022	Antlered	EM048O1R	50		90
48	11/23/2022 - 11/27/2022	Antlerless	EF048O4R	30		80
	10/29/2022 - 11/06/2022	Antlered	EM048O2R			
48	11/12/2022 - 11/18/2022	Antlered	EM048O3R		40	40
	11/23/2022 - 11/27/2022	Antlered	EM048O4R			
40	10/29/2022 - 11/06/2022	Antlerless	EF048O2R		75	75
48	11/12/2022 - 11/18/2022	Antlerless	EF048O3R		75	75
	10/15/2022 - 10/19/2022	Antlered	EM049O1R	80		
40	10/29/2022 - 11/06/2022	Antlerless	EF049O2R	100		200
49	11/12/2022 - 11/18/2022	Antlerless	EF049O3R	100		380
	11/23/2022 - 11/27/2022	Antlerless	EF049O4R	100		
	10/29/2022 - 11/06/2022	Antlered	EM049O2R			
49	11/12/2022 - 11/18/2022	Antlered	EM049O3R		140	140
	11/23/2022 - 11/27/2022	Antlered	EM049O4R			
49 within	10/29/2022 - 11/06/2022	Antlerless	EF049S2R	50		
Lake County	11/12/2022 - 11/18/2022	Antlerless	EF049S3R	50		140
ONLY	11/23/2022 - 11/27/2022	Antlerless	EF049S4R	40		
50	10/15/2022 - 10/19/2022	Antlered	EM050O1R	30		30
	10/29/2022 - 11/06/2022	Antlered	EM050O2R			
50	11/12/2022 - 11/18/2022	Antlered	EM050O3R		160	160
	11/23/2022 - 11/27/2022	Antlered	EM050O4R			
	10/29/2022 - 11/06/2022	Antlerless	EF050O2R			
50	11/12/2022 - 11/18/2022	Antlerless	EF050O3R		350	350
	11/23/2022 - 11/27/2022	Antlerless	EF050O4R			
51	10/15/2022 - 10/19/2022	Antlered	EM05101R	40		70
31	10/15/2022 - 10/19/2022	Antlerless	EF05101R	30		70

B. Regular Rifle Elk Seasons

Unit(s)	Season Dates	Sex	Hunt Code	License s (<u>2022</u> 2021)	Float Total (<u>2022</u> 2021)	Total Licenses (<u>2022</u> 2021)
	10/29/2022 - 11/06/2022	Antlered	EM05102R			
51	11/12/2022 - 11/18/2022	Antlered	EM05103R		100	100
	11/23/2022 - 11/27/2022	Antlered	EM051O4R			
	10/29/2022 - 11/06/2022	Antlerless	EF05102R			
51	11/12/2022 - 11/18/2022	Antlerless	EF05103R		100	100
	11/23/2022 - 11/27/2022	Antlerless	EF05104R			
52	10/29/2022 - 11/06/2022	Antlerless	EF052O2R	205		205
52	11/12/2022 - 11/18/2022	Antlerless	EF052O3R		130	130
52	11/23/2022 - 11/27/2022	Antlerless	EF052O4R		130	130
	10/15/2022 - 10/19/2022	Antlered	EM053O1R	80		
	10/15/2022 - 10/19/2022	Antlerless	EF053O1R	20		
53	10/29/2022 - 11/06/2022	Antlerless	EF053O2R	30		000
55	11/12/2022 - 11/18/2022	Antlerless	EF053O3R	35		220
	11/23/2022 - 11/27/2022	Antlered	EM053O4R	25		
	11/23/2022 - 11/27/2022	Antlerless	EF053O4R	30		
	10/15/2022 - 10/19/2022	Antlered	EM054O1R	200		
	10/15/2022 - 10/19/2022	Antlerless	EF054O1R	40		
54	10/29/2022 - 11/06/2022	Antlerless	EF054O2R	50		480
34	11/12/2022 - 11/18/2022	Antlerless	EF054O3R	35		400
	11/23/2022 - 11/27/2022	Antlered	EM054O4R	125		
	11/23/2022 - 11/27/2022	Antlerless	EF054O4R	30		
	10/15/2022 - 10/19/2022	Antlered	EM055O1R	140		
	10/15/2022 - 10/19/2022	Antlerless	EF055O1R	175		
55	10/29/2022 - 11/06/2022	Antlerless	EF055O2R	200		665
33	11/12/2022 - 11/18/2022	Antlerless	EF055O3R	100		003
	11/23/2022 - 11/27/2022	Antlered	EM055O4R	40		
	11/23/2022 - 11/27/2022	Antlerless	EF055O4R	10		
	10/15/2022 - 10/19/2022	Antlered	EM056O1R	40		
	10/29/2022 - 11/06/2022	Antlered	EM056O2R	40		
	10/29/2022 - 11/06/2022	Antlerless	EF056O2R	50		
56	11/12/2022 - 11/18/2022	Antlered	EM056O3R	40		270
	11/12/2022 - 11/18/2022	Antlerless	EF056O3R	50		
_	11/23/2022 - 11/27/2022	Antlered	EM056O4R	20		
	11/23/2022 - 11/27/2022	Antlerless	EF056O4R	30		
57, 58	10/15/2022 - 10/19/2022	Antlered	EM057O1R	80		760

B. Regular Rifle Elk Seasons

Unit(s)	Season Dates	Sex	Hunt Code	License s (<u>2022</u> 2021)	Float Total (<u>2022</u> 2021)	Total Licenses (<u>2022</u> 2021)
	10/15/2022 - 10/19/2022	Antlerless	EF057O1R	100	,	Í
	10/29/2022 - 11/06/2022	Antlered	EM057O2R	80		
	10/29/2022 - 11/06/2022	Antlerless	EF057O2R	120		
	11/12/2022 - 11/18/2022	Antlered	EM057O3R	80		
	11/12/2022 - 11/18/2022	Antlerless	EF057O3R	120		
	11/23/2022 - 11/27/2022	Antlered	EM057O4R	80		
	11/23/2022 - 11/27/2022	Antlerless	EF057O4R	100		
	10/15/2022 - 10/19/2022	Antlered	EM059O1R	100		
59, 581	10/15/2022 - 10/19/2022	Antlerless	EF059O1R	50		330
	11/23/2022 - 11/27/2022	Antlered	EM059O4R	180		
	10/29/2022 - 11/06/2022	Antlerless	EF059O2R			
59, 581	11/12/2022 - 11/18/2022	Antlerless	EF059O3R		150	150
	11/23/2022 - 11/27/2022	Antlerless	EF059O4R			
60	10/15/2022 - 10/19/2022	Antlered	EM060O1R	45		
	10/15/2022 - 10/19/2022	Antlerless	EF060O1R	10		115
	10/29/2022 - 11/06/2022	Antlerless	EF060O2R	10		115
	11/23/2022 - 11/27/2022	Either	EE060O4R	50		
60	11/12/2022 - 11/18/2022	Antlerless	EF060O3R		20	20
60	11/23/2022 - 11/27/2022	Antlerless	EF060O4R		20	20
	10/15/2022 - 10/19/2022	Antlered	EM06101R	130		
	10/15/2022 - 10/19/2022	Antlerless	EF06101R	50		
61	10/29/2022 - 11/06/2022	Antlerless	EF06102R	170		755
	11/12/2022 - 11/18/2022	Antlerless	EF06103R	190		
	11/23/2022 - 11/27/2022	Antlerless	EF06104R	215		
	10/29/2022 - 11/06/2022	Antlered	EM06102R			
61	11/12/2022 - 11/18/2022	Antlered	EM06103R		180	180
	11/23/2022 - 11/27/2022	Antlered	EM06104R			
	10/15/2022 - 10/19/2022	Antlered	EM062O1R	285		
00	10/15/2022 - 10/19/2022	Antlerless	EF062O1R	60		5.45
62	10/29/2022 - 11/06/2022	Antlerless	EF062O2R	100		545
	11/23/2022 - 11/27/2022	Either	EE062O4R	100		
25	11/12/2022 - 11/18/2022	Antlerless	EF062O3R		400	400
62	11/23/2022 - 11/27/2022	Antlerless	EF062O4R		100	100
	10/15/2022 - 10/19/2022	Antlered	EM063O1R	150		000
63	10/15/2022 - 10/19/2022	Antlerless	EF063O1R	70		390

B. Regular Rifle Elk Seasons

Unit(s)	Season Dates	Sex	Hunt Code	License s (<u>2022</u> 2021)	Float Total (<u>2022</u> 2021)	Total Licenses (<u>2022</u> 2021)
	10/29/2022 - 11/06/2022	Antlerless	EF063O2R	80		
	11/12/2022 - 11/18/2022	Antlerless	EF063O3R	45		
	11/23/2022 - 11/27/2022	Antlered	EM063O4R	15		
	11/23/2022 - 11/27/2022	Antlerless	EF063O4R	30		
	10/15/2022 - 10/19/2022	Antlerless	EF064O1R	180		
64, 65	10/15/2022 - 10/19/2022	Either	EE064O1R	<u>450</u> 400		1005 955
04, 05	10/29/2022 - 11/06/2022	Antlerless	EF064O2R	<u>275</u> 300		1005 999
	11/23/2022 - 11/27/2022	Either	EE064O4R	<u>100</u> 75		
64.65	11/12/2022 - 11/18/2022	Antlerless	EF064O3R		240260	240260
64, 65	11/23/2022 - 11/27/2022	Antlerless	EF064O4R		<u>310</u> 360	<u>310</u> 360
	10/15/2022 - 10/19/2022	Antlered	EM066O1R	230		
	10/15/2022 - 10/19/2022	Antlerless	EF066O1R	115		
66	10/29/2022 - 11/06/2022	Antlered	EM066O2R	190		
	10/29/2022 - 11/06/2022	Antlerless	EF066O2R	140		
	11/12/2022 - 11/18/2022	Antlered	EM066O3R	125		1085
	11/12/2022 - 11/18/2022	Antlerless	EF066O3R	150		
	11/23/2022 - 11/27/2022	Antlered	EM066O4R	35		
	11/23/2022 - 11/27/2022	Antlerless	EF066O4R	100		
	10/15/2022 - 10/19/2022	Antlered	EM067O1R	190		
	10/15/2022 - 10/19/2022	Antlerless	EF067O1R	85		
	10/29/2022 - 11/06/2022	Antlered	EM067O2R	180		
67	10/29/2022 - 11/06/2022	Antlerless	EF067O2R	130		000
67	11/12/2022 - 11/18/2022	Antlered	EM067O3R	110		980
	11/12/2022 - 11/18/2022	Antlerless	EF067O3R	150		
	11/23/2022 - 11/27/2022	Antlered	EM067O4R	35		
	11/23/2022 - 11/27/2022	Antlerless	EF067O4R	100		
60 604	10/15/2022 - 10/19/2022	Antlered	EM068O1R	375		EOE
68, 681	11/23/2022 - 11/27/2022	Antlered	EM068O4R	130		505
	10/29/2022 - 11/06/2022	Antlerless	EF068O2R	<u>20</u> 10		
68	11/12/2022 - 11/18/2022	Antlerless	EF068O3R	<u>20</u> 10		<u>60</u> 30
	11/23/2022 - 11/27/2022	Antlerless	EF068O4R	<u>20</u> 10		
	10/15/2022 - 10/19/2022	Antlered	EM069O1R	70		
60.04	10/29/2022 - 11/06/2022	Antlered	EM069O2R	75		200265
69, 84	10/29/2022 - 11/06/2022	Antlerless	EF069O2R	75		<u>390</u> 365
	11/12/2022 - 11/18/2022	Antlered	EM069O3R	40		

B. Regular Rifle Elk Seasons

Unit(s)	Season Dates	Sex	Hunt Code	License s (<u>2022</u> 2021)	Float Total (<u>2022</u> 2021)	Total Licenses (<u>2022</u> 2021)
	11/12/2022 - 11/18/2022	Antlerless	EF069O3R	<u>60</u> 35		,
	11/23/2022 - 11/27/2022	Antlered	EM069O4R	40		
	11/23/2022 - 11/27/2022	Antlerless	EF069O4R	30		
	10/15/2022 - 10/19/2022	Antlered	EM070O1R	150		
	10/15/2022 - 10/19/2022	Antlerless	EF070O1R	50		
70	10/29/2022 - 11/06/2022	Antlerless	EF070O2R	100		460
70	11/12/2022 - 11/18/2022	Antlerless	EF070O3R	100		400
	11/23/2022 - 11/27/2022	Antlered	EM070O4R	40		
	11/23/2022 - 11/27/2022	Antlerless	EF070O4R	20		
74 70	10/15/2022 - 10/19/2022	Antlered	EM07101R	550		
71, 72, 73, 711	10/15/2022 - 10/19/2022	Antlerless	EF07101R	40		665
75, 711	11/23/2022 - 11/27/2022	Antlered	EM071O4R	75		
	10/29/2022 - 11/06/2022	Antlerless	EF07102R			
71	11/12/2022 - 11/18/2022	Antlerless	EF07103R		10	10
	11/23/2022 - 11/27/2022	Antlerless	EF071O4R			
	10/29/2022 - 11/06/2022	Antlerless	EF072O2R			
72	11/12/2022 - 11/18/2022	Antlerless	EF072O3R		10	10
	11/23/2022 - 11/27/2022	Antlerless	EF072O4R			
	10/29/2022 - 11/06/2022	Antlerless	EF073O2R			10
73	11/12/2022 - 11/18/2022	Antlerless	EF073O3R		10	
	11/23/2022 - 11/27/2022	Antlerless	EF073O4R			
	10/15/2022 - 10/19/2022	Antlered	EM074O1R	275		
74, 741	10/15/2022 - 10/19/2022	Antlerless	EF074O1R	15		330
	11/23/2022 - 11/27/2022	Antlered	EM074O4R	40		
	10/29/2022 - 11/06/2022	Antlerless	EF074O2R			
74	11/12/2022 - 11/18/2022	Antlerless	EF074O3R		20	20
	11/23/2022 - 11/27/2022	Antlerless	EF074O4R			
	10/15/2022 - 10/19/2022	Antlered	EM075O1R	<u>325</u> 350		
75, 751	10/15/2022 - 10/19/2022	Antlerless	EF075O1R	20		<u>425</u> 450
	11/23/2022 - 11/27/2022	Antlered	EM075O4R	80		
	10/29/2022 - 11/06/2022	Antlerless	EF075O2R			
75, 751	11/12/2022 - 11/18/2022	Antlerless	EF075O3R		90	90
	11/23/2022 - 11/27/2022	Antlerless	EF075O4R			
70	10/15/2022 - 10/19/2022	Antlered	EM076O1R	190		000000
76 ⊢	10/29/2022 - 11/06/2022	Antlered	EM076O2R	<u>50</u> 60		<u>890</u> 860

B. Regular Rifle Elk Seasons

Unit(s)	Season Dates	Sex	Hunt Code	License s (<u>2022</u> 2021)	Float Total (<u>2022</u> 2021)	Total Licenses (<u>2022</u> 2021)
	10/29/2022 - 11/06/2022	Antlerless	EF076O2R	200	,	
	11/12/2022 - 11/18/2022	Antlered	EM076O3R	<u>10</u> 30		
	11/12/2022 - 11/18/2022	Antlerless	EF076O3R	<u>220</u> 200		
	11/23/2022 - 11/27/2022	Antlerless	EF076O4R	<u>220</u> 180		
	10/15/2022 - 10/19/2022	Antlered	EM07701R	<u>800</u> 690		
	10/15/2022 - 10/19/2022	Antlerless	EF07701R	30		
77, 78,	10/29/2022 - 11/06/2022	Antlerless	EF077O2R	60		1015005
771	11/12/2022 - 11/18/2022	Antlerless	EF077O3R	35		<u>1015</u> 905
	11/23/2022 - 11/27/2022	Antlered	EM077O4R	80		
	11/23/2022 - 11/27/2022	Antlerless	EF077O4R	10		
	10/15/2022 - 10/19/2022	Antlered	EM079O1R	165		
79 north	10/15/2022 - 10/19/2022	Antlerless	EF07901R	50		
and	10/29/2022 - 11/06/2022	Antlered	EM079O2R	100		
west of	10/29/2022 - 11/06/2022	Antlerless	EF07902R	100		740
Colo 112	11/12/2022 - 11/18/2022	Antlered	EM079O3R	100		
112	11/12/2022 - 11/18/2022	Antlerless	EF07903R	100		
	11/23/2022 - 11/27/2022	Antlerless	EF079O4R	125		
80, 81	10/15/2022 - 10/19/2022	Antlered	EM080O1R	450		490
00, 01	11/23/2022 - 11/27/2022	Antlered	EM080O4R	40		490
	10/29/2022 - 11/06/2022	Antlerless	EF080O2R	50		
80	11/12/2022 - 11/18/2022	Antlerless	EF080O3R	50		150
	11/23/2022 - 11/27/2022	Antlerless	EF080O4R	50		
	10/29/2022 - 11/06/2022	Antlerless	EF08102R	50		
81	11/12/2022 - 11/18/2022	Antlerless	EF08103R	50		150
	11/23/2022 - 11/27/2022	Antlerless	EF08104R	50		
	10/15/2022 - 10/19/2022	Antlerless	EF082O1R	25		
82	10/15/2022 - 10/19/2022	Either	EE08201R	300		
public	10/29/2022 - 11/06/2022	Antlerless	EF082O2R	200		025940
lands	11/12/2022 - 11/18/2022	Antlerless	EF082O3R	<u>240</u> 200		<u>925</u> 840
only	11/23/2022 - 11/27/2022	Antlerless	EF082O4R	<u>60</u> 40		
	11/23/2022 - 11/27/2022	Either	EE082O4R	<u>100</u> 75		
	10/15/2022 - 10/19/2022	Either	EE083O1R	175		
83	10/29/2022 - 11/06/2022	Either	EE083O2R	<u>200</u> 175		745605
03	11/12/2022 - 11/18/2022	Either	EE083O3R	200		<u>745</u> 685
	11/23/2022 - 11/27/2022	Antlerless	EF083O4R	<u>20</u> 10		

B. Regular Rifle Elk Seasons

Unit(s)	Season Dates	Sex	Hunt Code	License s (<u>2022</u> 2021)	Float Total (<u>2022</u> 2021)	Total Licenses (<u>2022</u> 2021)
	11/23/2022 - 11/27/2022	Either	EE083O4R	<u>150</u> 125	,	
	10/15/2022 - 10/19/2022	Either	EE085O1R	100		
85, 140, 851	10/29/2022 - 11/06/2022	Antlerless	EF085O2R	50		
except Bosque	11/12/2022 - 11/18/2022	Antlerless	EF085O3R	50		400
del Oso SWA	11/23/2022 - 11/27/2022	Antlerless	EF085O4R	50		
OWA	11/23/2022 - 11/27/2022	Either	EE085O4R	150		
86, 691,	10/15/2022 - 10/19/2022	Either	EE086O1R	170		260
861	11/23/2022 - 11/27/2022	Either	EE086O4R	90		260
	10/29/2022 - 11/06/2022	Antlerless	EF086O2R			
86, 691, 861	11/12/2022 - 11/18/2022	Antlerless	EF086O3R		200	200
001	11/23/2022 - 11/27/2022	Antlerless	EF086O4R			
104	10/15/2022 - 10/19/2022	Antlered	EM104O1R	30		30
	10/29/2022 - 11/06/2022	Antlered	EM104O2R			
104	11/12/2022 - 11/18/2022	Antlered	EM104O3R		85	85
	11/23/2022 - 11/27/2022	Antlered	EM104O4R			
131	11/23/2022 - 11/27/2022	Antlered	EM13104R	60		60
	10/29/2022 - 11/06/2022	Antlerless	EF13102R			
131	11/12/2022 - 11/18/2022	Antlerless	EF13103R		200	200
	11/23/2022 - 11/27/2022	Antlerless	EF13104R			
133, 134, 141, 142	11/23/2022 - 11/27/2022	Antlered	EM133O4R	30		30
	11/12/2022 - 11/18/2022	Antlerless	EF16103R	260		
161	11/23/2022 - 11/27/2022	Antlerless	EF16104R	150		510
	11/23/2022 - 11/27/2022	Either	EE16104R	100		
171	11/23/2022 - 11/27/2022	Either	EE17104R	60		60
	10/29/2022 - 11/06/2022	Antlerless	EF18102R	160		
181	11/12/2022 - 11/18/2022	Antlerless	EF18103R	205		600
	11/23/2022 - 11/27/2022	Antlerless	EF18104R	235		
191	10/15/2022 - 10/19/2022	Antlered	EM19101R	50		50
	10/29/2022 - 11/06/2022	Antlered	EM191O2R			
191	11/12/2022 - 11/18/2022	Antlered	EM19103R		330	330
	11/23/2022 - 11/27/2022	Antlered	EM19104R			

B. Regular Rifle Elk Seasons

Unit(s)	Season Dates	Sex	Hunt Code	License s (<u>2022</u> 2021)	Float Total (<u>2022</u> 2021)	Total Licenses (<u>2022</u> 2021)
	10/29/2022 - 11/06/2022	Antlerless	EF19102R			
191	11/12/2022 - 11/18/2022	Antlerless	EF19103R		100	100
	11/23/2022 - 11/27/2022	Antlerless	EF19104R			
	10/15/2022 - 10/19/2022	Antlerless	EF20101R	30		
201	10/29/2022 - 11/06/2022	Antlerless	EF20102R	55		155
201	11/12/2022 - 11/18/2022	Antlerless	EF20103R	30		100
	11/23/2022 - 11/27/2022	Antlerless	EF20104R	40		
214	10/15/2022 - 10/19/2022	Antlered	EM214O1R	100		100
214	11/23/2022 - 11/27/2022	Antlered	EM214O4R	10		10
	10/29/2022 - 11/06/2022	Antlerless	EF214O2R			
214	11/12/2022 - 11/18/2022	Antlerless	EF214O3R		400	400
	11/23/2022 - 11/27/2022	Antlerless	EF21404R			
231	11/23/2022 - 11/27/2022	Antlered	EM231O4R	60		60
	10/29/2022 - 11/06/2022	Antlerless	EF23102R			
231	11/12/2022 - 11/18/2022	Antlerless	EF23103R		200	200
	11/23/2022 - 11/27/2022	Antlerless	EF23104R			
	10/15/2022 - 10/19/2022	Antlerless	EF37101R	<u>60</u> 65		
	10/15/2022 - 10/19/2022	Either	EE37101R	<u>160</u> 180		
371	10/29/2022 - 11/06/2022	Antlerless	EF37102R	<u>110</u> 120		<u>685</u> 760
3/1	11/12/2022 - 11/18/2022	Antlerless	EF37103R	<u>125</u> 140		
	11/23/2022 - 11/27/2022	Antlerless	EF37104R	<u>130</u> 145		
	11/23/2022 - 11/27/2022	Either	EE37104R	<u>100</u> 110		
	10/15/2022 - 10/19/2022	Antlered	EM39101R			
391	10/29/2022 - 11/06/2022	Antlered	EM391O2R		60	60
391	11/12/2022 - 11/18/2022	Antlered	EM391O3R		00	00
	11/23/2022 - 11/27/2022	Antlered	EM391O4R			
411	10/29/2022 - 11/06/2022	Antlerless	EF41102R	65		65
411	11/12/2022 - 11/18/2022	Antlerless	EF41103R		65	65
411	11/23/2022 - 11/27/2022	Antlerless	EF41104R		00	00
	10/29/2022 - 11/06/2022	Antlerless	EF42102R			
421	11/12/2022 - 11/18/2022	Antlerless	EF42103R		490	490
	11/23/2022 - 11/27/2022	Antlerless	EF42104R			
444	11/23/2022 - 11/27/2022	Antlered	EM444O4R	50		50
461	10/15/2022 - 10/19/2022	Antlered	EM46101R		50	50
401	10/29/2022 - 11/06/2022	Antlered	EM461O2R		50	50

B. Regular Rifle Elk Seasons

Unit(s)	Season Dates	Sex	Hunt Code	License s (<u>2022</u> 2021)	Float Total (<u>2022</u> 2021)	Total Licenses (<u>2022</u> 2021)
	11/12/2022 - 11/18/2022	Antlered	EM46103R		,	,
	11/23/2022 - 11/27/2022	Antlered	EM461O4R			
	10/15/2022 - 10/19/2022	Antlerless	EF46101R			
461	10/29/2022 - 11/06/2022	Antlerless	EF46102R		10	10
401	11/12/2022 - 11/18/2022	Antlerless	EF46103R		10	10
	11/23/2022 - 11/27/2022	Antlerless	EF46104R			
471	11/23/2022 - 11/27/2022	Either	EE47104R	25		25
	10/29/2022 - 11/06/2022	Antlerless	EF47102R			
471	11/12/2022 - 11/18/2022	Antlerless	EF47103R		60	60
	11/23/2022 - 11/27/2022	Antlerless	EF47104R			
481	10/15/2022 - 10/19/2022	Antlered	EM48101R	60		60
	10/29/2022 - 11/06/2022	Antlered	EM481O2R			
481	11/12/2022 - 11/18/2022	Antlered	EM48103R		140	140
	11/23/2022 - 11/27/2022	Antlered	EM481O4R			
	10/29/2022 - 11/06/2022	Antlerless	EF48102R			
481	11/12/2022 - 11/18/2022	Antlerless	EF48103R		150	150
	11/23/2022 - 11/27/2022	Antlerless	EF48104R			
500	10/15/2022 - 10/19/2022	Antlered	EM500O1R	70		70
	10/29/2022 - 11/06/2022	Antlered	EM500O2R			
500	11/12/2022 - 11/18/2022	Antlered	EM500O3R		100	100
	11/23/2022 - 11/27/2022	Antlered	EM500O4R			
	10/29/2022 - 11/06/2022	Antlerless	EF500O2R			
500	11/12/2022 - 11/18/2022	Antlerless	EF500O3R		300	300
	11/23/2022 - 11/27/2022	Antlerless	EF500O4R			
501	10/15/2022 - 10/19/2022	Antlered	EM50101R	25		25
	10/29/2022 - 11/06/2022	Antlered	EM50102R			
501	11/12/2022 - 11/18/2022	Antlered	EM50103R		85	85
	11/23/2022 - 11/27/2022	Antlered	EM50104R			
	10/29/2022 - 11/06/2022	Antlerless	EF501O2R			
501	11/12/2022 - 11/18/2022	Antlerless	EF501O3R		150	150
	11/23/2022 - 11/27/2022	Antlerless	EF501O4R			
	10/15/2022 - 10/19/2022	Antlered	EM51101R	75		
511	10/15/2022 - 10/19/2022	Antlerless	EF51101R	30		205
	11/23/2022 - 11/27/2022	Antlered	EM51104R	100		
511	10/29/2022 - 11/06/2022	Antlerless	EF51102R		100	100

B. Regular Rifle Elk Seasons

Unit(s)	Season Dates	Sex	Hunt Code	License s (<u>2022</u> 2021)	Float Total (<u>2022</u> 2021)	Total Licenses (<u>2022</u> 2021)
	11/12/2022 - 11/18/2022	Antlerless	EF51103R			
	11/23/2022 - 11/27/2022	Antlerless	EF51104R			
521	10/15/2022 - 10/19/2022	Antlerless	EF52101R	50		50
	10/29/2022 - 11/06/2022	Antlerless	EF52102R			
521	11/12/2022 - 11/18/2022	Antlerless	EF52103R		25	25
	11/23/2022 - 11/27/2022	Antlerless	EF52104R			
	10/15/2022 - 10/19/2022	Antlered	EM55101R	60		
	10/15/2022 - 10/19/2022	Antlerless	EF55101R	60		
551	10/29/2022 - 11/06/2022	Antlerless	EF55102R	90		300
331	11/12/2022 - 11/18/2022	Antlerless	EF55103R	70		300
	11/23/2022 - 11/27/2022	Antlered	EM551O4R	10		
	11/23/2022 - 11/27/2022	Antlerless	EF55104R	10		
	10/15/2022 - 10/19/2022	Antlered	EM56101R	30		
	10/29/2022 - 11/06/2022	Antlered	EM56102R	30		
	10/29/2022 - 11/06/2022	Antlerless	EF56102R	30		
561	11/12/2022 - 11/18/2022	Antlered	EM56103R	30		185
	11/12/2022 - 11/18/2022	Antlerless	EF56103R	30		
	11/23/2022 - 11/27/2022	Antlered	EM561O4R	15		
	11/23/2022 - 11/27/2022	Antlerless	EF56104R	20		
	10/29/2022 - 11/06/2022	Antlerless	EF68102R	<u>20</u> 10		
681	11/12/2022 - 11/18/2022	Antlerless	EF68103R	<u>20</u> 10		<u>60</u> 30
	11/23/2022 - 11/27/2022	Antlerless	EF68104R	<u>20</u> 10		
711	11/23/2022 - 11/27/2022	Antlerless	EF71104R	10		10
711	10/29/2022 - 11/06/2022	Antlerless	EF71102R		10	10
711	11/12/2022 - 11/18/2022	Antlerless	EF71103R		10	10
	10/29/2022 - 11/06/2022	Antlerless	EF74102R			
741	11/12/2022 - 11/18/2022	Antlerless	EF74103R		25	25
	11/23/2022 - 11/27/2022	Antlerless	EF74104R			
851	10/15/2022 - 10/19/2022	Antlered	EM85101R	5		
Bosque del Oso	10/29/2022 - 11/06/2022	Antlered	EM851O2R	5		20
SWA	11/12/2022 - 11/18/2022	Antlered	EM85103R	5		20
only	11/23/2022 - 11/27/2022	Antlered	EM851O4R	5		

- B. Regular Rifle Elk Seasons
 - 1. Separate and Combined Rifle Seasons, Dates, Units (as described in Chapter 0 of these regulations), Limited License Numbers or Unlimited Licenses as shown by hunt code.

Unit(s)	Season Dates	Sex	Hunt Code	License s (<u>2022</u> 2021)	Float Total (<u>2022</u> 2021)	Total Licenses (<u>2022</u> 2021)
851 Bosque del Oso SWA only	11/12/2022 - 11/18/2022	Antlerless	EF85103R	5		5
851 Bosque del Oso	10/29/2022 - 11/06/2022	Either	EE851K2R	2		4
SWA only Youth Only	11/12/2022 - 11/18/2022	Either	EE851K3R	2		4
		<u>55323</u> 55733	18275 18565	73598 74298		

#257 - RIFLE AND ASSOCIATED METHODS ELK SEASONS - ANY LAWFUL METHOD OF TAKE PERMITTED DURING THESE SEASONS

- B. Regular Rifle Elk Seasons
 - 2. Sum of Licenses by Season and Sex (20222021)

	1st Season Season Dates: 10/15/2022 - 10/19/2022	2nd Season Season Dates: 10/29/2022 - 11/06/2022	3rd Season Season Dates: 11/12/2022 - 11/18/2022	4th Season Season Dates: 11/23/2022 - 11/27/2022	Float Total (<u>2022<mark>2021</mark>)</u>	Total Licenses (<u>2022<mark>2021</mark>)</u>
Antlered	<u>13000</u> 13325	<u>820</u> 830	<u>610</u> 630	<u>3525</u> 3550	<u>3605</u> 3645	<u>21560</u> 21980
Antierless	<u>7771</u> 7821	<u>7006</u> 7056	<u>5991</u> 5956	<u>6976</u> 6961	<u>14670</u> 14920	<u>42414</u> 42714
Either	<u>5303</u> 5328	<u>228</u> 203	228	3865 <mark>3845</mark>	0	<u>9624</u> 9604
Totals	<u>26074</u> 26474	<u>8054</u> 8089	<u>6829</u> 6814	<u>14366</u> 14356	18565 <u>18275</u>	73598 <mark>74298</mark>

- C. Private Land Only Elk Seasons
 - 1. Private Land Only Season Dates, Units (as described in Chapter 0 of these regulations), and Limited Licenses.
 - a. All applicants for "Private Land Only" licenses must obtain permission to hunt from at least one private landowner within the game management unit prior to hunting.

Unit(s)	Season Dates	Sex	Hunt Code	Licenses (<u>2022</u> 202	Float Total (2022 <mark>20</mark>	Total Licenses (2022202
				4)	21)	4)
1	08/15/2022 - 01/15/2023	Antlerless	EF001P5R	10		10
3, 4, 5, 214, 301, 441	10/15/2022 - 10/19/2022	Either	EE003P1R	400		400
3, 4, 5, 301, 441	10/29/2022 - 12/31/2022	Antlerless	EF003P5R	700		700
6, 16, 17,	08/15/2022 - 01/31/2023	Antlerless	EF006P5R	<u>400</u> 300		470 420
161, 171	10/15/2022 - 10/19/2022	Either	EE006P1R	70		<u>470</u> 420
7, 8	09/01/2022 - 01/31/2023	Antlerless	EF007P5R	200		200
9	09/01/2022 - 01/31/2023	Antlerless	EF009P5R	<u>155</u> 145		<u>155</u> 145
10	08/15/2022 - 01/15/2023	Antlerless	EF010P5R	150		150
11, 12, 13, 23, 24, 25, 26, 33, 34, 131, 211, 231	10/15/2022 - 10/19/2022	Either	EE011P1R	700		700
11, 12, 13, 23, 24, 211	10/01/2022 - 11/30/2022	Antlerless	EF011P5R	1100		1100
14, 214	12/01/2022 - 12/31/2022	Antlerless	EF014P5R	150		150
	09/01/2022 - 01/31/2023	Antlerless	EF015P5R	300		
	10/15/2022 - 10/19/2022	Either	EE015P1R	75		
15	10/29/2022 - 11/06/2022	Either	EE015P2R	75		600
	11/12/2022 - 11/18/2022	Either	EE015P3R	75		
	11/23/2022 - 11/27/2022	Either	EE015P4R	75		
18	09/01/2022 - 01/31/2023	Antlerless	EF018P5R	300		300
18, 181	10/15/2022 - 10/19/2022	Either	EE018P1R	360		720
10, 101	11/23/2022 – 11/27/2022	Either	EE018P4R	360	720	
19	09/01/2022 - 01/31/2023	Antlerless	EF019P5R	150		150
20	09/01/2022 - 01/31/2023	Antlerless	EF020P5R	<u>350</u> 375		<u>350</u> 375
21, 22, 30, 31, 32	10/15/2022 - 10/19/2022	Either	EE021P1R	125		125

- C. Private Land Only Elk Seasons
 - 1. Private Land Only Season Dates, Units (as described in Chapter 0 of these regulations), and Limited Licenses.
 - a. All applicants for "Private Land Only" licenses must obtain permission to hunt from at least one private landowner within the game management unit prior to hunting.

management unit upon wi			ch the license holder has permission to hunt.			
Unit(s)	Season Dates	Sex	Hunt Code	Licenses (<u>2022</u> 202 4)	Float Total (<u>2022</u> 20 21)	Total Licenses (<u>2022</u> 202 4)
22, 31, 32	10/15/2022 - 12/30/2022	Antlerless	EF022P5R	350		350
23, 24	12/01/2022 - 12/31/2022	Antlerless	EF023P5R	150		150
25, 26, 231	08/15/2022 - 01/15/2023	Antlerless	EF025P5R	250		250
	09/01/2022 - 01/31/2023	Antlerless	EF027P5R	125		
27	10/15/2022 - 10/19/2022	Either	EE027P1R	100		325
	11/23/2022 - 11/27/2022	Either	EE027P4R	100		
	09/01/2022 - 01/31/2023	Antlerless	EF028P5R	<u>180225</u>		
28, 37	10/15/2022 - 10/19/2022	Either	EE028P1R	<u>180</u> 200		<u>540</u> 625
	11/23/2022 - 11/27/2022	Either	EE028P4R	<u>180</u> 200		
29	09/01/2022 - 01/31/2023	Antlerless	EF029P5R	90		90
33	11/23/2022 - 11/27/2022	Either	EE033P4R	25		125
33	12/01/2022 - 01/31/2023	Antlerless	EF033P5R	100		125
34	08/15/2022 - 01/15/2023	Antlerless	EF034P5R	10		10
35	08/15/2022 - 01/15/2023	Antlerless	EF035P5R	75		75
35, 36, 361	10/15/2022 - 10/19/2022	Either	EE035P1R	30		30
36, 361	08/15/2022 - 01/15/2023	Antlerless	EF036P5R	65		65
38	09/01/2022 - 01/31/2023	Antlerless	EF038P5R	10		10
39	09/01/2022 - 01/31/2023	Antlerless	EF039P5R	25		25
40	09/01/2022 - 11/30/2022	Antlerless	EF040P5R	100		100
41, 42, 52, 411,	10/15/2022 - 10/19/2022	Either	EE041P1R	200		350
421, 521	11/23/2022 - 11/27/2022	Either	EE041P4R	150		550
41	09/01/2022 - 01/31/2023	Antlerless	EF041P5R	200		200
42	12/01/2022 - 01/31/2023	Antlerless	EF042P5R	275		275
43	08/15/2022 - 01/15/2023	Antlerless	EF043P5R	<u>100</u> 125		<u>100</u> 125
43, 471	10/15/2022 - 10/19/2022	Either	EE043P1R	10		10
46	09/01/2022 - 01/31/2023	Antlerless	EF046P5R	30		30
50	09/01/2022 - 01/31/2023	Antlerless	EF050P5R	30		30
51	09/01/2022 - 01/31/2023	Antlerless	EF051P5R	200		200

- C. Private Land Only Elk Seasons
 - 1. Private Land Only Season Dates, Units (as described in Chapter 0 of these regulations), and Limited Licenses.
 - a. All applicants for "Private Land Only" licenses must obtain permission to hunt from at least one private landowner within the game management unit prior to hunting.

management un		t apon winor	1 1110 11001100 1	noider has permission to		
Unit(s)	Season Dates	Sex	Hunt Code	Licenses (<u>2022</u> 202 4)	Float Total (<u>2022</u> 20 21)	Total Licenses (<u>2022</u> 202 4)
52	12/01/2022 - 01/31/2023	Antlerless	EF052P5R	75		75
53, 63	10/15/2022 - 10/19/2022	Either	EE053P1R	85		150
55, 65	11/23/2022 - 11/27/2022	Either	EE053P4R	65		130
53, 63 - Delta County only	12/01/2022 - 01/31/2023	Antlerless	EF053P5R	85		85
54 - area bounded on the N by South Castle Creek, CR 730, Carbon Creek and Squaw Gulch; on the E by Colo 135; on S by U.S. 50; on W by Gunniso n River, Antelope Creek, CR 818, CR 727 and USFS Trail 438.	08/31/2022 - 11/18/2022	Antlerless	EF054P5R	75		75
56	09/01/2022 - 01/31/2023	Antlerless	EF056P5R	10		10
57, 58	09/01/2022 - 01/31/2023	Antlerless	EF057P5R	250		250
59	09/01/2022 - 01/31/2023	Antlerless	EF059P5R	20		20
60	09/01/2022 - 12/31/2022	Antlerless	EF060P5R	80		100

- C. Private Land Only Elk Seasons
 - 1. Private Land Only Season Dates, Units (as described in Chapter 0 of these regulations), and Limited Licenses.
 - a. All applicants for "Private Land Only" licenses must obtain permission to hunt from at least one private landowner within the game management unit prior to hunting.

				Licenses	Float Total	Total Licenses
Unit(s)	Season Dates	Sex	Hunt Code	(<u>2022202</u> 1)	(<u>202220</u> 21)	(<u>2022</u> 202 4)
	10/15/2022 - 10/19/2022	Either	EE060P1R	10		
	11/23/2022 - 11/27/2022	Either	EE060P4R	10		
61	12/15/2022 - 01/15/2023	Antlerless	EF061P5R	50		50
62	10/15/2022 - 10/19/2022	Either	EE062P1R	75		150
02	11/23/2022 – 11/27/2022	Either	EE062P4R	75		150
	10/29/2022 - 11/06/2022	Antlerless	EF062P2R			
62	11/12/2022 - 11/18/2022	Antlerless	EF062P3R		170	170
	11/23/2022 - 11/27/2022	Antlerless	EF062P4R			
63 - West of Hwy 92	08/15/2022 - 11/27/2022	Antlerless	EF063P5R	200		200
	10/15/2022 - 10/19/2022	Antlerless	EF064P1R	100		
64, 65	10/15/2022 - 10/19/2022	Either	EE064P1R	130		315
	11/23/2022 - 11/27/2022	Either	EE064P4R	85		
	10/29/2022 - 11/06/2022	Antlerless	EF064P2R			
64, 65	11/12/2022 - 11/18/2022	Antlerless	EF064P3R		300	300
	11/23/2022 - 11/27/2022	Antlerless	EF064P4R			
64	12/01/2022 - 12/31/2022	Antlerless	EF064P5R	25		25
68	09/01/2022 - 12/31/2022	Antlerless	EF068P5R	10		10
69, 84	09/01/2022 - 01/31/2023	Antlerless	EF069P5R	<u>200</u> 125		<u>200</u> 125
	10/15/2022 - 10/19/2022	Either	EE070P1R	140		
70	11/23/2022 - 11/27/2022	Either	EE070P4R	60		220
	12/01/2022 - 12/15/2022	Antlerless	EF070P5R	20		
	10/29/2022 - 11/06/2022	Antlerless	EF070P2R			
70	11/12/2022 - 11/18/2022	Antlerless	EF070P3R		125	125
	11/23/2022- 11/27/2022	Antlerless	EF070P4R			
	10/15/2022 - 10/19/2022	Antlered	EM071P1R	75		
71, 72, 73, 711	10/15/2022 - 10/19/2022	Antlerless	EF071P1R	10		135
	11/23/2022 - 11/27/2022	Antlered	EM071P4R	30		
	11/23/2022 - 11/27/2022	Antlerless	EF071P4R	20		

- C. Private Land Only Elk Seasons
 - 1. Private Land Only Season Dates, Units (as described in Chapter 0 of these regulations), and Limited Licenses.
 - a. All applicants for "Private Land Only" licenses must obtain permission to hunt from at least one private landowner within the game management unit prior to hunting.

management uni		t upon winci	i tile licelise i	loluel lias p	permission to nunt.	
Unit(s)	Season Dates	Sex	Hunt Code	Licenses (<u>2022</u> 202 4)	Float Total (<u>2022</u> 20 21)	Total Licenses (<u>2022</u> 202 4)
72, 711 - South and west of the Dolores River within Dolores County	09/01/2022 - 09/30/2022	Antlerless	EF072P5R	20		20
	10/15/2022 - 10/19/2022	Antlered	EM074P1R	15		
74 744	10/15/2022 - 10/19/2022	Antlerless	EF074P1R	10		45
74, 741	11/23/2022 - 11/27/2022	Antlered	EM074P4R	10		45
	11/23/2022 - 11/27/2022	Antlerless	EF074P4R	10		
75, 751	11/23/2022 - 11/27/2022	Antlered	EM075P4R	25		35
75, 751	11/23/2022 - 11/27/2022	Antlerless	EF075P4R	10		33
77, 78,	10/15/2022 - 10/19/2022 10/15/2022 - 10/19/2022	Antlered Antlerless	EM077P1R EF077P1R	<u>75</u> 60		125
771	44/00/0000 44/07/0000					
	11/23/2022 - 11/27/2022	Antlered	EM077P4R	<u>30</u> 25		
00	11/23/2022 - 11/27/2022 09/01/2022 - 01/31/2023	Antlerless	EF077P4R	10		00
80	09/01/2022 - 01/31/2023	Antlerless	EF080P5R	20		20
81	10/15/2022 - 10/19/2022	Antlerless	EF081P5R	20		20
05 140	10,10,2022 10,10,2022	Either	EE085P1R	300		
85, 140, 851	10/15/2022 - 11/30/2022	Antlerless	EF085P5R	175		665
	12/01/2022 - 12/31/2022	Antlerless	EF085P6R	190		
86, 691,	09/01/2022 - 01/31/2023	Antlerless	EF086P5R	300		255
861	10/15/2022 - 10/19/2022	Either	EE086P1R	55		355
104	09/01/2022 - 01/31/2023	Antlerless	EF104P5R	300		300

- C. Private Land Only Elk Seasons
 - 1. Private Land Only Season Dates, Units (as described in Chapter 0 of these regulations), and Limited Licenses.
 - a. All applicants for "Private Land Only" licenses must obtain permission to hunt from at least one private landowner within the game management unit prior to hunting.

Unit(s)	Season Dates	Sex	Hunt Code	Licenses (<u>2022</u> 202 4)	Float Total (<u>2022</u> 20 21)	Total Licenses (<u>2022</u> 202 4)
	10/29/2022 - 11/06/2022	Antlerless	EF131P2R			
131	11/12/2022 - 11/18/2022	Antlerless	EF131P3R		200	200
	11/23/2022 - 11/27/2022	Antlerless	EF131P4R			
131	11/28/2022 - 01/31/2023	Antlerless	EF131P5R	100		100
181	09/01/2022 - 01/31/2023	Antlerless	EF181P5R	200		200
191	09/01/2022 - 01/31/2023	Antlerless	EF191P5R	100		100
	10/29/2022 - 11/06/2022	Either	EE231P2R			
231	11/12/2022 - 11/18/2022	Either	EE231P3R		75	75
	11/23/2022 - 11/27/2022	Either	EE231P4R			
	09/01/2022 - 01/31/2023	Antlerless	EF371P5R	<u>70</u> 90		
371	10/15/2022 - 10/19/2022	Either	EE371P1R	<u>90</u> 100		<u>250</u> 290
	11/23/2022 - 11/27/2022	Either	EE371P4R	<u>90</u> 100		
39- all portions within Jefferson County, 391.	09/01/2022 - 01/31/2023	Antlerless	EF391P5R	175		175
411	12/01/2022 - 01/31/2023	Antlerless	EF411P5R	100		100
421	09/02/2022 - 01/01/2023	Antlerless	EF421P5R	350		350
461	09/01/2022 - 01/31/2023	Antlerless	EF461P5R	25		25
471	08/15/2022 - 01/15/2023	Antlerless	EF471P5R	10		10
481	09/01/2022 - 01/31/2023	Antlerless	EF481P5R	50		50
500	09/01/2022 - 01/31/2023	Antlerless	EF500P5R	20		20
501	09/01/2022 - 01/31/2023	Antlerless	EF501P5R	30		30
511	09/01/2022 - 01/31/2023	Antlerless	EF511P5R	50		50
581	09/01/2022 - 01/31/2023	Antlerless	EF581P5R	300		300

- C. Private Land Only Elk Seasons
 - 1. Private Land Only Season Dates, Units (as described in Chapter 0 of these regulations), and Limited Licenses.
 - a. All applicants for "Private Land Only" licenses must obtain permission to hunt from at least one private landowner within the game management unit prior to hunting.

	management uni	i the license i	icense noider has permission to nunt.			
Unit(s)	Season Dates	Sex	Hunt Code	Licenses (<u>2022</u> 202 4)	Float Total (<u>2022</u> 20 21)	Total Licenses (<u>2022</u> 202 4)
682, 791,and that portion of unit 79 S and E of Colo 112 and private land only in unit 82 - see #257.5 - special restrictio n	08/15/2022 - 02/28/2023	Antlerless	EF682P5R	450		450
682, 791,and that portion of unit 79 S and E of Colo 112 and private land only in unit 82 - see #257.5 - special restrictio n	08/15/2022 - 02/28/2023	Antlered	EM682P6R	400		400

- C. Private Land Only Elk Seasons
 - 1. Private Land Only Season Dates, Units (as described in Chapter 0 of these regulations), and Limited Licenses.
 - a. All applicants for "Private Land Only" licenses must obtain permission to hunt from at least one private landowner within the game management unit prior to hunting.

b. Private land only licenses are valid on all private land within the game management unit upon which the license holder has permission to hunt.

Unit(s)	Season Dates	Sex	Hunt Code	Licenses (<u>2022</u> 202 4)	Float Total (<u>2022</u> 20 21)	Total Licenses (<u>2022</u> 202 4)
741	09/01/2022 - 01/15/2023	Antlerless	EF741P5R	25		25
751 south of US 160	12/01/2022 - 01/15/2023	Antlerless	EF751P5R	25		25
			TOTAL	15935 16085	870	16805 16955

#257 - RIFLE AND ASSOCIATED METHODS ELK SEASONS - ANY LAWFUL METHOD OF TAKE PERMITTED DURING THESE SEASONS

- C. Private Land Only Elk Seasons
 - 2. Sum of Licenses by Season and Sex (20222021)

	1st Season Season Dates: 10/15/2022 – 10/19/2022	2nd Season Season Dates: 10/29/2022 - 11/06/2022	3rd Season Season Dates: 11/12/2022 - 11/18/2022	4th Season Season Dates: 11/23/2022 - 11/27/2022	Float Total (<u>2022</u> 2021)	Other Season Dates	Total Licenses (<u>2022202</u> 4)
Antlered	<u>165</u> 150	0	0	<u>95</u> 90	0	400	<u>660</u> 640
Antierless	130	<u>0</u> 50	<u>0</u> 50	<u>50</u> 100	795	10495 10535	11510116 20
Either	3135 3165	75	75	<u>1275</u> 1305	75	0	<u>4635</u> 4 695
Totals	<u>3430</u> 344 5	<u>75</u> 125	<u>75</u> 125	<u>1420</u> 14 95	870	10935 10895	16805 16955

#257 - RIFLE AND ASSOCIATED METHODS ELK SEASONS - ANY LAWFUL METHOD OF TAKE PERMITTED DURING THESE SEASONS D. San Luis Valley Game Damage Private Land Only Antlered Elk Seasons Unit(s) Season Sex Hunt Code Licenses (2022)

682, 791, and that portion of unit 79 S and E of Colo 112 and private land only in unit 82 - see #257.5 - special restrictions	05/15/2022 - 07/31/2022	Antlered	EM682P5R	300	300
--	-------------------------------	----------	----------	-----	-----

E. Late Elk Seasons

1. Late Season Hunt, Dates, Units (as described in Chapter 0 of these regulations), Limited Licenses.

Unit	Hunt Code	Date Open	Date	Licenses (<u>2022</u> 2021)	
Offic	Tiulit Code	Date Open	Closed	Antlered	Antlerless
1	EF001L1R	12/01/2022	12/31/2022		10
2, 201	EF002L1R	12/01/2022	12/31/2022		25
3, 301	EF003L1R	12/01/2022	12/31/2022		150
7, 8	EF007L1R	12/03/2022	12/14/2022		<u>70</u> 50
9	EF009L1R	09/01/2022	11/30/2022		45
10	EF010L1R	12/01/2022	12/31/2022		175
11	EF011L1R	12/01/2022	12/31/2022		300
13	EF013L1R	12/01/2022	12/31/2022		175
18	EF018L1R	12/03/2022	12/11/2022		180
19	EF019L1R	12/03/2022	12/14/2022		50
20	EM020L1R	12/10/2022	12/21/2022	55	
20	EF020L1R	12/10/2022	12/21/2022		30
20	EM020L2R	01/07/2023	01/18/2023	55	
20 - Those portions bounded on the north by the Little Thompson River; on the east by US 287, on the south by Boulder CR 34 (Niwot/Neva Rds), US 36, Boulder CR 94 (Lefthand Canyon Drive); and on the west by Geer Canyon Drive, Boulder County Trail Wapiti, Boulder County Trail Ponderosa Loop (western loop), Boulder County Trail Wild Turkey, Boulder County Trail Wild Turkey, Boulder County Trail Picture Rock, Red Gulch Rd, Boulder CR 84 (Old St. Vrain Rd), Colo 7, US 36, Boulder CR 71N (Blue Mountain Rd), Larimer CR 37E, Lonestar Rd, then Stagecoach Trail N at the intersection of Lonestar Rd and Stagecoach Trail.	EF020L3R	08/15/2022	01/31/2023		<u>300</u> 4 00
22	EF022L1R	12/01/2022	12/31/2022		100
26	EF026L1R	12/01/2022	01/15/2023		<u>50</u> 40

1. Late Season Hunt, Dates, Units (as described in Chapter 0 of these regulations), Limited Licenses.						
Unit		Data Ones	Date	Licenses (20222021)		
	Hunt Code	Date Open	Closed	Antlered	Antierless	
27	EF027L1R	12/03/2022	12/11/2022		100	
28, 37	EF028L1R	12/03/2022	12/11/2022		<u>175250</u>	
30	EF030L1R	12/15/2022	01/15/2023		100	
31	EF031L1R	12/15/2022	01/15/2023		400 300	
	EE03EL4D	11/26/2022	12/04/2022		10	
35, 36	EF035L1R	12/15/2022	01/15/2023			
38 Jefferson County ONLY	EF038L1R	09/01/2022	01/31/2023		200	
50	EF050L1R	12/17/2022	12/25/2022		10	
85, 140, 851, except the Bosque del Oso State Wildlife Area	EF085L1R	12/15/2022	12/31/2022		40	
128	EF128L1R	09/01/2022	01/31/2023		200	
133, 134, 141	EF133L1R	10/15/2022	01/31/2023		45	
142	EF142L1R	10/15/2022	01/31/2023		25	
181	EF181L1R	12/03/2022	12/11/2022		60	
191	EF191L1R	12/03/2022	12/14/2022		554 5	
211	EF211L1R	12/01/2022	12/31/2022		50	
361	EF361L1R	12/03/2022	12/11/2022		10	
371	EF371L1R	12/03/2022	12/11/2022		304 5	
500	EF500L1R	12/17/2022	12/25/2022		10	
501	EF501L1R	12/17/2022	12/25/2022		10	

#257.5 - SPECIAL RESTRICTIONS

512 See special restrictions

851 - Bosque del Oso SWA

851 - Bosque del Oso SWA

851 - Bosque del Oso SWA

ONLY

ONLY

ONLY TOTALS

A. Unit 512 - Air Force Academy

Hunters must apply in person, no later than May 31 annually to participate in a random drawing to be placed on a priority list of hunters. Applications along with a non-refundable application fee not to exceed \$10.00 will be accepted at the Academy's Outdoor Recreation Center, Building 5136 - Community Center Drive, AFA, Colorado Springs.

10/01/2022

10/01/2022

12/03/2022

12/17/2022

12/31/2022

01/31/2023

01/31/2023

12/11/2022

12/25/2022

01/08/2023

30

35

20

20

25

33203370

110

The first 15 hunters drawn will be placed on the list and will be notified of their placement by June 15 annually. When elk are available to be hunted, up to 4 hunters will be called. After obtaining a license, paying a fee not to exceed \$30.00 to the Academy and receiving a safety briefing, hunters will be escorted on the hunt. Hunters may decline one opportunity to hunt and hold their place on the list. Hunts will continue when possible until (30) antlerless elk have been taken.

B. Units 79 (south of Colo 112), 82, 682 and 791 – San Luis Valley Damage Elk Hunts

EF512L1R

EF591L1R

EF851L1R

EF851L2R

EF851L3R

- 1. The purpose of these hunts is to provide flexibility in managing damage by elk and maintain landowners' rights to determine who may enter their property. Most license vouchers may be issued to friends and family of the landowner. Opportunities for non-associated public hunters may exist and will be selected from a list of interested hunters.
- 2. License vouchers may be transferred one time only, and shall only be transferred by the landowner to the hunter that will use the voucher to purchase the license. Third-party brokering of landowner vouchers is not permitted. Violation of this subsection shall invalidate the applicable landowner voucher and any license purchased with it.
- 3. Public hunters must apply no later than July 15 annually, to participate in a random drawing to be placed on a priority list of hunters. Applications will be accepted at the Monte Vista Service Center at 0722 S Rd. 1 E. Monte Vista.
- 4. Hunters drawn will be placed on the list and the top 10 hunters on the list will be notified of their placement no later than August 15 annually. When elk are available to be hunted, up to 4 hunters will be called. Hunters may decline one opportunity to hunt and hold their place on the list. Hunts will be conducted on an as-needed basis to alleviate game damage.
- C. Units 80, 82, and 83 San Luis Valley US Fish and Wildlife Refuge Permits
 - 1. The United States Fish and Wildlife Service (USFWS) allows a maximum of five (5) elk hunters to access and hunt on the Alamosa (GMU 83) and Monte Vista (GMU 80) National Wildlife Refuges at any one time. This application and drawing process creates a hunter list for each season identifying the first five (5) hunters and the position of the others on the list. As elk are harvested, hunters from the list are given permits to hunt. To be eligible for an access permit, hunters must hold an elk license that is valid for the season and refuge for which they wish to apply. The following seasons are currently open to permitted hunting on each of these refuges:
 - a. Archery;
 - b. Muzzleloader;
 - c. First rifle:
 - d. Second rifle;
 - e. Third rifle;
 - f. Fourth rifle.
 - 2. To be entered into the drawing, eligible hunters must email the following address starting the day after left-over license day: montevista.wildlife@state.co.us. Hunters will receive an automatic email response with a link to the Refuge Access Permit Application Form. Hunters must provide the following information to apply:
 - a. The hunter's name, phone number and email address. The email address of another person will be accepted as long as the hunter can be contacted directly via the phone number provided.
 - b. The hunter must have purchased a license that is valid for both the unit and the refuge prior to submitting the application.
 - c. The hunt code for the license with which they wish to hunt.

d. The hunter's customer identification number (CID).

Hunters will need to complete the Application Form and select the correct refuge for which their license is valid in order to be entered. Applications will be accepted for five days starting the day after the left-over license day. Permits for the refuges will be issued via email after a random drawing held under the direct supervision of the area wildlife manager and no later than August 25.

3. The Baca National Wildlife Refute (GMU 82) is open to hunters who have purchased a valid regular season public land elk license for GMU 82. Contact the Monte Vista office for refuge-specific rules and information.

ARTICLE X - PRONGHORN

#261 - ARCHERY PRONGHORN SEASONS ONLY LAWFUL HAND HELD BOWS MAY BE USED TO HUNT OR TAKE PRONGHORN DURING THE FOLLOWING SEASONS:

A. Regular Archery Pronghorn Seasons

1. Archery Season Dates, Units (as described in Chapter 0 of these regulations), Limited licenses.							
				License Types and Numbers (20222021)			
Unit	Hunt Code	Date Open	Date Closed	Unlimited Buck or Either Sex	Limited Buck Only	Limited Doe Only	
1, 7, 8, 9, 14, 15, 19, 20, 22, 23, 24, 25, 26, 29, 31, 32, 33, 34, 35, 36, 38, 39, 40, 42, 43, 44, 45, 46, 47, 51, 52, 53, 54, 59, 60, 61, 63, 64, 65, 69, 71, 72, 73, 74, 75, 76, 77, 78, 84, 85, 86, 89, 90, 91, 92, 93, 94, 95, 96, 97, 98, 99, 100, 101, 102, 104, 105, 106, 107, 109, 110, 111, 112, 113, 114, 115, 116, 117, 118, 119, 120, 121, 122, 123, 124, 125, 126, 127, 128, 129, 130, 132, 133, 134, 135, 136, 137, 138, 139, 140, 141, 142, 143, 144, 145, 146, 147, 191, 231, 361, 371, 421, 444, 461, 471, 511, 521, 591, 691, 711, 741, 751, 771, 851 except Bosque del Oso SWA, 861, 951	AE000U1A	08/15/2022 and 09/01/2022	and	Unlimited Buck and Either Sex			
3, 301	AM003O1A				110	0.5	
3, 301		09/01/2022			40	25	
4, 5 4, 5	AM004O1A AF004O1A	08/15/2022			40	10	
6, 16, 17, 161, 171		08/15/2022			70	10	
6, 16, 17, 161, 171		09/01/2022			10	20	
11	AM01101A				5		
11		09/01/2022				5	

Archery Season Dates, Units (as described in Chapter 0 of these regulations), Limited licenses.							
				License Types and Numbers (2022 <mark>2021</mark>)			
Unit	Hunt Code	Date Open	Date Closed	Unlimited Buck or Either Sex	Limited Buck Only	Limited Doe Only	
12, 211	AM012O1A				5		
12, 211	AF012O1A	09/01/2022				5	
13	AM013O1A	08/15/2022	09/20/2022		35		
13	AF013O1A	09/01/2022	09/20/2022			10	
18, 27, 28, 37, 181	AM018O1A	08/15/2022	09/20/2022		35		
18, 27, 28, 37, 181	AF018O1A	09/01/2022	09/20/2022			40	
48, 56, 481	AM048O1A	08/15/2022	09/20/2022		20		
48. 56, 481	AF048O1A	09/01/2022	09/20/2022			20	
49, 50, 500, 501	AM049O1A	08/15/2022			20		
49, 50, 500, 501	AF049O1A	09/01/2022				30	
55, 551	AM055O1A	08/15/2022			<u>3</u> 2		
57, 58, 581	AM057O1A	08/15/2022			20		
57, 58, 581	AF057O1A	09/01/2022	09/20/2022			30	
66	AM066O1A	08/15/2022	09/20/2022		<u>3</u> 4		
67	AM067O1A	08/15/2022	09/20/2022		<u>6</u> 3		
68, 681 - West of Co Rd 46AA and west of the divide between the Saguache Creek drainage and Kerber Creek drainage, 682	AM068O1A	08/15/2022	09/20/2022		5		
79, 791	AM079O1A	08/15/2022	09/20/2022		5		
80	AM080O1A	08/15/2022	09/20/2022		5		
81	AM08101A	08/15/2022	09/20/2022		<u>20</u> 10		
82, 681 - East of Co Rd 46AA and east of the divide between the Saguache Creek drainage and Kerber Creek drainage	AM082O1A	08/15/2022			20		
82, 681 - East of Co Rd 46AA and east of the divide between the Saguache Creek drainage and Kerber Creek drainage	AF082O1A	09/01/2022	09/20/2022			10	
87	AM087O1A	08/15/2022	09/20/2022		<u>125</u> 150		
87	AF087O1A	09/01/2022	09/20/2022			20	
88	AM088O1A	08/15/2022	09/20/2022		85		
88	AF088O1A	09/01/2022	09/20/2022			20	
131	AM13101A	08/15/2022	09/20/2022		5		
131	AF131O1A	09/01/2022				5	
2, 201	AM20101A	08/15/2022	09/20/2022		5		
201	AF201O1A	09/01/2022	09/20/2022			5	

1. Archery Season Dates, Units (as described in Chapter 0 of these regulations), Limited licenses.								
			Data	ypes and N <u>2022<mark>2021</mark>)</u>	umbers			
Unit	Hunt Code	Date Open	Ciosea	Unlimited Buck or Either Sex	Limited Buck Only	Limited Doe Only		
214, 441	AM214O1A	08/15/2022	09/20/2022		10			
214, 441	AF214O1A	09/01/2022	09/20/2022			10		
TOTALS <u>657</u> 669 265								

B. Private Land Only Pronghorn Season

1. Archery - Pronghorn, Dates, Units (as described in Chapter 0 of these regulations), Limited Licenses.

Unit	Hunt Date		Date	License Types and Numbers (202222021)		
Unit	Code	Open	Closed	Buck	Doe	Either Sex
83	AM083P1A	08/15/2022	09/20/2022	5		COX
			TOTALS	5		

#261.5 - MUZZLE-LOADING FIREARMS (RIFLE AND SMOOTHBORE MUSKET) PRONGHORN SEASON - ONLY LAWFUL MUZZLE-LOADING FIREARMS MAY BE USED DURING THIS FOLLOWING SEASON:

A. Regular Seasons

1. Muzzle-loading, Pronghorn, Dates, Units (as described in Chapter 0 of these regulations), and Licenses.

Unit(s) **Hunt Code** Date Licenses Types and Numbers Date Closed Open (20222021)Buck Doe 1, 2, 201 09/21/2022 09/29/2022 AM001O1M 5 1, 201 5 AF001O1M 09/21/2022 09/29/2022 3, 301 09/21/2022 09/29/2022 30 AM003O1M 3, 301 AF003O1M 09/21/2022 09/29/2022 20 4, 5 AM004O1M 09/21/2022 09/29/2022 10 4, 5 AF004O1M 09/21/2022 09/29/2022 10 6, 16, 17, 161, 171 AM006O1M 09/21/2022 09/29/2022 25 6, 16, 17, 161, 171 AF006O1M 09/21/2022 09/29/2022 40 7, 8 AM007O1M 09/21/2022 09/29/2022 10 7, 8 09/21/2022 5 AF007O1M 09/29/2022 9, 191 3033 AM009O1M 09/21/2022 09/29/2022 9, 191 AF009O1M 09/21/2022 | 09/29/2022 5 11 AM01101M 09/21/2022 09/29/2022 5 11 09/21/2022 5 AF01101M 09/29/2022 12, 211 AM012O1M 5 09/21/2022 09/29/2022 12, 211 AF012O1M 09/21/2022 09/29/2022 5 13 AM013O1M 09/21/2022 09/29/2022 10 13 AF013O1M 09/21/2022 09/29/2022 10 09/21/2022 09/29/2022 18, 27, 28, 37, 181 AM018O1M 55 18, 27, 28, 37, 181 AF018O1M 09/21/2022 09/29/2022 55

Unit(s)	Hunt Code	Date Open	Date Closed	Licenses Types (20222	
		Open	Olosea	Buck	Doe
48, 56, 481	AM048O1M	09/21/2022	09/29/2022	5	200
48, 56, 481	AF048O1M		09/29/2022		5
49, 50, 500, 501	AM049O1M		09/29/2022	10	
49, 50, 500, 501	AF049O1M		09/29/2022		10 20
57, 58, 581	AM057O1M		09/29/2022	10	
57, 58, 581	AF057O1M		09/29/2022		10
59, 591	AM059O1M		09/29/2022	5	
59, 591	AF059O1M		09/29/2022		5
66	AM066O1M		09/29/2022	1	
67	AM067O1M	09/21/2022	09/29/2022	3	
68, 79, 80, 81, 82, 83, 681, 682, 791	AM068O1M	09/21/2022	09/29/2022	<u>1510</u>	
69, 84, 85, 86, 691, 861	AM069O1M	09/21/2022	09/29/2022	<u>7080</u>	
69, 84, 85, 86, 691, 861	AF069O1M	09/21/2022	09/29/2022		65
87, 88, 89, 90, 95, 951	AM087O1M	09/21/2022	09/29/2022	100	
87, 88, 89, 90, 95, 951	AF087O1M	09/21/2022	09/29/2022		55
93, 97, 98, 101, 102	AM093O1M	09/21/2022	09/29/2022	10	
99, 100	AM099O1M	09/21/2022	09/29/2022	15	
99, 100	AF099O1M	09/21/2022	09/29/2022		10 20
104, 105	AM104O1M	09/21/2022	09/29/2022	90 70	
104, 105	AF104O1M	09/21/2022	09/29/2022		90
106, 107, 109	AM106O1M	09/21/2022	09/29/2022	30	
106, 107, 109	AF106O1M	09/21/2022	09/29/2022		30
110, 111, 118, 119, 123, 124	AM110O1M	09/21/2022	09/29/2022	400	
110, 111, 118, 119, 123, 124	AF110O1M	09/21/2022	09/29/2022		400
112, 113, 114, 115	AM112O1M	09/21/2022	09/29/2022	60	
112, 113, 114, 115	AF112O1M	09/21/2022	09/29/2022		40
116, 117, 122, 127	AM116O1M	09/21/2022	09/29/2022	50	
116, 117, 122, 127	AF116O1M	09/21/2022	09/29/2022		50
120, 121, 125, 126	AM120O1M	09/21/2022	09/29/2022	50	
120, 121, 125, 126	AF120O1M	09/21/2022	09/29/2022		50
128, 129, 133, 134, 135, 140, 141, 147	AM128O1M	09/21/2022	09/29/2022	<u>70</u> 90	
128, 129, 133, 134, 135, 140, 141, 147	AF128O1M	09/21/2022	09/29/2022		<u>60</u> 80
130, 136, 137, 138, 143, 144, 146	AM130O1M	09/21/2022	09/29/2022	50	
130, 136, 137, 138, 143, 144, 146	AF130O1M	09/21/2022	09/29/2022		50
131	AM131O1M	09/21/2022	09/29/2022	5	
131	AF131O1M	09/21/2022	09/29/2022		5
132, 139, 145	AM132O1M	09/21/2022	09/29/2022	20	
132, 139, 145	AF132O1M	09/21/2022	09/29/2022		20
142	AM142O1M	09/21/2022	09/29/2022	25	
142	AF142O1M	09/21/2022	09/29/2022		30
214, 441	AM214O1M	09/21/2022	09/29/2022	10	
214, 441	AF214O1M	09/21/2022	09/29/2022		10
551	AM551O1M	09/21/2022	09/29/2022	1	
			TOTALS	<u>1290</u> 1288	<u>1155</u> 1185

#262 - RIFLE AND ASSOCIATED METHODS PRONGHORN SEASONS

A. Regular Rifle Pronghorn Seasons

1. Regular Rifle Season Dates, Units (as described in Chapter 0 of these regulations), Licenses.

Licens			Date	License Type and #'s (20222021)			
Unit(s)	Hunt Code	Date Open	Closed	Buck	Doe		
3, 301	AM003O1R	10/01/2022		365			
3, 301	AF003O1R				90		
4, 5	AM004O1R			100			
4, 5		10/01/2022			60		
6	AM006O1R		10/09/2022	18			
6	AF006O1R		10/09/2022		20 15		
7	AM007O1R		10/09/2022	10			
7	AF007O1R		10/09/2022		5		
8	AM008O1R		10/09/2022	10			
8	AF008O1R		10/09/2022		5		
10	AM01001R		10/16/2022	5			
11	AM01101R		10/09/2022	30			
11	AF01101R	10/01/2022	10/09/2022		20		
12, 211	AM012O1R		10/09/2022	10			
12, 211	AF012O1R	10/01/2022	10/09/2022		10		
13	AM013O1R		10/09/2022	30			
13	AF013O1R	10/01/2022	10/09/2022		25		
15, 26, 231	AM015O1R	10/01/2022	10/09/2022	10			
15, 26, 231	AF015O1R	10/01/2022	10/09/2022		15		
16, 17, 171	AM016O1R	10/01/2022	10/09/2022	40			
16, 17, 171	AF016O1R	10/01/2022			45 30		
18, 27, 28, 37, 181	AM018O1R			70			
18, 27, 28, 37, 181	AF018O1R	10/01/2022			125		
48, 56, 481	AM048O1R	10/01/2022		5			
48, 56, 481	AF048O1R	10/01/2022			5		
49, 50, 500, 501	AM049O1R	10/01/2022		30			
49, 50, 500, 501	AF049O1R	10/01/2022	10/09/2022		10		
57, 58, 581	AM057O1R	10/01/2022	10/09/2022	55			
57, 58, 581	AF057O1R	10/01/2022	10/09/2022		55		
59, 591	AM059O1R	10/01/2022	10/09/2022	15			
59, 591	AF059O1R	10/01/2022	10/09/2022		10		
66	AM066O1R	10/01/2022	10/09/2022	2			
67	AM067O1R	10/01/2022	10/09/2022	8			
68, 681 - West of Co Rd 46AA and west of the divide between the Saguache Creek drainage and Kerber Creek drainage, 682	AM068O1R	10/01/2022	10/09/2022	10			
69, 84, 85, 86, 691, 861	AM069O1R	10/01/2022	10/09/2022	<u>200</u> 225			
69, 84, 85, 86, 691, 861	AF069O1R	10/01/2022	10/09/2022		275		
79, 791	AM079O1R	10/01/2022	10/09/2022	20			
80	AM080O1R	10/01/2022	10/09/2022	10			
81	AM08101R	10/01/2022	10/09/2022	<u>40</u> 35			

linit(a)	Hunt Codo	Data Onan	Date	License Type and #'s (20222021)			
Unit(s)	Hunt Code	Date Open	Closed	Buck	Doe		
82, 681 - East of Co Rd 46AA and east of the divide between the Saguache Creek drainage and Kerber Creek drainage	AM082O1R	10/01/2022	10/09/2022	80			
82, 681 - East of Co Rd 46AA and east of the divide between the Saguache Creek drainage and Kerber Creek drainage	AF082O1R	10/01/2022			5		
87	AM087O1R	10/01/2022		<u>410</u> 4 35			
87	AF087O1R	10/01/2022			<u>85</u> 125		
88	AM088O1R	10/01/2022		<u>140</u> 160			
88	AF088O1R	10/01/2022			<u>50</u> 120		
89	AM089O1R	10/01/2022		<u>60</u> 100			
89	AF089O1R	10/01/2022			<u>35</u> 60		
90	AM090O1R	10/01/2022		<u>25</u> 30			
90	AF090O1R	10/01/2022	10/09/2022		<u>20</u> 25		
93	AM093O1R	10/01/2022	10/09/2022	10			
95	AM095O1R	10/01/2022	10/09/2022	<u>20</u> 4 0			
95	AF095O1R	10/01/2022	10/09/2022		<u>1525</u>		
97	AM097O1R	10/01/2022	10/09/2022	20 10			
98	AM098O1R	10/01/2022	10/09/2022	10			
99	AM099O1R	10/01/2022	10/09/2022	75 85			
99	AF099O1R	10/01/2022			70 130		
100	AM100O1R	10/01/2022	10/09/2022	304 0			
100	AF100O1R	10/01/2022	10/09/2022		30 60		
101	AM10101R	10/01/2022	10/09/2022	10 15			
101	AF10101R	10/01/2022			10		
102	AM102O1R	10/01/2022	10/09/2022	15			
102	AF102O1R	10/01/2022	10/09/2022		10		
104	AM104O1R	10/01/2022	10/09/2022	100 85			
104	AF104O1R	10/01/2022	10/09/2022		115 100		
105	AM105O1R			<u>385</u> 335			
105	AF105O1R		10/09/2022		350 330		
106	AM106O1R		10/09/2022	250 200			
106	AF106O1R		10/09/2022		210 175		
107	AM107O1R		10/09/2022	150			
107	AF10701R	10/01/2022			100		
109	AM109O1R	10/01/2022		30			
109	AF10901R	10/01/2022			30		
110	AM11001R	10/01/2022		150			
110	AF11001R	10/01/2022			200		
111	AM11101R	10/01/2022		200			
111	AF11101R	10/01/2022			200		
112, 113, 114, 115	AM11201R	10/01/2022		450			
112, 113, 114, 115	AF11201R	10/01/2022			750		
116, 117, 122, 127	AM11601R	10/01/2022		160 200			
116, 117, 122, 127	AF116O1R	10/01/2022			135 150		
118	AM11801R	10/01/2022		200			

Unit(s)	Hunt Code	Date Open	Date	License Type and #	"s (<u>20222021)</u>
		_	Ciosea	Buck	Doe
118	AF118O1R	10/01/2022			200
119	AM119O1R		10/09/2022	200	
119	AF11901R	10/01/2022	10/09/2022		200
120, 121, 125, 126	AM120O1R	10/01/2022	10/09/2022	<u>400</u> 500	
120, 121, 125, 126	AF12001R	10/01/2022	10/09/2022		<u>400</u> 4 50
123	AM123O1R	10/01/2022	10/09/2022	115	
123	AF12301R	10/01/2022	10/09/2022		125
124	AM124O1R	10/01/2022		240	
124	AF124O1R	10/01/2022	10/09/2022		225
128	AM128O1R	10/01/2022	10/09/2022	<u>175230</u>	
128	AF128O1R	10/01/2022	10/09/2022		<u>170</u> 225
130, 146	AM130O1R	10/01/2022	10/09/2022	<u>1020</u>	
130, 146	AF130O1R	10/01/2022	10/09/2022		10
132, 139, 145	AM132O1R	10/01/2022	10/09/2022	10	
132, 139, 145	AF132O1R	10/01/2022	10/09/2022		10
133	AM133O1R	10/01/2022	10/09/2022	155	
133	AF133O1R	10/01/2022	10/09/2022		225
134	AM134O1R	10/01/2022	10/09/2022	165	
134	AF134O1R	10/01/2022	10/09/2022		185
135	AM135O1R	10/01/2022	10/09/2022	<u>85</u> 110	
135	AF135O1R	10/01/2022	10/09/2022		<u>80</u> 110
136, 143	AM136O1R	10/01/2022	10/09/2022	<u>60</u> 80	
136, 143	AF136O1R	10/01/2022	10/09/2022		<u>40</u> 80
137, 138, 144	AM137O1R	10/01/2022	10/09/2022	<u>40</u> 50	
137, 138, 144	AF137O1R	10/01/2022	10/09/2022		<u>20</u> 50
140, 147	AM140O1R	10/01/2022	10/09/2022	140	
140, 147	AF140O1R	10/01/2022	10/09/2022		130
142	AM142O1R	10/01/2022	10/09/2022	25	
142	AF142O1R	10/01/2022	10/09/2022		25
161	AM16101R	10/01/2022	10/09/2022	25	
161	AF16101R	10/01/2022	10/09/2022		<u>4025</u>
2, 201	AM20101R	10/08/2022	10/16/2022	60	_
201	AF20101R	10/08/2022	10/16/2022		25
214, 441	AM214O1R	10/01/2022	10/09/2022	15	
214, 441	AF214O1R	10/01/2022	10/09/2022		10
551	AM551O1R	10/01/2022	10/09/2022	2	
951	AM951O1R	10/01/2022		<u>70</u> 90	
951	AF95101R	10/01/2022	10/09/2022		<u>60</u> 85
TOTALS				6065 <mark>6375</mark>	<u>5375</u> 5755

B. Late Rifle Pronghorn Seasons

1. Late Rifle Season Dates, Units (as described in Chapter 0 of these regulations), Licenses.

Unit(s)	Hunt Code	Date Open	Date	Licenses (20222021)		
Offic(s) Huffi Co	Hulli Code		Closed	Buck	Doe	
9, 191	AF009L1R	11/01/2022	01/31/2023		110	
97	AF097L1R	12/01/2022	12/14/2022		20	
105	AF105L1R	12/01/2022	12/31/2022		<u>100</u> 90	
110, 111, 118, 119, 123, 124	AF110L1R	12/01/2022	12/31/2022		1000	
112, 113, 114, 115	AF112L1R	12/03/2022	12/11/2022		450	

Unit(s)	Hunt Codo	Date Open	Date	Licenses (20222021)		
Ullit(5)	Hulli Code		Closed	Buck	Doe	
116, 117, 122, 127	AF116L1R	12/01/2022	12/31/2022		<u>175</u> 200	
120, 121, 125, 126	AF120L1R	12/03/2022	12/11/2022		<u>300</u> 350	
130, 146	AF130L1R	12/01/2022	12/31/2022		10	
136, 143	AF136L1R	12/01/2022	12/31/2022		<u>20</u> 50	
137, 138, 144	AF137L1R	12/01/2022	12/31/2022		<u>20</u> 50	
TOTALS					<u>2205</u> 2330	

C. Private Land Only Pronghorn Seasons

1. Private Land Only, Pronghorn, Dates, Units (as described in Chapter 0 of these regulations), Licenses.

regule	itions), Licenses	j.		Licenses (20)22 2021)
Unit	Hunt Code	Date Open	Date Closed	Male	Female
3, 301	AM003P5R	09/24/2022	10/09/2022	445	
3, 301	AF003P5R	09/24/2022	10/09/2022		250
4, 5	AM004P5R	09/24/2022	10/09/2022	45	
4, 5	AF004P5R	09/24/2022	10/09/2022		90
7	AM007P1R	10/01/2022	10/09/2022	15	
7	AF007P1R	10/01/2022	10/09/2022		15
8	AM008P1R	10/01/2022	10/09/2022	15	
8	AF008P1R	10/01/2022	10/09/2022		15
9, 191	AM009P1R	10/01/2022	10/09/2022	145	
9, 191	AF009P1R	10/01/2022	10/09/2022		35
10	AM010P5R	09/24/2022	10/09/2022	5	
12, 23	AM012P5R	09/24/2022	10/09/2022	30	
12, 23	AF012P5R	09/24/2022	10/09/2022		35
13	AM013P5R	09/24/2022	10/09/2022	40	
13	AF013P5R	09/24/2022	10/09/2022		60
18, 27, 28, 37, 181	AM018P5R	09/24/2022	10/09/2022	50	
18, 27, 28, 37, 181	AF018P5R	09/24/2022	10/09/2022		50
79 - East of Rio Grande Canal, 791	AF079P5R	08/15/2022	12/31/2022		20
80	AM080P1R	10/01/2022	10/09/2022	15	
82, 681 - East of Co Rd 46AA and east of the divide between the Saguache Creek drainage and Kerber Creek drainage	AF082P5R	09/15/2022	09/30/2022		10
83	AM083P1R	10/01/2022	10/09/2022	<u>25</u> 20	
87	AF087P1R	10/01/2022	10/09/2022		<u>60</u> 80
87	AF087P5R	11/01/2022	12/31/2022		<u>130</u> 175
88	AF088P1R	10/01/2022	10/09/2022		<u>40</u> 55
88	AF088P5R	11/01/2022	12/31/2022		<u>75</u> 85
89	AF089P5R	11/01/2022	12/31/2022		<u>35</u> 60
95	AF095P5R	11/01/2022	12/31/2022		<u>1020</u>

			_	Licenses (20	022 <mark>2021</mark>)
Unit	Hunt Code	Date Open	Date Closed	Male	Female
128, 129, 133, 134, 135, 140,	AF128P5R	12/01/2022	12/05/2022		<u>490</u> 680
141, 147 129	AM129P1R	10/01/2022	10/09/2022	35 50	
129	AF129P1R	10/01/2022	10/09/2022	<u>55</u> 00	45 60
130, 146	AM130P1R	10/01/2022	10/09/2022	130 150	<u>40</u> 00
130, 146	AF130P1R	10/01/2022	10/09/2022	<u>100</u> 100	155 175
130, 146	AF130P5R	12/01/2022	12/31/2022		175
131	AM131P1R	10/01/2022	10/09/2022	5	•
131	AF131P1R	10/01/2022	10/09/2022		5
132, 139, 145	AM132P1R	10/01/2022	10/09/2022	200	
132, 139, 145	AF132P1R	10/01/2022	10/09/2022		400
132, 139, 145	AF132P5R	12/01/2022	12/31/2022		400
135	AM135P1R	10/01/2022	10/09/2022	<u>65</u> 85	
135	AF135P1R	10/01/2022	10/09/2022		<u>45</u> 60
136, 143	AM136P1R	10/01/2022	10/09/2022	<u>100</u> 120	
136, 143	AF136P1R	10/01/2022	10/09/2022		<u>115</u> 140
136, 143	AF136P5R	12/01/2022	12/31/2022		100
137, 138, 144	AM137P1R	10/01/2022	10/09/2022	<u>75</u> 100	
137, 138, 144	AF137P1R	10/01/2022	10/09/2022		<u>75</u> 110
137, 138, 144	AF137P5R	12/01/2022	12/31/2022		100
141	AM141P1R	10/01/2022	10/09/2022	70	
141	AF141P1R	10/01/2022	10/09/2022		70
214, 441	AM214P5R	09/24/2022	10/09/2022	25	
214, 441	AF214P5R	09/24/2022	10/09/2022		25
951 AF951P5R 11/01/2022		12/31/2022		<u>30</u> 40	
			TOTALS	<u>1535</u> 1630	<u>3160</u> 3595

#263 - 269 VACANT

ARTICLE XI - MOOSE

#270 - MOOSE SEASONS, LICENSES, AND SPECIAL RESTRICTIONS

A. Antlerless Archery, Muzzle-loading firearms (rifle and smoothbore musket), and Rifle Season Dates, Units and Limited Licenses.

Allocation of these licenses will float between the moose seasons in accordance with the hunt code chosen by successful applicants.

		Archery		Muzzleloader		Rifle		Antlerless Licenses (<u>20222021</u>)	
Unit(s)	Hunt Code	Open Date	Closed Date	Open Date	Closed Date	Open Date	Closed Date	Resident	Nonresident
6 except within 1/4 mile of Hwy	MF006O1A	09/10/2022	09/30/2022					<u>2419</u>	<u>5</u> 4
14 in Jackson County from	MF006O1M			09/10/2022	09/18/2022				
Cameron Pass west to USFS Road 740 at Gould	MF006O1R					10/01/2022	10/14/2022		
7, 8, 191	MF007O1A	09/10/2022	09/30/2022					<u>25</u> 6	<u>5</u> 2
except within 1/4 mile of	MF007O1M			09/10/2022	09/18/2022				
Hwy 14	MF007O1R					10/01/2022	10/14/2022		
	MF012O1A	09/10/2022	09/30/2022					<u>1415</u>	<u>1</u> 0
12, 23, 24	MF012O1M			09/10/2022	09/18/2022				
	MF012O1R					10/01/2022	10/14/2022		
14	MF014O1A	09/10/2022	09/30/2022					<u>11</u> 8	<u>2</u> 4

	145044041			00/40/000	00/40/202				
	MF014O1M			09/10/2022	09/18/2022				
	MF014O1R								
	1011 0140110					10/01/2022	10/14/2022		
	MF015O1A							8	1
		09/10/2022	09/30/2022						
45.07	MENAGOANA			00/40/0000	00/40/0000				
15, 27	MF015O1M			09/10/2022	09/18/2022				
	MF015O1R								
						10/01/2022	10/14/2022		
	MF016O1A							<u>21</u> 17	0
		09/10/2022	09/30/2022						
16	MF016O1M			09/10/2022	09/18/2022				
10	I WII O TOO TWI			00/10/2022	00/10/2022				
	MF016O1R								
						10/01/2022	10/14/2022		
	MF017O1A	00/40/2022	00/20/2022					<u>9</u> 7	1
		09/10/2022	09/30/2022						
17	MF017O1M			09/10/2022	09/18/2022				
	MF017O1R								
	MF018O1A					10/01/2022	10/14/2022	157	1
	MFUISUIA	09/10/2022	09/30/2022					<u>15</u> 7	1
		00/10/2022	00/00/2022						
18, 181	MF018O1M			09/10/2022	09/18/2022				
	MENANDAR								
	MF018O1R					10/01/2022	10/14/2022		
	MF019O1A					10/01/2022	10/14/2022	<u>18</u> 7	0
40	0.00 17	09/10/2022	09/30/2022					<u></u> .	
19 except within 1/4									
mile of Hwy	MF019O1M			09/10/2022	09/18/2022				
14	MF019O1R								
	WIFUISOIR					10/01/2022	10/14/2022		
						, .,			

		1					1	•	
20, except within 1/4 mile of the	MF020O1A	09/10/2022	09/30/2022					<u>4</u> 3	0
high waterline of Brainard	MF020O1M			09/10/2022	09/18/2022				
Lake from the beginning of archery season until the US Forest Service gate closes on Brainard Lake Road.	MF020O1R					10/01/2022	10/14/2022		
	MF025O1A	09/10/2022	09/30/2022					1	0
25, 26, 231	MF025O1M			09/10/2022	09/18/2022				
	MF025O1R					10/01/2022	10/14/2022		
	MF028O1A	09/10/2022	09/30/2022					<u>13</u> 6	<u>23</u>
28	MF028O1M			09/10/2022	09/18/2022				
	MF028O1R					10/01/2022	10/14/2022		
29 except within 1/4 mile of the	MF029O1A	09/10/2022	09/30/2022					<u>7</u> 9	<u>2</u> 4
high waterline of Brainard	MF029O1M			09/10/2022	09/18/2022				
Lake from the beginning of archery season until the US Forest Service gate closes on	MF029O1R					10/01/2022	10/14/2022		

Brainard Lake Road.									
	MF036O1A	09/10/2022	09/30/2022					1	0
36	MF036O1M			09/10/2022	09/18/2022				
	MF036O1R					10/01/2022	10/14/2022		
	MF037O1A	09/10/2022	09/30/2022					22	3
37, 371	MF037O1M			09/10/2022	09/18/2022				
	MF037O1R					10/01/2022	10/14/2022		
	MF038O1A	BO1A 09/10/2022 09/30/2022		3	1				
38	MF038O1M			09/10/2022	09/18/2022				
	MF038O1R					10/01/2022	10/14/2022		
38 those portions	MF038S1A	09/10/2022	09/30/2022					3	0
bounded on the west by	MF038S1M			09/10/2022	09/18/2022				
US Hwy 6/Colo Hwy 119 and Colo Hwy 119	MF038L1R					10/15/2022 10/29/2022 11/12/2022 11/23/2022	10/19/2022 11/06/2022 11/18/2022 11/27/2022		
39, 46	MF039O1A	09/10/2022	09/30/2022					6	0
,	MF039O1M			09/10/2022	09/18/2022				

	MF039O1R								
	115011011					10/01/2022	10/14/2022	40	
	MF041O1A	09/10/2022	09/30/2022					18	2
44 42 424	MF041O1M			09/10/2022	09/18/2022				
41, 42, 421	MF041L1R					10/15/2022 10/29/2022 11/12/2022 11/23/2022	10/19/2022 11/06/2022 11/18/2022 11/27/2022		
	MF043O1A	09/10/2022	09/30/2022					<u>2</u> 4	0
43	MF043O1M			09/10/2022	09/18/2022				
	MF043O1R					10/01/2022	10/14/2022		
	MF047O1A	09/10/2022	09/30/2022					1	0
47, 471, 444	MF047O1M			09/10/2022	09/18/2022				
	MF047O1R					10/01/2022	10/14/2022		
	MF049O1A	09/10/2022	09/30/2022					<u>14</u> 13	<u>2</u> 3
49, 500	MF049O1M			09/10/2022	09/18/2022				
	MF049O1R					10/01/2022	10/14/2022		
50, 501	MF050O1A	09/10/2022	09/30/2022					2	0
	MF050O1M			09/10/2022	09/18/2022				

	MF050O1R								T
	WIFUSUUTK					10/01/2022	10/14/2022		
	MF051O1A	09/10/2022	09/30/2022					2	0
51, 59, 511, 581	MF051O1M			09/10/2022	09/18/2022				
	MF051O1R					10/01/2022	10/14/2022		
	MF052O1A	09/10/2022	09/30/2022					9	1
	MF052O1M			09/10/2022	09/18/2022				
52, 411, 521	MF052L1R					10/15/2022 10/29/2022 11/12/2022 11/23/2022	10/19/2022 11/06/2022 11/18/2022 11/27/2022		
	MF055O1A	09/10/2022	09/30/2022					2	<u>0</u>
55	MF055O1M			09/10/2022	09/18/2022				
	MF055O1R					10/01/2022	10/14/2022		
	MF066O1A	09/10/2022	09/30/2022					<u>4</u> 3	0
66	MF066O1M			09/10/2022	09/18/2022				
	MF066O1R					10/01/2022	10/14/2022		
	MF067O1A	09/10/2022	09/30/2022					<u>3</u> 2	0
67	MF067O1M			09/10/2022	09/18/2022				
	MF067O1R					10/01/2022	10/14/2022		
76	MF076O1A	09/10/2022	09/30/2022					2	0

	1	I							
	MF076O1M			09/10/2022	09/18/2022				
	MF076O1R					10/01/2022	10/14/2022		
76, 77, 751	MF076S1A	09/10/2022	09/30/2022					2	0
Weminuche Wilderness Only	MF076S1M			09/10/2022	09/18/2022				
Offiny	MF076S1R					10/01/2022	10/14/2022		
	MF161O1A	09/10/2022	09/30/2022					<u>18</u> 14	0
161	MF161O1M			09/10/2022	09/18/2022				
	MF16101R					10/01/2022	10/14/2022		
171 except within 1/4 mile of Hwy	MF171O1A	09/10/2022	09/30/2022					<u>18</u> 14	3
14 in Jackson County from	MF171O1M			09/10/2022	09/18/2022				
Cameron Pass west to USFS Road 740 at Gould	MF17101R					10/01/2022	10/14/2022		
191 except	MF191O1A	09/10/2022	09/30/2022					2	0
within 1/4 mile of Hwy 14	MF191O1M			09/10/2022	09/18/2022				
14	MF19101R					10/01/2022	10/14/2022		
361	MF361O1A	09/10/2022	09/30/2022					1	0

	MF361O1M		09/10/2022	09/18/2022				
	MF36101R				10/01/2022	10/14/2022		
Total							<u>305</u> 232	<u>33</u> 26

B. Season-Choice Antlered and Either-Sex Moose Seasons, Dates, Units (as described in Chapter 0 of these regulations). Licenses are valid during Archery, Muzzleloader, and Rifle seasons until filled. License holders must comply with all applicable season restrictions, including but not limited to, applicable season dates and manner of take restrictions.

		Arc	hery	Muzzi	eloader	Rifle		Lice (unless	lered enses s noted) 2 <mark>2021</mark>)
Unit(s)	Hunt Code	Open Dates	Closed Dates	Open Dates	Closed Dates	Open Dates	Closed Dates	Resid ent	Nonres ident
1, 201	ME001O1X	09/10/2022	09/30/2022	09/10/2022	09/18/2022	10/01/2022	10/14/2022	Either- sex 1	Either- sex 0
4, 5, 14	MM004O1X	09/10/2022	09/30/2022	09/10/2022	09/18/2022	10/01/2022	10/14/2022	<u>14</u>	2
6 except within 1/4 mile of Hwy 14 in Jackson County from Cameron Pass west to USFS Road 740 at Gould	MM006O1X	09/10/2022	09/30/2022	09/10/2022	09/18/2022	10/01/2022	10/14/2022	16	3
7, 8, 191 except within 1/4 mile of Hwy 14	MM007O1X	09/10/2022	09/30/2022	09/10/2022	09/18/2022	10/01/2022	10/14/2022	<u>12</u> 4	<u>3</u> 4
12, 23, 24	MM012O1X	09/10/2022	09/30/2022	09/10/2022	09/18/2022	10/01/2022	10/14/2022	<u>9</u> 10	<u>1</u> 0
15, 27	MM015O1X	09/10/2022	09/30/2022	09/10/2022	09/18/2022	10/01/2022	10/14/2022	6	1
16	MM016O1X	09/10/2022	09/30/2022	09/10/2022	09/18/2022	10/01/2022	10/14/2022	14	0
17	MM017O1X	09/10/2022	09/30/2022	09/10/2022	09/18/2022	10/01/2022	10/14/2022	5	1
18, 181	MM018O1X	09/10/2022	09/30/2022	09/10/2022	09/18/2022	10/01/2022	10/14/2022	<u>12</u> 6	<u>2</u> 4

		Archery Muzzleloader			eloader	R	ifle	Antlered Licenses (unless noted) (2022 <mark>2021</mark>)	
Unit(s)	Hunt Code	Open Dates	Closed Dates	Open Dates	Closed Dates	Open Dates	Closed Dates	Resid ent	Nonres ident
18 - Those portions bounded on the north by the Continental Divide; on the east by the divide between Willow Creek and East Fork of Troublesome drainages and the divide between Corral Creek and Troublesome Creek drainages; on the south by Round Gulch; and on the west by the main fork of Troublesome Creek and Sheep Creek	MM018S1X	09/10/2022	09/30/2022	09/10/2022	09/18/2022	10/01/2022	10/14/2022	1	0
19 except within 1/4 mile of Hwy 14	MM019O1X	09/10/2022	09/30/2022	09/10/2022	09/18/2022	10/01/2022	10/14/2022	<u>8</u> 1	0
20, 29 except within 1/4 mile of the high waterline of Brainard Lake from the beginning of archery season until the US Forest Service gate closes on Brainard Lake Road.	MM020O1X	09/10/2022	09/30/2022	09/10/2022	09/18/2022	10/01/2022	10/14/2022	45	0
25, 26, 231	MM025O1X	09/10/2022	09/30/2022	09/10/2022	09/18/2022	10/01/2022	10/14/2022	1	0
28	MM028O1X	09/10/2022	09/30/2022	09/10/2022	09/18/2022	10/01/2022	10/14/2022	<u>1412</u>	<u>2</u> 4
36	MM036O1X	09/10/2022	09/30/2022	09/10/2022	09/18/2022	10/01/2022	10/14/2022	2	0
37, 371	MM037O1X	09/10/2022	09/30/2022	09/10/2022	09/18/2022	10/01/2022	10/14/2022	14	3

		Archery Muzzleloader Rifle				Lice (unless	lered enses s noted) 2 <mark>2021</mark>)		
Unit(s)	Hunt Code	Open Dates	Closed Dates	Open Dates	Closed Dates	Open Dates	Closed Dates	Resid ent	Nonres ident
38	MM038O1X	09/10/2022	09/30/2022	09/10/2022	09/18/2022	10/01/2022	10/14/2022	3	0
39, 46	MM039O1X	09/10/2022	09/30/2022	09/10/2022	09/18/2022	10/01/2022	10/14/2022	5	0
41, 42, 52, 411, 421, 521	MM041O1X	09/10/2022	09/30/2022	09/10/2022	09/18/2022	10/01/2022	10/14/2022	10	2
43	MM043O1X	09/10/2022	09/30/2022	09/10/2022	09/18/2022	10/01/2022	10/14/2022	<u>2</u> 4	0
44, 45	MM044O1X	09/10/2022	09/30/2022	09/10/2022	09/18/2022	10/01/2022	10/14/2022	<u>3</u> 2	0
47, 471, 444	MM047O1X	09/10/2022	09/30/2022	09/10/2022	09/18/2022	10/01/2022	10/14/2022	2	0
48, 481	MM048O1X	09/10/2022	09/30/2022	09/10/2022	09/18/2022	10/01/2022	10/14/2022	2	0
49, 500	MM049O1X	09/10/2022	09/30/2022	09/10/2022	09/18/2022	10/01/2022	10/14/2022	8	1
50, 501	MM050O1X	09/10/2022	09/30/2022	09/10/2022	09/18/2022	10/01/2022	10/14/2022	2	0
51, 59, 511, 581	MM051O1X	09/10/2022	09/30/2022	09/10/2022	09/18/2022	10/01/2022	10/14/2022	1	<u>0</u>
53, 54, 63	MM053O1X	09/10/2022	09/30/2022	09/10/2022	09/18/2022	10/01/2022	10/14/2022	3	0
55, 551	MM055O1X	09/10/2022	09/30/2022	09/10/2022	09/18/2022	10/01/2022	10/14/2022	5	0
56, 561	MM056O1X	09/10/2022	09/30/2022	09/10/2022	09/18/2022	10/01/2022	10/14/2022	2	0
65	ME065O1X	09/10/2022	09/30/2022	09/10/2022	09/18/2022	10/01/2022	10/14/2022	Either- sex 1	Either- sex 0
66	MM066O1X	09/10/2022	09/30/2022	09/10/2022	09/18/2022	10/01/2022	10/14/2022	4	0
67	MM067O1X	09/10/2022	09/30/2022	09/10/2022	09/18/2022	10/01/2022	10/14/2022	3	0

		Arc	hery	Muzzl	eloader	R	Lice (unless	lered enses s noted) 2 2021)	
Unit(s)	Hunt Code	Open Dates	Closed Dates	Open Dates	Closed Dates	Open Dates	Closed Dates	Resid ent	Nonres ident
68, 79, 681	MM068O1X	09/10/2022	09/30/2022	09/10/2022	09/18/2022	10/01/2022	10/14/2022	2	0
74, 75	MM074O1X	09/10/2022	09/30/2022	09/10/2022	09/18/2022	10/01/2022	10/14/2022	1	0
76	MM076O1X	09/10/2022	09/30/2022	09/10/2022	09/18/2022	10/01/2022	10/14/2022	4	1
76, 77, 751 Weminuche Wilderness Only	MM076S1X	09/10/2022	09/30/2022	09/10/2022	09/18/2022	10/01/2022	10/14/2022	4	1
161	MM161O1X	09/10/2022	09/30/2022	09/10/2022	09/18/2022	10/01/2022	10/14/2022	15	0
171 except within 1/4 mile of Hwy 14 in Jackson County from Cameron Pass west to USFS Road 740 at Gould	MM171O1X	09/10/2022	09/30/2022	09/10/2022	09/18/2022	10/01/2022	10/14/2022	7	1
361	MM361O1X	09/10/2022	09/30/2022	09/10/2022	09/18/2022	10/01/2022	10/14/2022	1	0
Total								223 19 4	<u>2419</u>

E. Special Restrictions

- All moose licensees shall complete and return a harvest questionnaire provided by the Division within 30 days after the close of their hunting season. Any moose licensee who does not complete and return the mandatory questionnaire as required shall not be considered for any future moose license.
- 2. All moose harvested through hunting shall be submitted for inspection to an employee of the Division on or before the 5th working day after the taking thereof. Any licensee who takes an antlered moose shall personally present the head, with antlers attached, to any Division office. Any licensee who takes an antlerless moose shall personally present a front incisor tooth or the entire head to any Division office. Moose heads must be unfrozen when presented for inspection. If not unfrozen, the Division may retain heads as necessary for thawing sufficient to extract the incisor teeth. A mandatory check report shall be completed at the time of inspection.
- 3. At the time of the mandatory check, the Division shall be authorized to extract and retain the incisor teeth.

Special Seasons

ARTICLE XII - SPECIAL HUNTING SEASONS/LICENSES FOR BIG GAME

#271 - BIG GAME ANIMALS CAUSING DAMAGE AND BIG GAME POPULATIONS OVER OBJECTIVE

- A. Special Population Management Seasons for Big Game Ungulates
 - The Director shall have the authority to establish special management seasons for antlerless or female big game ungulates in specific game management units or portions thereof which significantly exceed the population objective, when the anticipated harvest from the current year's archery, muzzle-loading and regular rifle seasons did not occur. Provided further that the Director shall have the authority to establish these hunts between November 16 and February 28, to specify a time period for each of these hunts but not to exceed ten days each, and shall authorize hunters to use designated unfilled big game licenses for these hunts and units.
 - 2. The Director shall have the authority to allocate antlerless deer and/or elk licenses on existing Ranching for Wildlife properties located in game management units where deer or elk populations significantly exceed the population objective. These licenses shall be in addition to the number of licenses allocated to each ranch pursuant to the Cooperative Agreement established in #210(A)(2). The additional allocation and use of the antlerless licenses provided for in this section shall be in the same proportion, by species (not sex), as established in the ranch's respective Cooperative Agreement and subject to the following provisions:
 - a. No ranch shall be required to accept any additional antlerless licenses.
 - b. The public allocation of such additional antlerless licenses shall only be offered to hunters who have successfully drawn antlered, either-sex or antlerless licenses for the same species on the ranch. Public hunters who choose to purchase one additional antlerless license from the Division shall be required to use the

additional license during the season established for the license for which they drew. No more than one additional antlerless license will be available to any public hunter.

- B. Special Game Damage Seasons for Big Game Ungulates
 - The Director shall have the authority to establish special hunting seasons for big game ungulates, between August 15 and February 28, when necessary to control damage to property. Seasons shall be for the taking of antlerless or female animals unless the Director has determined that the taking of antlered animals is necessary in order to alleviate the damage.
 - a. Game damage hunts are limited to a maximum of 50 licenses per species per Game Management Unit or 30 percent of the antlerless, either-sex, or doe licenses issued for the DAU (whichever is greater), unless a distribution management plan establishing a different percentage has been approved by the Parks and Wildlife Commission or additional permits are approved by the Director or his designee.
 - b. On private lands and Russell Lakes, Rio Grande and Higel State Wildlife Areas, the Area Wildlife Manager (AWM) is authorized to conduct these seasons based upon the following criteria:
 - The AWM finds that such a season would be consistent with the distribution management plan approved by the Parks and Wildlife Commission.
 - 2. When there is no approved distribution management plan, the AWM finds that a season will reduce or eliminate damage for which the Division is liable, and that holding a season would be desirable considering
 - a. The species and number of animals involved.
 - b. The number of animals that would have to be removed to reduce or eliminate damage.
 - c. The location of the damage problem.
 - d. The type and extent of damage.
 - e. The time of year and its relationship to the life history of the animals.
 - f. The length of time such damage will continue without big game removal.
 - g. Management closures, hunting seasons and other public use.
 - h. The effect on population objectives for the GMU and DAU.
 - i. Whether landowner operations (e.g., harvesting) or critical wildlife biological activities (e.g., fawning) would be interrupted.

- j. Safety risks.
- k. Any other pertinent factors.
- The Area Wildlife Manager shall provide the landowner with special application forms for distribution to individuals of their choice.
 Participants shall submit the completed application form with payment to the Division office indicated on the application.
- 4. In the event the landowner cannot secure enough people to effect an adequate harvest the Division can assist in locating individuals.

c. The Division shall

- 1. Verify that damage or conflicts are occurring or can reasonably be anticipated to occur.
- 2. Designate what area shall be open to hunting.
- 3. Determine the manner of hunting that will be permitted.
- 4. Determine the number of hunters allowed to hunt in each designated area
- d. Hunting will be done under the direction of a District Wildlife Manager, following approval by the owner of land where such damage is occurring.
- e. Hunters shall hunt in designated areas and on the dates indicated on the license.
 - A map or a written description of the designated area open to hunting (which would include, but would not be limited to landowner(s) name, game management unit, township, range and section(s) and/or identification of landmarks such as roads, rivers, or fence lines which coincide with boundaries), will be provided to each licensed hunter by the Division.
- f. Any person who purchases a license for a game damage season shall be required to complete a Division harvest survey form and return it to the Area office that is nearest the location of the hunt no later than 5 days after the season ends.
- C. Special Game Damage Licenses for Bear and Mountain Lion
 - 1. The Director shall have the authority to establish special hunting licenses for mountain lion and bear, which allow for take in excess of the otherwise applicable limited license numbers or quotas, when necessary to control damage to private property.
 - a. AWMs are authorized to issue these bear and mountain lion licenses to address specific animals determined after an investigation to be causing damage to private property.
 - 1. Bear or mountain lion licenses above the established limited license numbers or quota for the area may be issued only where necessary to

- take specific animals determined after an investigation to be causing damage to private property.
- 2. Bear hunting authorized under this provision will be conducted between September 2 and the end of the fourth regular rifle season annually.
- 3. Mountain lion hunting authorized under this provision will be conducted during established lion seasons.
- 4. Licenses will be issued only if licenses are not otherwise available for purchase under standard license distribution methods or where mountain lion quotas have been reached in the area.
- License will be restricted by manner of take, period of time within the dates specified above, and location within the GMU(s) or DAU(s) in question as necessary to ensure the offending animal is appropriately targeted.
- 6. Hunting will be conducted under the direction of a District Wildlife Manager.
- b. Any person who purchases a license shall be required to complete a Division harvest survey form and return it to the Area office that is nearest the location of the hunt no later than 5 days after the end of the hunting period authorized by the license.
- c. Bear and mountain lion taken pursuant to a license issued under this provision shall not be counted against the annual bag and possession limit for the species in question.
- D. Special Hunting Season In Game Management Unit 20 For Cow Elk Normally Not Available For Harvest During Regular Or Late Big Game Seasons:
 - 1. Season dates, license types, permit numbers will be established by the Director or his designee.
 - The Division will designate the area open to hunting, manner of take, and season dates which are necessary to achieve its population management objective for this population of elk. Hunting shall occur only during the designated time periods indicated on the hunter's license and only in those areas specifically designated on the map provided by the Division. Special Unit 20 cow elk hunts shall be established based on the following criteria: (a) the hunt does not fall within the criteria established for game damage hunts; (b) snow ground cover and/or other conditions favor are expected to favor successful hunting; (c) elk must be available to hunters in portions of Unit 20 which are open to hunter access; and (d) no special season will be created under this regulation which would extend beyond February 15th.
 - 3. Eligible hunters will be selected in the following priority: a) from the list of hunters who applied for a Unit 20 limited elk license and were unsuccessful; and b) from a new list of hunters established by the Division Northeast Regional office pursuant to notice in local newspapers. Such list will be established on a first-come, first-served basis.

- 4. Individuals who participate in this special hunt may also participate in any other season for elk if otherwise eligible to do so.
- E. Special Hunting Licenses and Seasons For Deer and Elk in Urbanized Areas:
 - 1. The Division Director (or designee) shall have the authority to establish special deer and elk hunting seasons between August 15 and February 28 annually to achieve population management objectives as specified in Division approved county or municiple management plans. Seasons shall be for the taking of antlerless animals unless the Director determins that the taking of antlered animals is necessary per the issues and goals brought forth in the Division approved management plan.
 - 2. Counties or municipalities must submit a proposed management plan to the Division, which includes the following:
 - a. Explaination of the need and scope of the issues (i.e. habitat degredation, human conflicts, human health and safety issues, etc);
 - b. Estimated population of deer or elk creating the issue and a target population number being sought post removal;
 - c. Season dates;
 - d. Manner of take;
 - e. Numbers of licenses and projected harvest;
 - f. Geographic location and description of hunting area(s); and
 - g. Method for selecting eligible hunters.
 - 3. Management plans will be evaluated on the merits of furthering goals for suburban deer or elk management and in relation to the appropriate Division Big Game Herd (DAU) Management Plan. The Director (or designee) shall provide the county or municipality with special application forms for distribution to individuals as specified within the submitted and approved management plan. Participants shall submit the completed application to the Division to obtain the appropriate hunting license.
 - 4. The participating county or municipality will assume full responsibility for the plans and elements therein. The Division will be available to provide technical assistance to the county or municipality in preparing the management plan.
 - 5. The county or municipality may not charge hunters a fee beyond what is required to cover their administrative costs to run the program.
 - 6. All participating counties, municipalities and individuals are required to follow all applicable state statutues and regulations. No county or municipality will allow, encourage, or otherwise promote violations thereof.
 - 7. The Division can unilaterally, without prior notification, terminate or void any applications given to a county or municipality prior to their redemtion for a license for issues related to human health, safety, or any wildlife related violations associated with the management plan implementation, or documented deviation from the management plan as it was submitted to the Division. Management plans may be amended with Division approval.
 - 8. Individuals who participate in these special hunts may also participate in any other season for deer or elk if otherwise eligible to do so.
 - 9. Any county or municipality receiving licenses for a special hunting season for deer and elk in urbanized areas shall be required to complete a Division harvest survey form and return it to

the Area office that is nearest to the location of the hunt no later than 5 days after the season ends.

#272 BIG GAME DISEASE/ANIMAL HEALTH SEASONS

- 1. Special Hunting Seasons for Disease Management in Big Game
 - a. The Director shall have the authority to establish special hunting seasons for big game, when hunting harvest has not been adequate to reduce the incidence of disease, to reduce emigration of infected animals, or to otherwise control expansion of the disease.
 - 1. No more than 200 licenses per species shall be issued annually per Game Management Unit (GMU) unless authorized by the Director
 - Seasons shall be for the taking of antlerless or female animals unless the Director has authorized the issuance of male (antlered) licenses. No more than 10% of the licenses shall be issued for male (antlered) animals unless authorized by the Director.
 - Licenses will be valid only in the unit(s) specified on the license.
 Licenses may be restricted to specific properties or areas as determined by the Area Wildlife Manager.
 - 4. License fees may be reduced when authorized by the Director, when necessary to ensure sufficient hunter participation, provided that no license is to be sold for less than \$5.00. License fees shall be set to ensure recovery of the cost of the retail and system agent commissions.
 - 5. Multiple carcass tags may be issued with each license, as authorized by the Director. Provided further that the payment of separate license fees shall be required if licenses for more than one species are to be sold.
 - 6. Any licensee who takes deer or elk during any such season for the purpose of Chronic Wasting Disease (CWD) management shall submit the head from all animals taken when required to do so as a condition of the license, to the testing site specified at the time the license is issued, within 5 days after harvest. Hunters must complete the special survey tag available at any head collection site and attach it to the animal's head. Antlers and capes from harvested deer may be removed by hunters before submitting heads for sampling.

ARTICLE XIII - VACANT

ARTICLE XIV - VACANT

Basis and Purpose:

These regulations amend Chapter W-2 - Big Game - of the Parks and Wildlife Commission regulations and are necessary to properly manage big game populations in Colorado. They establish limited license numbers for deer, elk, pronghorn, moose, and black bear during seasons, which were adopted in January 2022; and include licenses for archery, muzzleloading, early, regular, plains, late rifle and private land only seasons with respect to each species. Limited license numbers are set for specific game management units or groups of units. Limited license numbers are established to maintain big game herds at or near long-term population objectives, and, in the case of antlered deer, antlered elk, buck pronghorn and moose they are also set to achieve sex ratio objectives. The herd objectives are intended to maintain healthy populations, provide a diversity of hunting opportunities for residents and nonresidents, allow and maintain public recreational opportunity, minimize or control local game damage situations on private land and provide opportunity for landowners to cooperatively manage wildlife with the Division through the Ranching for Wildlife program. These resulting limited license numbers take into account harvest estimates and hunter success rates, wildlife counts and surveys, as well as impacts of winter weather and predation on big game populations.

As is the case each year, this effort represents the culmination of numerous hours of work by various Division employees involved in the accumulation and analysis of data and a great deal of time spent with interested publics explaining both the recommendations and the rationale behind them. Further information regarding specific highlights of these annual changes are provided below.

Deer

Approximately 218,000 hunters applied for Colorado deer licenses in 2022. The majority of deer hunting in Colorado is managed by limited licenses; the only exceptions are over-the-counter (OTC) white-tailed deer licenses available in the Southeast Region.

CPW staff are recommending a similar statewide total deer license number as last year; all changes result in a decrease of 500 deer licenses (-<1%) to 102,000 limited licenses.

Plains deer quota recommendations are similar to last year with a total quota recommendation of 20,500 (-94, -<1%) for 2022.

For all rifle seasons statewide, we are recommending a total decrease of 520 (-1%) buck licenses and no change in either-sex licenses. Buck license recommendations were reduced in herds that are now within or below Herd Management Plan (HMP) sex ratio objective ranges (examples include D-9 Middle Park, D-24 Groundhog, D-40 Cimarron, and D-52 Hermosa).

Buck license recommendations were increased in herds that are within or above HMP sex ratio objectives (examples include D-3 North Park, D-29 Mesa Verde, and D-34 Wet Mountains, and D-51 South Grand Mesa). Twenty-four of 54 (44%) of the state's deer herds have sex ratios above their HMP sex ratio objective ranges.

In Data Analysis Units (DAUs) where CWD prevalence is greater than 5%, management actions have been implemented to reduce prevalence, including buck license increases to manage sex ratios to the lower end of HMP sex ratio objectives for several herds (examples include D-3 North Park (9% prevalence), D-41 Logan Mountain (6% prevalence) and D-51 South Grand Mesa (7% prevalence)).

HMP sex ratio objectives, observed sex ratios, and CWD prevalence estimates for each herd are included in the Deer Table. which is page 6 of the Summary Tables.

The statewide total rifle antlerless license recommendation is 19,320, up from 19,150 (+170, +1%). Antlerless license increases are recommended in herds that are performing well and are within or above population objective ranges, and to address or prevent game damage. Alternatively, these recommendations keep regular season doe licenses at the minimum of 10 licenses per hunt code for all deer DAUs west of I-25 that are below population objective. In these below-objective herds, the majority of doe licenses are private-land-only licenses to address game damage. Private-land-only licenses and licenses with special restriction to address deer conflicts near towns make up over 80% of the doe licenses in below-objective herds.

Antlerless license reductions are recommended in herds that are within or below HMP population objective ranges (examples included D-7 White River, D-34 Wet Mountains, and D-55 Arickaree).

Antlerless license increases are recommended in herds that are within or above HMP population objective ranges (examples included D-21 West Elk, D-22 Taylor River, D-25 Powderhorn, D-29 Mesa Verde, and D-30 San Juan).

The statewide post-hunt 2021 deer population estimate is 416,000, down from 428,000 last year. The sum of statewide population objective ranges is 438,000-520,000 for all 54 deer herds combined. In 2021, 26 of 54 (48%) deer DAUs are within their population objective ranges. The statewide deer population has averaged 420,000 over the last 11 years. The decade prior to that was marked by significant declines in the some of the large westernmost herds in the state. Diverse habitat types and environmental conditions around the state create considerable geographic variability in population performance.

CPW annually monitors well over 1,000 radio-collared mule deer in five Intensive Mule Deer Monitoring Areas to estimate survival. CPW also conducts post-hunt herd inventories, primarily with helicopters, to estimate the sex ratios of males/100 females and the age ratios of young/100 females. In addition to survival rates, these ratios are needed to estimate population size using population models. The Summary Tables include the number of animals classified and sex ratios by DAU, Region, and statewide.

The average of sex ratio objectives for deer herds statewide is approximately 30 bucks/100 does, the averages of HMP sex ratio objective range minimums and maximums is 27 and 31 bucks/100 does respectively. During the post-hunt herd inventories in 2021, CPW staff classified 78,000 deer and observed an average sex ratio of 29 bucks/100 does. The statewide average observed age ratio from helicopter inventory was 59 fawns/100 does, the same as observed in 2020.

Many deer herds are performing well and others are stable but at much lower population sizes than desired. Colorado remains a premier destination for deer hunters.

Elk

In 2022, approximately 238,000 hunters applied for Colorado limited elk licenses. All rifle antlerless, muzzleloader, first, fourth, and late season elk licenses are limited. Archery licenses and second and third rifle bull seasons in many Game Management Units (GMUs) are also limited.

CPW is recommending 123,100 limited elk licenses, down 800 (-<1%) licenses from last year.

Archery hunting in elk DAU E-32 Lower Rio Grande was limited starting in 2022. Converting what were previously over-the-counter unlimited licenses to limited licenses results in an increase of 2,000 limited archery licenses, which masks the magnitude of the actual reduction in total limited licenses.

Continuing with an 18-year trend, antlerless elk license recommendations are reduced from last year by 1,300 (-2%) to 64,500. The statewide total for antlerless elk licenses is now less than half of what it was at its peak in 2004 of 132,500, see Page 4, Quota Breakdown History. Antlerless elk license reductions are the result of a combination of herds achieving HMP population objectives through antlerless harvest, low calf/cow ratios reducing population productivity, and increases in HMP population objective ranges.

The 2021 post-hunt estimate of 309,000 is up from the 294,000 in 2020. The statewide elk population is increasing, elk populations are responding to reductions in antlerless harvest. The sum of Colorado's post-hunt HMP population objective ranges for elk statewide is 252,000-306,000 for all 42 elk herds combined. The sum of statewide objective ranges is partially based on historic HMPs. Plans written before 2001 were written with outdated population models that underestimated elk numbers; as we update plans, we expect population objectives to change. Because season and license setting is designed to use antlerless harvest to bring elk populations to herd objectives, further reductions in antlerless licenses are anticipated in the future as more elk populations reach objectives or population objectives increase.

As we've intentionally reduced elk populations to achieve population objectives, hunters and outfitters increasingly have expressed concern that elk populations are becoming too low in some herds, despite the fact that 20 of 42 (48%) elk herds are above their current population objective ranges. Nonetheless, public perception of the desired number of elk in Colorado varies. CPW gives serious consideration to changing population objectives in herds as HMPs are updated and tries to balance public interests of landowners, local communities, public land management agencies, and hunters. Long-term experience with balancing these interests has informed CPW on the upper and lower social thresholds for elk population size in many herds, which benefits us greatly in herd management planning efforts.

The average of post-hunt sex ratio objectives in totally limited elk DAUs and expected sex ratios in over-the-counter DAUs for elk herds statewide is approximately 24 bulls/100 cows. In 2021, during the post-hunt herd inventories, CPW staff used primarily helicopter surveys to classify 108,000 elk and observed a statewide average sex ratio of 21 bulls/100 cows, compared to 20 bulls/100 cows in 2020.

During these surveys over the past decade, CPW has documented declining calf/cow ratios in the southern half of the state. Northern Colorado historically has had higher calf ratios by about 10 calves/100 cows. In 2021, we observed 40 calves/100 cows during post-hunt herd inventories compared to 39 calves/100 cows in 2020. Elk research and continued management changes are necessary since calf production remains low in many herds. Low calf ratios reduce the number of elk licenses CPW can issue.

The 2022 reductions in antlerless licenses are consistent with licensing trends of the last 18 years because many herds are near the desired population size and some have lower calf ratios. Having a combination of units that are limited in all seasons and units with both limited and over-the-counter hunting seasons allows us to offer a wide range of hunting opportunities on the nation's largest elk population.

Pronghorn

In 2022, approximately 93,000 hunters applied for Colorado limited pronghorn licenses. The majority of pronghorn licenses are limited, with the notable exception of over-the-counter archery licenses available in 70% of GMUs.

CPW is recommending 22,200 limited pronghorn licenses, down 1,400 (-6%) licenses from last year.

Recommended license reductions are in the Southeast and Northeast Regions (examples include PH-1 Escarpment, PH-5 Haswell, PH-7 Thatcher, PH-12 Cheyenne, and PH-13 Tobe).

Pronghorn license reductions are the result of both new HMP's with increases in population objective ranges and lower fawn/doe ratios due to drought reducing population productivity. Many of these herds are within, but at the bottom of new HMP population objective ranges. We consistently observe lower pronghorn fawn production and survival in drought years such as 2021.

The estimated statewide post-hunt pronghorn population is 78,000, up from 77,000 in 2020. The sum of statewide population objective ranges for hunted pronghorn herds is 69,000-81,000 combined. Seven of 29 (24%) pronghorn DAUs are within HMP population objective ranges.

Pronghorn license reductions account for lower fawn production resulting from poor forage conditions and drought. Herds should respond quickly when we receive better moisture in the future. Colorado offers some excellent hunting for one of North America's most iconic animals.

Moose

Demand far exceeds allocation; 54,000 individuals applied for moose in 2022.

For 2022, we are continuing the trend of increasing license recommendations with a total of 592 limited moose licenses, an increase of 60 (+11%) from last year.

These recommendations include 251 (+17, +7%) bull and either-sex licenses and 341 (+43, +14%) antierless licenses.

Antlerless moose license recommendations are designed to manage moose populations toward HMP population objectives and keep moose populations within the capability of their habitat. Almost half of the antlerless license increases are in M-1 North Park. Additionally, antlerless licenses have considerably lower success rates than antlered licenses.

The estimated statewide 2021 post-hunt moose population is 3,500, up from 3,200 in 2020.

We now have moose hunting in 74 GMUs, up from 39 GMUs in 2013. We are fortunate our moose populations continue to do well because many other states are experiencing declines in moose. The growing number and distribution of moose in Colorado have resulted in greater hunting and viewing opportunities.

Black Bear

In 2022, CPW is recommending 20,700 limited licenses for all seasons and methods of take for black bear. This is the same as last year's quota and therefore represents no change. In 2022, statewide harvest is projected to be about 1,500 bears with a statewide total mortality of approximately 2,000 bears. As in 2021, the availability of add-on OTC bear licenses in half of Colorado's 17 DAUs is expected to continue to help reach harvest objectives in those specific units.

Bear season structure changes implemented as part of the Big Game Season Structure (BGSS) in 2020 were designed to remove unnecessary barriers to bear hunting whenever possible to achieve DAU harvest objectives, while still managing bear hunter crowding during the early seasons or in quality deer and elk units.

Current management objectives are to reduce bear populations in 9 DAUs and stabilize populations at present levels in the remaining 8 DAUs. These DAU objectives are what guided managers' selection between one of the two bear licensing strategies that are available to structure hunting opportunity under the 2020-2024 BGSS. Over-the-counter licenses will be available during archery, muzzleloader and concurrent rifle seasons in 9 DAUs (plus B-99 Eastern Plains), as well as all statewide PLO hunts.

Continuation of the non-resident bear license fee reduction implemented in 2019, coupled with the availability of OTC bear licenses in many DAUs, contributed to an increase of 3,000 more licenses sold in 2021 over 2020. This increase in hunters in DAUs selected for the unlimited add-on license strategy successfully generated additional harvest towards management goals.

Conclusion

The 2022 big game license recommendations are biologically sound, based on management plans, and provide for an economically significant and diverse amount of big game hunting throughout Colorado. These recommendations and the associated OTC licenses provide the opportunity for more than 300,000 hunters to enjoy the incredible big game resources of the State. They also represent thousands of hours of employees' collective efforts to conduct herd inventories, obtain harvest estimates, incorporate this information into predictive models, and finally to set limited license recommendations. I am pleased to present these recommendations as a testament to the incredible wildlife resources CPW manages for the enjoyment of the people of Colorado and its visitors.

The statements of basis and purpose for these regulations can be obtained from the Colorado Division of Parks and Wildlife, Office of the Regulations Manager by emailing dnr_cpw_planning@state.co.us or by visiting the Division of Parks and Wildlife headquarters at 6060 Broadway, Denver, CO, 80216.

The primary statutory authority for these regulations can be found in § 24-4-103, C.R.S., and the state Wildlife Act, §§ 33-1-101 to 33-6-209, C.R.S., specifically including, but not limited to: §§ 33-1-106, C.R.S.

EFFECTIVE DATE – THE REGULATIONS HEREIN SHALL BECOME EFFECTIVE JULY 1, 2022 AND SHALL REMAIN IN FULL FORCE AND EFFECT UNTIL REPEALED, AMENDED OR SUPERSEDED.

APPROVED AND ADOPTED BY THE PARKS AND WILDLIFE COMMISSION OF THE STATE OF COLORADO THIS 4TH DAY OF MAY, 2022.

APPROVED: Carrie Besnette Hauser Chair

ATTEST: Luke B. Schafer Secretary